

## **Horry County Council**

Johnny Gardner Chairman

Harold Worley District 1

Bill Howard District 2

Dennis DiSabato District 3

Gary Loftus District 4

Tyler Servant District 5

Cam Crawford District 6

Orton Bellamy District 7

Johnny Vaught District 8

W. Paul Prince District 9 Vice Chairman

Danny Hardee District 10

Al Allen District 11

Patricia S. Hartley Clerk to Council

(843) 915-5120 (843) 915-6120 Fax The October 20<sup>th</sup> Council Meeting will take place in-person in Council Chambers. Social separation protocols will be enforced and seating will be very limited. Overflow space will be available to accommodate public viewing. Attendees are encouraged to wear a face-covering when entering the building and in Council Chambers. The meeting will be broadcast on the Horry County Government website as well as Spectrum/Time Warner channel 1301 or Horry Telephone Cooperative channel 14.

### IMPORTANT NOTICE CONCERNING PUBLIC COMMENT

Public Comment will be taken ONLY on items scheduled for a public hearing. See list below.

Members of the public will have an opportunity to provide public comment via telephone on the items having public hearing. <u>You must sign up in advance to speak on public</u> <u>hearing by 3:00 p.m. on Tuesday, October 20, 2020</u>.</u> You will receive a call during the meeting and patched into the meeting when the item on which you wish to speak comes up on the agenda. You can sign up by calling Pat Hartley in the Council Office at (843) 915-5120, or by emailing <u>hartleyp@horrycounty.org</u>. You can also provide written comments to be provided to each Council member at the same email, <u>hartleyp@horrycounty.org</u>. The Public Input segment that is held at the beginning of each meeting remains suspended until further notice.

Public Hearings that are scheduled for October 20<sup>th</sup> include:

<u>**Ordinance 93-2020**</u> amending Ordinance 93-16 for the express purpose of deleting Subsection (D)(1) of Section 1, retroactive to January 1, 2017.

<u>Ordinance 94-2020</u> approving & authorizing the county administrator to undertake such actions as may be necessary to list and sell the Rankin house for the benefit of Conway Memorial Library.

<u>Ordinance 95-2020</u> to amend the Horry County Code "Chapter 2 Administration; Article V. Finance and Fiscal Procedures" to increase the revenue stabilization reserve to 5% for certain funds and provide reserve requirements for the waste management recycling fund.

- A. Call to Order
- B. Invocation
- **C.** Pledge of Allegiance
- D. Public Input (Suspended until further notice)
- E. Approval of Agenda Contents
- **F.** Approval of Minutes: Regular Meeting, October 6, 2020

### G. CONSENT AGENDA

- 1. Third Reading <u>Ordinance 86-2020</u> to add certain properties to the Horry County Historic Property Register as individual historic properties. (Favorable, I&R Comm)
- 2. Third Reading on the following Ordinances to approve the request to amend the official zoning maps:
  - Ord 88-2020 Wil Witt, agent for Grand Strand Christian Church (Mr. Vaught)
  - Ord 89-2020 Jones & Jones Properties LLC (Mr. Crawford)
  - Ord 90-2020 G3 Engineering, agent for DG Golf Limited Partnership (Mr. Vaught)
- 3. First Reading on the following Ordinances to approve the request to amend the official zoning maps:
  - Ord 76-2020 Kevin Hackett (Mr. Loftus)
  - **Ord 97-2020** Venture Engineering, agent for ASETZ (Mr. Worley)
  - Ord 98-2020 DDC Engineers, agent for Rebecca Collins (Mr. Crawford)
  - Ord 99-2020 Blanton Business Park PDD (Mr. Prince)
  - Ord 100-2020 G3 Engineering, agent for Charles Permenter & Drada Hydeck (Mr. Prince)
  - Ord 101-2020 Venture Engineering, agent for Princefield LLC (Mr. Prince)
  - Ord 102-2020 Todd Huffstetler etal (Mr. Hardee)
  - Ord 103-2020 Timothy Davis (Mr. Allen)
- 4. First Reading <u>Ordinance 105-2020</u> to amend the County Code regarding flood damage prevention and control and stormwater management as it relates to mining.
- 5. First Reading Ordinance 106-2020 to amend the Comprehensive Plan, Imagine 2040, in regards to mining operations.
- 6. Resolutions declaring a service weapon as surplus property and making it available to a retiring police officer: (Favorable, Public Safety Comm)

R-129-2020 Deputy First Class Lonnie Gorenflo

<u>R-130-2020</u> Deputy First Class Wade Perry

### H. PRESENTATIONS / RESOLUTIONS:

### I. READING OF ORDINANCES

- Second Reading and Public Hearing <u>Ordinance 93-2020</u> amending Ordinance 93-16 for the express purpose of deleting Subsection (D)(1) of Section 1, retroactive to January 1, 2017. (Favorable, Administration Comm)
- Second Reading and Public Hearing <u>Ordinance 94-2020</u> approving & authorizing the county administrator to undertake such actions as may be necessary to list and sell the Rankin house for the benefit of Conway Memorial Library. (Favorable, Administration Comm)
- Second Reading and Public Hearing <u>Ordinance 95-2020</u> to amend the Horry County Code "Chapter 2 Administration; Article V. Finance and Fiscal Procedures" to increase the revenue stabilization reserve to 5% for certain funds and provide reserve requirements for the waste management recycling fund. (Favorable, Administration Comm)
- First Reading <u>Ordinance 107-2020</u> prohibiting the discharge of firearms within and in close proximity to the more densely populated and sensitive areas of unincorporated Horry County and otherwise regulating the discharge of firearms and mechanical devices. (Forwarded without recommendation, Public Safety Comm)

Johnny Gardner, Chairman Mr. Vaught Mr. DiSabato 11. <u>Emergency Ordinance 108-2020</u>: An Emergency Ordinance declaring that a localized State of Emergency continues to exist within Horry County, authorizing the appropriate action to be taken in connection therewith, and continuing the requirement that appropriate face coverings be worn under certain circumstances. (Mr. Carotti)

### J. MEMORIAL DEDICATIONS:

### K. <u>UPCOMING MEETINGS</u> – <u>Dates/times subject to change</u>:

Council Meetings	I&R Committee	Public Safety
		<u>Committee</u>
Nov 17 & Dec 8, 6pm	Oct 27, 9am	Nov 10, 9am

<u>Administration</u> <u>Committee</u> Oct 27, 2pm <u>Transportation/</u> <u>Econ Dev Committee</u> Nov 10, 2pm

### L. EXECUTIVE SESSION: (if necessary)

### **ADJOURN**

#### MINUTES HORRY COUNTY COUNCIL REGULAR MEETING County Council Chambers October 6, 2020 6:00 p.m.

**MEMBERS PRESENT:** Johnny Gardner, Chairman; Bill Howard; Gary Loftus; Tyler Servant; Johnny Vaught; Harold Worley; Orton Bellamy; Al Allen; Dennis DiSabato; Danny Hardee; Paul Prince; and Cam Crawford.

#### MEMBERS ABSENT:

**OTHERS PRESENT:** Pat Hartley; Steve Gosnell; Randy Webster; Arrigo Carotti; Barry Spivey; David Gilreath; David Schwerd; and Kelly Moore.

In accordance with the FOIA, notices of the meeting were provided to the press stating the time, date, and place of the meeting.

CALL TO ORDER: Chairman Gardner called the meeting to order at approximately 6:00 p.m.

INVOCATION: Mr. Bellamy gave the invocation.

PLEDGE: Mr. Loftus led in the pledge.

PUBLIC INPUT: None.

APPROVAL OF AGENDA CONTENTS: Mr. Vaught moved to approve agenda contents, seconded by Mr. Hardee. The motion was unanimously approved.

APPROVAL OF MINUTES: Regular Meeting, September 15, 2020: Mr. Bellamy moved to approve, seconded by Mr. Howard. The motion was unanimously approved.

APPROVAL OF CONSENT AGENDA: Mr. Vaught moved to approve, seconded by Mr. Prince. The motion was unanimously passed. The consent agenda consisted of the following:

Third Reading – <u>Ordinance 70-2020</u> to approve the request of Rowe Professional Services Co., agent for Burroughs Brothers Properties, to amend the official zoning maps.

First Reading – <u>Ordinance 93-2020</u> amending Ordinance 93-16 for the express purpose of deleting Subsection (D)(1) of Section 1, retroactive to January 1, 2017.

First Reading – <u>Ordinance 94-2020</u> approving & authorizing the county administrator to undertake such actions as may be necessary to list and sell the Rankin house for the benefit of Conway Memorial Library.

First Reading – <u>Ordinance 95-2020</u> to amend the Horry County Code "Chapter 2 Administration; Article V. Finance and Fiscal Procedures" to increase the revenue stabilization reserve to 5% for certain funds and provide reserve requirements for the waste management recycling fund.

**<u>Resolution R-125-2020</u>** to adopt the Horry County Home Consortium Consolidated Annual Performance & Evaluation Report for FY 2019-2020.

Resolution R-127-2020 declaring October as Community Planning Month.

Resolutions accepting dedication of the roads and drainage into the county road system at the following locations:

R-111-2020 Birchtree Drive R-112-2020 Clear Pond Tract G, Ph 2B R-113-2020 Devonshire at Windsor Plantation Ph 5 R-114-2020 Forestbrook Estates Ph 3A R-115-2020 Heather Glen Ph 2 <u>R-116-2020</u> Heron Lake <u>R-117-2020</u> Palm Lakes Plantation Ph 7C <u>R-118-2020</u> Sunset Landing Ph 1 <u>R-119-2020</u> Windsor Farms Ph 1A

Resolutions approving the allocation of Community Benefit Funds: <u>CBF-31-2020</u> \$5,000 to Loris Volunteer Fire Department for equipment/supplies for new rescue truck.

<u>CBF-32-2020</u> \$3,200 to Loris Historical Society Archives, Libraries & Museum for funding for variety of educational opportunities, preservation of Loris and community activities.

District Board Appointments: Mary Helen Rebolini to the Stormwater Advisory Committee.

#### PRESENTATIONS / RESOLUTIONS:

<u>Resolution R-110-2020</u> approving the naming of the beach parking lot in Garden City at the intersection of Azalea Drive & South Waccamaw Drive as the *Corporal Michael "Mike" Ambrosino Beach Parking Lot.* Mr. Servant moved to approve, seconded by Mr. Crawford.

Mr. Servant asked Ms. Ambrosino, her family, Chief Hill, Captain Freer, and Lieutenant Wyatt to join him at the podium. He gave Ms. Amborsino and her family his heartfelt condolences and told her that her husband's service and dedication to Horry County would not be forgotten. He could not think of a more deserving individual than her husband of this honor that they would bestow upon him. He then read the resolution and presented it to Ms. Ambrosino.

Chief Hill thanked Council for approving the resolution. It was important for them to recognize the first responders, public safety, law enforcement, and what they do each and every day. They would continue to support Ms. Ambrosino and her family for as long as they possibly could.

Ms. Ambrosino thanked everyone and said that she appreciated everything that everybody had done for her husband and her family.

**Resolution R-121-2020** recognizing a multi-agency floodwater vehicle rescue that occurred on September 17, 2020. Chairman Gardner stated that he would do this resolution plus the following three resolutions with one reading, one motion, and one second. They would then go into the presentation and so forth and have one vote for all.

Resolution R-122-2020 Recognition to District Chief Charlie Brown Resolution R-123-2020 Recognition to Officer Adam Tack Resolution R-124-2020 Recognition to Captain Terry Watts

### Mr. DiSabato moved to approve, seconded by Mr. Howard.

Mr. Allen stated that he would yield to Mr. Webster on <u>Resolution R-121-2020</u> because he had a lot of the happenings of what occurred.

Mr. Webster said it was a pleasure to recognize the first responders, especially those that had gone above and beyond the call of duty in what happened on the night of September 17, 2020. In reading the resolution they would recognize several different agencies that were involved as well as some individuals that were involved in the acts that took place that evening and saved the lives of a family. They really appreciated their service. He then read **Resolution R-121-220** and thanked Council and Mr. Allen for the recognition of the first responders and partner agencies that responded to this event. He then asked Chiefs Brown, Hendricks, Hill, Tanner, Officer Tack and Ms. Hardwick to join him at the podium. He presented plaques in recognition for the City of Conway Fire Department to Chief Brown, Horry County 911 to Ms. Hardwick, Horry County Police Department to Chief Hill, and Horry County Fire/Rescue to Chief Tanner. Those were the multiple agencies that were involved and then they had individuals who went above and beyond to make entry into the vehicle. <u>Resolution R-122-2020</u> was then presented to District Chief Charlie Brown and <u>Resolution R-123-2020</u> was presented to Officer Adam Tack. Captain Terry Watts was unable to be present for presentation of <u>Resolution R-124-2020</u>. He thanked them very much.

Mr. Allen said he had gone by the location the following morning and the vehicle was still there. It was bobbing up and down in the creek like a cork and he presented a photo of it. The men went into that water with nothing except a single rope and pulled two adults and two children out of the car and water. This was the kind of people that we had serving the citizens of Horry County. They took no thought of their own safety. They were there and saw a job that had to be done and they stepped in and did it. He thanked them for that.

District Chief Brown stated that he was the first one on the scene that night and saw the individuals in danger. Officer Tack happened to drive up and with his help, along with Captain Watts, they gained access to the car. There were two children trapped in the backseat of the car and the two adults were on the top of the car. The water was running fast and over their heads but they did what they had to do to save them. He appreciated Officer Tack coming up because if it hadn't been for him he didn't know if he could have saved the people because he didn't have anything with him to break the windows out but luckily he had something. Captain Watts was a big part of the rescue as well. He appreciated receiving the award and thanked them.

Officer Tack said that they all knew the way water worked. It was easy for him to get to the car but needed help getting back out and thanked the others that helped him that night. This was the kind of stuff that the media needed to see and this kind of stuff happened every day. They were quick to pick up the negativity but this stuff happens every day and not just in their case. He then thanked them.

District Chief Charlie Brown said that Captain Jason Freer was actually the one that responded that night. He was listening to the radio and knew that there was not a career station closer than Conway Fire at that point and he took it upon himself to respond. He was on scene in a couple of minutes and was able to make a fast rescue as well. With the relationships that they had built over the years he thought it had paid off and he thought this was a prime example of it. He thanked them.

Ms. Hardwick said they were the heartbeat of public safety in her opinion and the thing that everybody needed to remember about public safety was they were a team. Not one agency or department could have done this without all of them doing their part. They were proud to serve the citizens of the county and very proud to serve the first responders in the field. They always had their back. She thanked Council for recognizing them.

Chief Tanner thanked Council for recognizing what they do every day. He pointed out that Station 16 was an all volunteer station. They were volunteers at that station that responded that night along with the career folks. He thought if they go back to Team Horry, they could see it there. It doesn't matter whether it was the city, the county, or wherever it may be. They all work together for the betterment of the citizens. He thanked them and stated he would make sure the station got the resolution.

Mr. Allen said he was proud to be part of Team Horry and he so moved. The motion was unanimously passed.

Presentation and <u>Resolution R-120-2020</u> recognizing the 30<sup>th</sup> anniversary of Horry County 911. Mr. Vaught moved to approve, seconded by Mr. Prince.

Mr. Webster stated that it was a great pleasure to recognize the 911 system. The department had been in existence for 30 years. He could remember back that it was not there when he came. They were starting to build it and put it together. They were still responding to calls when people would call the seven digit line. When they broke into the modern era of 911 in 1990, there they were that day 30 years later and what a great asset 911 had proven to be. He had complete admiration for the staff that work at 911. He had been in public safety for a long time and that was one position he didn't think he could do. They did a great you under very stressful conditions. He could remember being in the field and they would help him get where he needed to go with directions or information to keep them safe so they could serve the people needing medical help. He then read the resolution and presented it to Ms. Hardwick. He thanked her for all her hard work.

Ms. Hardwick thanked Council and said she was honored to accept the award but she didn't do it alone. It was about her staff. She could tell them all about the technology changes that they had had in 30 years. It had changed a whole lot. It went from one computer screen in front of an individual taking calls and talking on a radio to six and seven respectively. They were the lifeline to the citizens and first responders and were most important. She then read their mission statement and recognized some of her staff that were there that night including two individuals, the call taker and dispatcher from the resolution prior to this. It was a team effort. She then recognized Ms. Gail Logan who took the first ever 911 call in Horry County 30 years ago. They could not do this without the support of Council, Messrs. Webster and Gosnell along with the finance office. It was a team effort. She knew that Mr. Allen was Team Horry but that was who they were and why they were successful in Horry County. She then thanked Council.

Mr. Hardee said he wanted to thank Ms. Hardwick and her staff also for doing the job they had done with the growth over the last 30 years. Most of the time all of their stuff was somebody not having a good day and they handled it well and did a great job. He wanted to tell them thank you.

Mr. Prince said in 1964 he joined the volunteer firemen first responders and the way that they knew about a call was a siren at the top of a water tower. That was how they knew to get there and get their directions. They had come a long way.

Mr. Allen said he could attest to the fact that they were the heartbeat, the lifeline because he was one that had been out there in the wee hours of the morning struggling with a suspect on the side of the road way out in the middle of nowhere. He would reach up and key that mic, call for help, and they heard him.

#### The motion was unanimously passed.

<u>Resolution R-128-2020</u> recognizing David Jacobs on his retirement after 45 years of service to Horry County Government. Mr. Worley moved to approve, seconded by Mr. Howard.

Mr. Allen said if they had been on Council for just a little while you knew who Mr. Jacobs was. If you had done any building or construction in this County you know who Mr. David Jacobs was. He then read the resolution. He had never contacted Mr. Jacobs with a situation that he did not work diligently to resolve. He had always followed up and gotten back with him. He was the epitome of what a perfect Horry County employee was.

Mr. Gosnell said he wanted to thank Mr. Jacobs personally for all that he had done personally for him. He had worked with him for 30 years and if you looked up the definition of dedication in the dictionary, it would be a picture of David Jacobs.

Mr. Allen then presented the resolution to Mr. Jacobs.

Mr. Jacobs said he appreciated it and it was not just him. It was his staff that he had. They were tremendous. They had been put at the drive-through next door and they did over 3500 transactions in September. It was up 30%. The staff never missed a beat the previous year. It meant a lot when you had a staff like his. He appreciated his staff and the Council for the award and thanked them.

#### The motion was unanimously passed.

**Update on RIDE II and RIDE III Projects.** Mr. Jason Thompson presented a PowerPoint presentation. He presented a slide on one of the first RIDE III projects that they had completed. It was an overhead picture of Palmetto Pointe Boulevard that served as a second ingress / egress point out to Hwy 544. There were a lot of positive comments that they saw on the roadway that was in place thanks to the last penny that the citizens of Horry County voted for. He then presented the RIDE II county one-cent capital sales tax projects. They were mostly complete. Total summation of the balance that was not encumbered as of that day was roughly \$32 million out of the RIDE II funds. He presented a slide on the RIDE III project status and RIDE III revenue. The numbers meant that they were pushing forward on collection. Everyone knew it was an 8 year program and April 30, 2025 was their slated completion date as far as collecting the last RIDE III penny. If they could continue at the current rate they should collect \$592 million by the end of 2024 barring no more incidents slipping in such as Covid-19 or a hurricane where there is nothing that they could do. He presented a slide on what was next which was Postal Way Extension, Middle Ridge Avenue, and Carolina Forest Boulevard Widening: Southside Multi-use path. He thanked Council for their support as they continue to push forward and asked that everyone drive safe through their work zones.

Mr. Prince asked Mr. Thompson if the municipalities were supposed to select the resurfacing and present them to him.

Mr. Thompson said yes. When they first started the program in 2017 each municipality submitted to them a road list that they were intending to work on. Staff reviewed that road list and responded back to them to start.

Mr. Worley wanted to know where they stood on Hwy 31.

Mr. Thompson said currently North Carolina was going through the environmental process. There was a follow-up meeting and a slight delay had been put into that because of comments that were made during the public information meetings. They were held in North and South Carolina and what came out of those meetings was that the people in the area wanted one more additional route looked at so the DOT, North Carolina and South Carolina, were going back and analyzing that one route now. Then they would be pushing forward as far as the selection of the preferred alternative.

Mr. Worley asked what kind of timeframe they were talking about.

Mr. Thompson said they were still looking as far as the selection process at two years.

Mr. DiSabato referred to the Southside Multi-use path on Carolina Forest Boulevard and asked if the construction of that would be completed at the same time that the road construction would be completed.

Mr. Thompson said they intended to construct the Southside path concurrently with the remaining phases of Carolina Forest Boulevard. They would be meeting with POAs and HOAs shortly. They would need easements, some permissions, to place the path slightly outside of the right-of-way so they would need assistance on contacting those agencies.

Update on Stormwater Projects. Mr. Roth said they had done an update at the I&R Committee on the remnants of Hurricane Sally. After every rain event that they have they typically want to know how much rain that they had gotten and how did it effect the county. They did an update on that and how much rain. It was interesting at the end to see how it affected the riverine flooding. He presented a PowerPoint presentation. One thing to note was typically the design was 24 hours and this was not a 24 hour rain event. This was a two hour rain event so the amount of rain that they got, which they would typically get in a full day, they got within two hours. The flooding, especially in the Waccamaw, they could see on the slide where the storm came through. It came right up the Waccamaw River and they started getting calls in Bucksport, then Conway, and then a lot of calls between Hwy 22 and Little River. The reason for that was they were getting anywhere between 5.5 inches of rain in two hours up to seven inches of rain in two hours in the Little River area. Seven inches of rain was what their total design was so the massive amount of rain that they had where the systems are designed over a 24 hour period. They talk about 2020 being unprecedented, this was another thing to look at again. He presented the rainfall amounts. Typically in a hurricane you get the rainfall over a period of time but when you get 5 - 7 inches in 2 hours, the system has no time to recover. Typically, out of the 160 - 170 service requests that they get the typical answer the next day was it was gone within a couple of hours. That tells them that the system actually worked better than it was designed for because it took a while for the water that staged up in the road and then it left. They did have some areas that there were issues with but those were when the next day there was water still in the roads or still in people's yards. That was because there was an issue downstream with something having to be cleaned or maintain some drainage easements. That was one of their issues that they work on. He presented a slide for June 2020 riverine flooding/14 day total rainfall. The other thing was that they had a lot of issues with riverine flooding in June. The slide showed the rainfall that they had gotten and the Pee Dee River Basin which he pointed out that went all the way up to Virginia. That area got the massive amount of rain while Horry County didn't get as much. That was why two weeks later our rivers were going up and we were seeing flooding in Socastee, Bucksport and Conway. He then showed a slide of the September rain event that showed where we were getting from 5 - 7 inches of rain within two hours. If they noticed, in the upper region they didn't get much rain at all. We had some riverine flooding but not even close to what they were seeing from June and by the time he put the report together a week later the rivers were already receding. That tells them that when it comes down to this massive riverine flooding it was not from the rain that we were getting in Horry County. Our water was gone and out in the ocean by the time they start seeing these rivers rise. Mr. Allen and the I&R committee felt it was important to try and educate the public on what was actually going on with the rain and why they were having so many issues.

Mr. Allen said that so many people don't stop and think how flat Horry County was and how far water had to go before it gets to the ocean. Anytime you have an extraordinary amount of rainfall like this you were going to have some flash flooding in this county, but you have to give it time in order for it to exit. Often times we don't have a lot of patience. He understood that, but it was a low area and a long time before water falls out. He was asking people to exercise patience during these events. If they had an issue, stormwater would come out and check it. We live in the low country and it's called the low country for a reason. They always hear fill and build. There may be some out there but most of our flooding occurs because we are a low county and it doesn't matter how wide or deep you dig a ditch our water table was going to stay at a certain level. It was only going to exit out into the ocean south of us through Winyah Bay in time. They had to give it time.

Mr. Servant thanked Mr. Roth for his presentation. He could reflect back to the meeting they had with the engineer from Duke Energy that was talking about the dams and he thought this presentation paints a vivid image of some of the points that members of the Council were making during that meeting. It showed that they needed to make sure that they were having and pressing forward with Mr. Worley's committee on flood and getting the officials from Duke Energy and the operators that operate those dams to hopefully get us some relief because all that water does come down here during these major rainfall events and impacts the citizens adversely. He would also like to make sure they include Tom Mullock and the chairman of the governor's commission on flood as well. He was intimately involved across the state, especially up in the

midlands and upstate, as it relates to these dams as well. He thanked Mr. Roth for bringing it to their attention again. Hopefully they could do something about it.

Mr. Prince said we were a blessed county because just a few thousand years ago this was part of the Atlantic Ocean. We were blessed to even have a county to live in.

Mr. Crawford thanked Mr. Roth for all his hard work and diligence. He did a great job on stormwater. He asked Mr. Roth, given his expertise in this area, what would he say was the most immediate solution in regards to riverine flooding.

Mr. Roth said for us he thought they needed to spend time looking and analyzing the Pee Dee River. He thought they needed to get good models of the Pee Dee and the Waccamaw Rivers before they could really make any decisions on what they could do. He thought if they were to say what their immediate need was, their immediate need was to probably have both those rivers modeled so they know exactly what they were doing and how they react.

### READING OF ORDINANCES:

Third Reading – <u>Ordinance 84-2020</u> to approve the request of Antioch Farms LLC, agent for McNabb Shortcut LLC, to amend the official zoning maps. **Mr. Hardee moved to approve, seconded by Mr. Allen.** 

Mr. Schwerd said this was an amended request because it was previously the MG district and this version was an amendment. The applicant requested the amendment to take it to AG2 instead of the MG district since they were no longer doing pending ordinances. So they would need to vote to amend.

Chairman Gardner said they needed a motion to amend it. Mr. Hardee moved to amend, seconded by Mr. Servant. The motion as amended was unanimously passed.

Second Reading and Public Hearing – <u>Ordinance 86-2020</u> to add certain properties to the Horry County Historic Property Register as individual historic properties. Mr. Vaught moved to approve, seconded by Mr. Howard. There was no public input. The motion was unanimously passed.

Second Reading and Public Hearing on the following Ordinances to approve the request to amend the official zoning maps:

Ord 88-2020 Wil Witt, agent for Grand Strand Christian Church. Mr. Vaught moved to approve, seconded by Mr. Prince.

Mr. Bernard McLeroy thanked Council for hearing his concerns about this zoning. He lived adjacent to the zoning in question. He had been in his custom built home for one month and now this proposal was to change the property in front of his house from a single residence to a multi-dwelling, to a 24 apartment complex or assisted living. As the letter he submitted to Mr. Wright about his concerns stated he relocated to Horry County in 2013 and had been looking for a specific property for his needs. This was the property that he found. It was on a private road. His concern was that once this zoning gets changed they could build anything. He was looking at a long term zoning for this. The only reason he purchased this property was for single family residence. If this was changed it could be an assisted living center. It could be all kinds of different things. He spent a lot of time and effort checking the county records to ensure that this wouldn't happen. In the past zoning meeting he presented a covenant letter that stated this was only for single family residences, but at that meeting the attorney at hand did advise him that there had been an amendment to that so that was not his concern now. His real concern was how this was going to affect his property in the long term. He had a mobile home park to his left and for the next half a mile there were all single family residences so he didn't even think this would be a concern. Not saying that there were not multi-dwellings in that area because there were. One of the things

he addressed in his letter to Mr. Vaught since he wasn't available for the first reading was that when they were recommending these hi-density areas what kind of measures are they as the county doing for safety as far as the pedestrians. Sidewalks, bicycle lanes and things of that nature. That was the problem they were having on Burcale and Claypond Road now. He wanted to have his voice heard and asked Council to pay close attention to his concerns and take them into consideration. As far as what the church was proposing as in the assisted living center for some of the older members in that congregation, he did applaud that. He was not trying to stop a great process that the community needed. He was just saying to not put it on that lot. This was not a personal thing. He had asked Pastor Dan to put the proposal on another property and was told it was probably not going to happen as far as funding. He wanted to be heard on changing the single family residence, just this part. He was not talking about everything that they own but just the part that was right in front of his house.

Mr. Will Wick, representing the Grand Strand Christian Church, said the church had been there 39 years. In 1985 they bought this piece of property and at that time the covenant said they could go ahead and build. It was a single family at one point but that had been changed long before Mr. Bernard purchased his property. The church would like to go ahead and build 24 townhouses that would accommodate the elderly people that were at their church looking to downsize and allow them to be closer to the church and have a community of other believers to be able to help them out in their older times. They were trying to make that as a multi-family. He was a licensed contractor in South Carolina for over 21 years. He would be overseeing the project for the church. He had always worked with Horry County and he didn't build anything that was not going to be appropriate and very nice. He had a conversation with Mr. McLeroy after the zoning meeting. His concern was about a fence. He knew that in the county ordinance you had to have a fence, vegetation, privacy, and everything they do was going to be to and over and above the local building codes. With that being said they would like to be able to try to proceed with this and allow their elderly congregation to have a place to live until the Lord calls them home.

#### Public input was closed.

### The motion was unanimously passed.

Ord 89-2020 Jones & Jones Properties LLC. Mr. Crawford moved to approve, seconded by Mr. Allen. There was no public input. The motion was unanimously passed.

Ord 90-2020 G3 Engineering, agent for DG Golf Limited Partnership. Mr. Vaught moved to approve, seconded by Mr. Howard. There was no public input.

Mr. Worley asked Mr. Schwerd if this area flooded.

Mr. Schwerd said the parcel floods. However they worked with the developer before they submitted the plans to make sure that every lot that was being built was actually located outside and above the Florence high water mark. So none of the area that was impacted with Florence was even in the area that they would be developing. It was be below and outside of the lot area.

#### The motion was unanimously passed.

First Reading – Ordinance 96-2020 to amend the zoning ordinance of Horry County and to remove mining permits and standards thereof. Mr. Vaught moved to approve, seconded by Mr. Howard.

Chairman Gardner stated the he was going to have Mr. Schwerd give them a brief presentation on the timing on how this was going to move through second and third reading, planning and zoning, and any other requirements that they have.

Mr. Schwerd said based on the discussion that they had at the mining workshop staff was directed by Council to work with the proposed amendment to the mining district and that had four parts to that. The first part was deleting Chapter 13, Article 6 which was the Council permitting process. The next part was

amending the zoning ordinance dealing with mines. The third part was amending the stormwater requirements that specifically deal with the mining requirements. The fourth part was amending the comprehensive plan that deals with how the county, or discusses how the county regulates mines. To give them that, the first part, they wanted to break it down and give them a timeframe so they could understand how everything was moving forward with Chapter 13 which was in the zoning code text amendment. They had that before them in Ordinance 96-2020. First reading would be that night. If that was approved it would go to planning commission on November 5th and then second reading would be available for November 17th and third reading would be December 8th. With stormwater requirements that first reading would be scheduled for October 20th Council and then November 17th and then December 8th. Then the comprehensive plan amendment would be October 20th for first reading. Second reading would be November 17th. Planning commission would review it on December 3rd. Third reading would be December 8th. They timed the stormwater and the comprehensive plan amendments together since they didn't have first reading that night. The reason it was going to planning commission was the planning commission was required to review and make recommendation on comprehensive plan amendments and that process currently required a 30 day public notice of planning commission. So they had to push that one out. However, Council could review, discuss, and approve the readings as long as planning commission has made recommendation prior to the third reading of County Council.

Chairman Gardner asked if he was done with his presentation.

Mr. Schwerd said he was finished. All he wanted to do was present the timeframe so that everybody was working off the same page.

Chairman Gardner said that was what they wanted because they were concerned about that the last time. Make sure they could get all three of the components together and move forward and be done by December 8<sup>th</sup> if Council wanted to go in that direction. He wanted to remind everybody that this was first reading. They would have second reading where they would hear from the public and Council.

Mr. Loftus said he would like to ask what happened to <u>Ordinance 45-2020</u> which got second reading that covered all this. He didn't know how that got side tracked.

Mr. Schwerd said at the Council workshop Council voted, or took a poll to say that they no longer wanted to move forward with that and that they wanted to move forward with the proposed Pierce ordinance at the time. That was what <u>Ordinance 96-2020</u> was. <u>Ordinance 45-2020</u> was still sitting out there. It hadn't been killed or denied.

Mr. Loftus said he didn't understand why they wanted to basically wash their hands of this because Williamsburg, Charleston, Beaufort, Berkeley, Colleton, Jasper all in the low country have some type of mining ordinance or they address it, some in different ways. Three of them, Charleston, Beaufort, and Berkeley, use special exemption from the ZBA and Colleton allows it as a conditional use. Jasper was pretty close to what their Ordinance 45-2020 was as a conditional use only in a zone similar to the MG zoning that was presented. He came up with several instances. Granted that you could find an exception to everything, but there were several golf courses, one in Mr. Servant's district and three in his, that were closed that had enough room that they could be mined right next to houses. One being his house. Indian Wells had a section that had four holes parallel to each other about 450 yards by 250 yards and that was somewhere around 22 football fields so there was plenty of room for them to get in there and do what they have to. Being an engineer he understood completely trying to get the mine close to the project because of the transportation costs and things of that nature. He also recognized that after the mine was done there was an amenity in the form of a lake or stormwater retention area so he was not totally against it. It was just that he thought there was somehow, someway they had to protect the existing housing from being subjected to mines. Was he correct that the hours go from 6:00 a.m. to their proposal of 6:00 - 7:00 p.m.? This one goes 24/7. Was he correct?

Mr. Schwerd said this proposal does not propose to limit the time frame.

Mr. Loftus said it could go 24/7? It could operate 24 hours a day, seven days a week. Correct?

Mr. Schwerd said that was the proposed ordinance, yes.

Mr. Loftus said he thought they might want to take a look at it and perhaps modify it to address some of these concerns.

Chairman Gardner said he thought this ordinance didn't say what the hours would be but DHEC would have to approve it and DHEC would not approve mining at night time or mining with artificial lighting. The hours would be 7:00 a.m. to 6:00 p.m. and it may be even earlier depending on what time the sun sets but they could work all that out. They still had a little bit to go but this was first reading.

Mr. Loftus said he understood it was first reading. He just wanted to present his concerns and that hopefully they could work something out because he couldn't vote for it the way it was.

Chairman Gardner said that was why they had the workshop the week before and that was why they had moved forward with what they were doing currently. If they needed to do something in the future they could but he didn't want to get too bogged down. He wanted everybody to be able to speak. They had second reading coming up soon.

Mr. Worley said he was going to speak for District 1. He would like for staff, based on this ordinance, he would like for staff to show him every parcel in District 1 that can have a mine. He would suggest that the rest of Council do the same. If there was a parcel in their district that can be mined they need to know it based on this ordinance.

Chairman Gardner asked if he wanted them to do that then or next time...

Mr. Worley said no. That was going to take some time to do.

Mr. Gosnell said they would have that to Council either before the next meeting or at the meeting.

Mr. Worley wanted to give them an example. Let's just say Brooksville, Hwy 111 and 57. There was a parcel there in the corner of 25 acres. Could they mine that? If they could based on this ordinance, he had an issue with that.

Mr. Servant said he wanted to make one point and that was a lot of the property that they were using as examples, the value of the property significantly outweighs for it to be developed with residential housing than it does with mining. He would say that you look at some of these parcels and the land values and building on it, not digging holes on it. He would say a good example would be any property on the ocean front or the three acres across from Mr. Worley's hotel. He was not going to dig those up and put mine holes in it. You would develop it and put houses or townhomes.

Mr. Vaught said he wanted to echo what Mr. Servant said. The economics of this deal were if the property and property and developable property now was becoming more and more scarce every day. They had to balance the usage for developable property versus the ability to be able to take dirt off of that property and move it to another piece of property. If they can't do that, then they were cutting off their nose to spite their faces. When they look at the setback rules that DHEC requires for mines he didn't think it was possible for Deerfield Golf Course to be developed as a mine. Other than for maybe some lakes being put there for amenities to build around and so forth. If that was the case and they can't mine it, what are they going to do with the dirt that comes out of the lakes that they want to dig for stormwater and to build amenities? They had to move that dirt somewhere. If they can't move it somewhere they had to put it somewhere on site which screwed up the value of the land. So he thought they had to be really flexible here and let economics drive this deal because he had talked to people who have talked about having 200 acres that was prime mine land but if they mine it eventually they would get a certain amount of money out of it over 20 years. If they develop it then that property was much more valuable to them as developable property than it would be as a mine. So why would they mine it. He thought they had to look at all of that stuff, but basically he was echoing what Mr. Servant said. If the economics of this deal says that if you had property that was more valuable to develop you were going to develop it. You were not going to use it as a mine.

Chairman Gardner said in following up on that when you hear mining some of the people back home or in the audience, it was not the right connotation that they were talking about. They were primarily talking about borrowing pits and it would go in line with the construction which makes it an economic better decision to do that. So borrowing the dirt from here or there.

Mr. DiSabato said he didn't want them to lose sight of the fact that they were not talking about deregulating mining activity. They were talking about the appropriate state agency to regulate the mining activities was DHEC through the state legislature. What they were talking about doing was just not duplicating efforts and inserting themselves into a process that they didn't need to be inserted into. He didn't want to lose sight of that.

Mr. Crawford echoed what Messrs. DiSabato, Vaught and Servant said. They don't want to duplicate what DHEC was already doing. That can potentially create issues for the county. He thought Messrs. Vaught and Servant were right on the economics. He thought it was important for people to understand when they talk about a mine it may not be what they were actually thinking about. They were talking about a hole in the ground where someone was digging. Primarily in residential they were talking about a retention pond. So for him the question becomes what do they do with the dirt after it's lifted up out of the ground? If there was excess dirt they needed some way to haul that dirt off the property if they needed to use it somewhere else. He didn't want to do anything that would cripple that ability.

### The motion passed with Mr. Loftus voting nay.

#### OLD / NEW BUSINESS:

Chairman Gardner stated that the vote was taken while they were conducting their business and Mr. Kirk Truslow would be the next board member for the Board of Zoning Appeals.

#### ANNOUNCEMENTS: None.

**MEMORIAL DEDICATION:** Jacob Hancher; Johnny E. Dunn; Anne Hunter Martin; Sandra Prevatte; Carolyn Baxley; Jeri Richardson Masterson; and J. T. West.

**UPCOMING MEETINGS:** Regular Council meetings – Oct 20, 6:00 p.m.; I & R Committee – October 27, 9 a.m.; Public Safety Committee – Oct 13, 9:00 a.m.; Transportation/Econ Dev Committee – Oct 13, 2:00 p.m.; and Administration Committee – October 27, 2:00 p.m.

### EXECUTIVE SESSION: None.

ADJOURNMENT: With no further business, Mr. Prince moved to adjourn at approximately 7:15 p.m. The motion was unanimously passed. The meeting was adjourned in memoriam of Jacob Hancher, Johnny E. Dunn, Anne Hunter Martin, Sandra Prevatte, Carolyn Baxley, Jeri Richardson Masterson, and J. T. West.

COUNTY OF HORRY

#### ORDINANCE 86-2020

### STATE OF SOUTH CAROLINA

# AN ORDINANCE TO ADD CERTAIN PROPERTIES TO THE HORRY COUNTY HISTORIC PROPERTY REGISTER AS INDIVIDUAL HISTORIC PROPERTIES.

**WHEREAS** Horry County has recognized the need to preserve the County's local heritage as an irreplaceable asset thru the creation of a list of designated individual properties, sites and landmarks; and,

**WHEREAS** The Mt. Pisgah Church Cemetery contains at least 80 gravesites, dating to at least 1964, and contains veterans from World War II, the Korean War, and the Vietnam War; and,

**WHEREAS** The Pine Island Community Cemetery contains at least 731 gravesites, dating to at least 1936, and contains veterans from World War I, World War II, the Korean War, the Vietnam War, and the Persian Gulf War; and,

**WHEREAS** The Averett & Harriet Floyd Strickland Burial Site contains at least 6 gravesites, dating to at least 1896, and contains a veteran from the Civil War; and,

**WHEREAS** The Calvary Freewill Baptist Church was founded in in 1937 with eight members and Brother Benton as the pastor. The existing church structure dates to 1938; and

**WHEREAS** The Cane Branch AME Church was founded in 1838 with a deed for one acre of property with the building and "the privilege of timber adjoining the land that may be necessary in order to keep the building erected." The recorded price for the parcel was twenty five cents; and,

**NOW THEREFORE** by the power and authority granted to the Horry County Council by the Constitution of the State of South Carolina and the powers granted to the County by the General Assembly of the State, it is ordained and enacted that;

<u>Mt. Pisgah Church Cemetery, Pine Island Community Cemetery, Averett & Harriet Floyd</u> <u>Strickland Burial Site, Calvary Freewill Baptist Church and the Cane Branch AME Church</u> <u>be added to the Horry County Historic Property Register.</u>

AND IT IS SO ORDAINED, ENACTED AND ORDERED this 20th day of October, 2020.

#### HORRY COUNTY COUNCIL

Johnny Gardner, Chairman

Harold G. Worley, District 1 Dennis DiSabato, District 3 Tyler Servant, District 5 Orton Bellamy, District 7 W. Paul Prince, District 9 Al Allen, District 11 Bill Howard, District 2 Gary Loftus, District 4 Cam Crawford, District 6 Johnny Vaught, District 8 Danny Hardee, District 10

Attest:

Patricia S. Hartley, Clerk to Council

First Reading: September 15, 2020 Second Reading: October 6, 2020 Third Reading: October 20, 2020

### County Council Decision Memorandum Horry County, South Carolina

Date:	July 21, 2019
From:	Planning and Zoning
Division:	Infrastructure & Regulation
Prepared By:	Lou Conklin, Senior Planner
Cleared By:	David Schwerd, Planning Director
Committee:	Infrastructure & Regulation
Regarding:	Horry County Historic Property Register

### **ISSUE:**

Should Horry Council add the following properties be added to the Horry County Historic Property Register?

- 1. Mt. Pisgah Baptist Church Cemetery
- 2. Pine Island Community Cemetery
- 3. Averett & Harriet Floyd Strickland Burial Site
- 4. Calvary Freewill Baptist Church
- 5. Cane Branch AME Church

### **PROPOSED ACTION:**

Add the referenced historic properties to the Historic Property Register.

### **RECOMMENDATION:**

The Board of Architectural Review and Historic Preservation recommended approval at their June 16, 2020 meeting.

### BACKGROUND:

Horry County has recognized the need to preserve the County's local heritage as an irreplaceable asset through the creation of a list of designated individual properties, sites and landmarks, known as the Horry County Historic Property Register.

Horry County has established the prerequisites for a property to be added to the Register, those being, the Property:

- a. Has significant inherent character, interest, history, or value as part of the community or heritage of the community, state or nation; or
- b. Is the site of an event significant in history; or
- c. Is associated with a person or persons who contributed significantly to the culture and development of the community, state or nation; or
- d. Exemplifies the cultural, political, economic, social, ethnic or historic heritage of the community, state or nation; or
- e. Individually, or as a collection of resources, embodies distinguishing characteristics of a type, style, period or specimen in architecture or engineering; or

- f. Is the work of a designer whose work has influenced significantly the development of the community, state or nation; or
- g. Contains elements of design, detail, materials or craftsmanship which represent a significant innovation; or
- h. Is part of or related to a square or other distinctive element of community planning; or
- i. Represents an established and familiar visual feature of the neighborhood or community; or
- j. Has yielded, or may be likely to yield, information important in pre-history or history.

The Horry County Board of Architectural Review and Historic Preservation (BAR) has been charged with the responsibility of identifying and recommending to County Council the addition of properties meeting the above standards to the Horry County Historic Property Register.

### ANALYSIS:

After conducting a public hearing, the Board of Architectural Review has unanimously determined that each of the historic sites numbered 1 through 5 above, meets the requirements of Section 1706.1 of the Horry County Zoning Ordinance, *Criteria for Historic Designation*. Each of the proposed sites is a minimum of fifty (50) years old in addition to meeting other standards. The Board of Architectural Review recommends adding the referenced properties to the Horry County Historic Property Register.

COUNTY OF HORRY

#### Ordinance 88-2020

#### STATE OF SOUTH CAROLINA

AN ORDINANCE TO APPROVE THE REQUEST TO AMEND THE OFFICIAL ZONING MAPS FOR HORRY COUNTY, SOUTH CAROLINA, SO AS TO REZONE PIN 42705030029 FROM RESIDENTIAL (SF10) TO MULTI-RESIDENTIAL THREE (MRD3)

WHEREAS, Ordinance Number 1-87 authorizes Horry Council to periodically amend the Official Zoning Maps for Horry County; and,

WHEREAS, a request has been filed to amend the maps for the above mentioned parcel of land; and,

)

)

WHEREAS, Horry Council finds that the present zoning is not appropriate for the above mentioned parcel(s) of land; and,

WHEREAS, Horry Council finds that the request to rezone the property from Residential (SF10) to Multi-Residential Three (MRD3) is in compliance with the Comprehensive Plan and the good of the public welfare and is a reasonable request:

**NOW THEREFORE** by the power and authority granted to the Horry County Council by the Constitution of the State of South Carolina and the powers granted to the County by the General Assembly of the State, it is ordained and enacted that:

- <u>Amendment of Official Zoning Maps of Horry County:</u> Parcel(s) of land identified by PIN 42705030029 and currently zoned Residential (SF10) is herewith rezoned to Multi-Residential Three (MRD3).
- Severability: If a Section, Sub-section, or part of this Ordinance shall be deemed or found to conflict with a provision of South Carolina law, or other pre-emptive legal principle, then that Section, Sub-section or part of this Ordinance shall be deemed ineffective, but the remaining parts of this Ordinance shall remain in full force and effect.
- Conflict with Preceding Ordinances: If a Section, Sub-section or provision of this Ordinance shall conflict with the provisions of a Section, Sub-section or part of a preceding Ordinance of Horry County, then the preceding Section, Sub-section or part shall be deemed repealed and no longer in effect.
- 4) Effective Date: This Ordinance shall become effective on Third Reading.

AND IT IS SO ORDAINED, ENACTED AND ORDERED this 20th day of October, 2020.

#### HORRY COUNTY COUNCIL

Johnny Gardner, Chairman

Harold G. Worley, District 1 Dennis DiSabato, District 3 Tyler Servant, District 5 Orton Bellamy, District 7 W. Paul Prince, District 9 Al Allen, District 11 Bill Howard, District 2 Gary Loftus, District 4 Cam Crawford, District 6 Johnny Vaught, District 8 Danny Hardee, District 10

Attest:

Patricia S. Hartley, Clerk to Council

First Reading: September 15, 2020 Second Reading: October 6, 2020 Third Reading: October 20, 2020

#### Rezoning Review Sheet



PRO	O P	ER	TY	INF	ORM	AT	ION
-----	-----	----	----	-----	-----	----	-----

Applican	t Wil Witt (Energov #	049521)		Rezoning	Request #	2020-07-001
PIN #	42705030029	County Council District #			District #	8 - Vaught
Site Location	Burcale Rd in Myrtle E	Purcele Pd in Mutte Reach				Approval
				PC Recomm	nendation	Approval 8:1
Property Owne Contac	L! Grand Strand Constia	n Church (Daniel Banks)		Size (in acres) o	f Request	2.5
ZONING DIS	TRICTS	LOCATION INFOR	MATION	ADJACE	NT PRO	PERTIES
Current Zoning	SF10	Flood and Wetland Information (proposed FEMA maps)	Chance Flood	SF10	SF10	SF10
Proposed Zoning	MRD3	Public Health & Safety (EMS/fire) in miles	3.6	SF10	Subject Property	GR
Proposed Use	Pesidential	Utilities	Public	SF10	NC	NC
r toposeu ose	Residential	Character of the Area	Residential			
OMMENTS						
omprehensive Pla	n District: Suburban/ Sc	enic & Conservation Overlag	/Area Plan: No	ne		
Discussion: The app inits. As proposed, th sowned by a church 0.2%) flood zone on the intent of MRD is	plicant is requesting to rez the project is not incorpora in the near vicinity and is the preliminary flood map to provide opportunities for	one from Residential (SF10) to Mu ting sustainable development criter located in a predominately resider	Iti-Residential (M ria and would hav tial area. A portic ply imagingative a	RD3) for the place re a gross density on of the property i approaches to con	of 10 units/a is within the nmunity desi	cre. The parcel 500 year gn involving

Comprehensive Plan District:	Suburban/ Scenic & Conservation	Overlay/Area F
completiensive rian District.	Suburbally Scellic & Collselvation	Uverlay/Alea F

34

Date Notification Mailed: 7/16/2020

Report Date: 7/16/2020

BY: 2

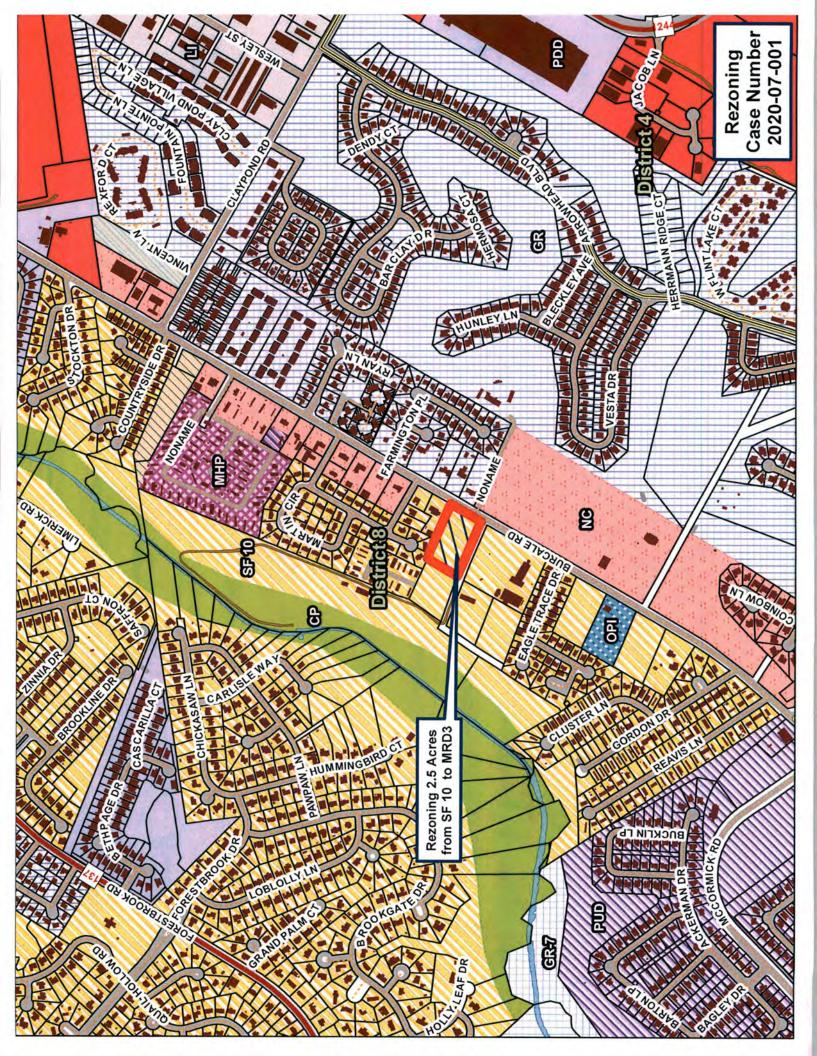
Public Comment: 9/3/2020 Bernard Mcleroy spoke in opposition of the request. His concerns were property value, traffic, safety and density.

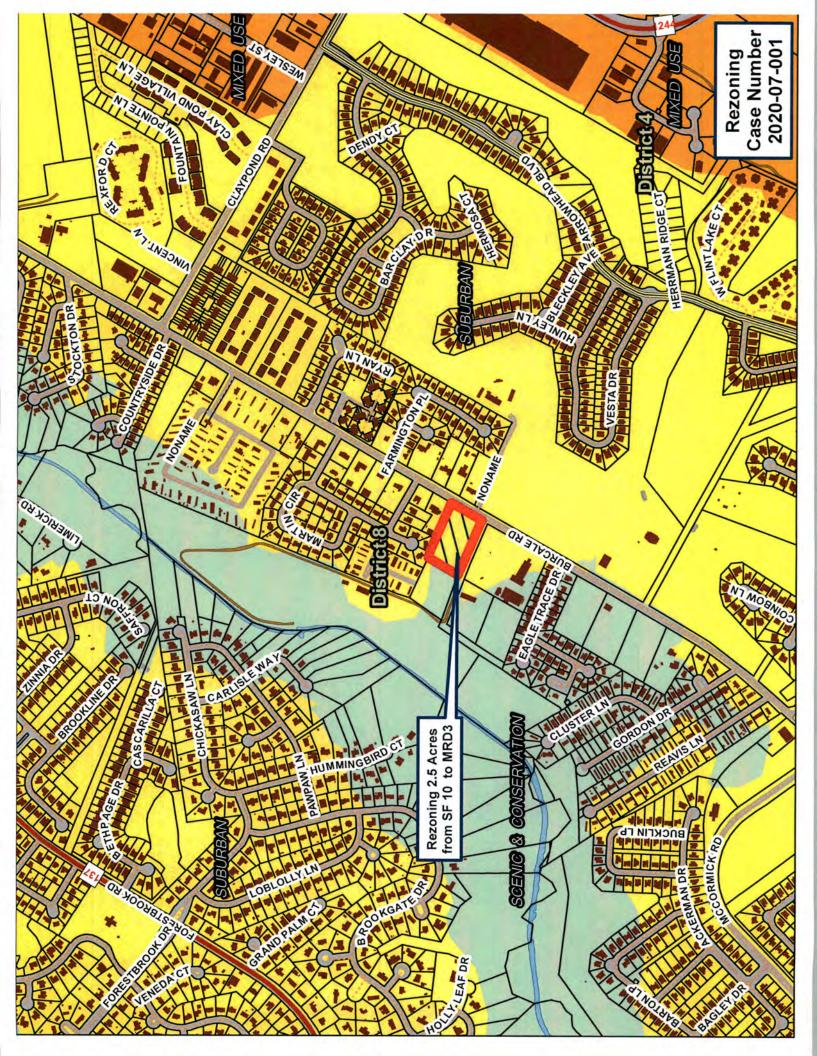
### TRANSPORTATION INFORMATION

Daily Trips based on existing use / Max Daily Trips based on current zoning	0/80	Existing Road Conditions	State , Paved, Two-lane
Projected Daily Trips based on proposed use / Max Daily Trips based on proposed zoning)	150 / 150	Rd, Station, Traffic AADT (2019) % Road Capacity	US 501, Station (163) 60,400 AADT 75-80%
Proposed Improvements			

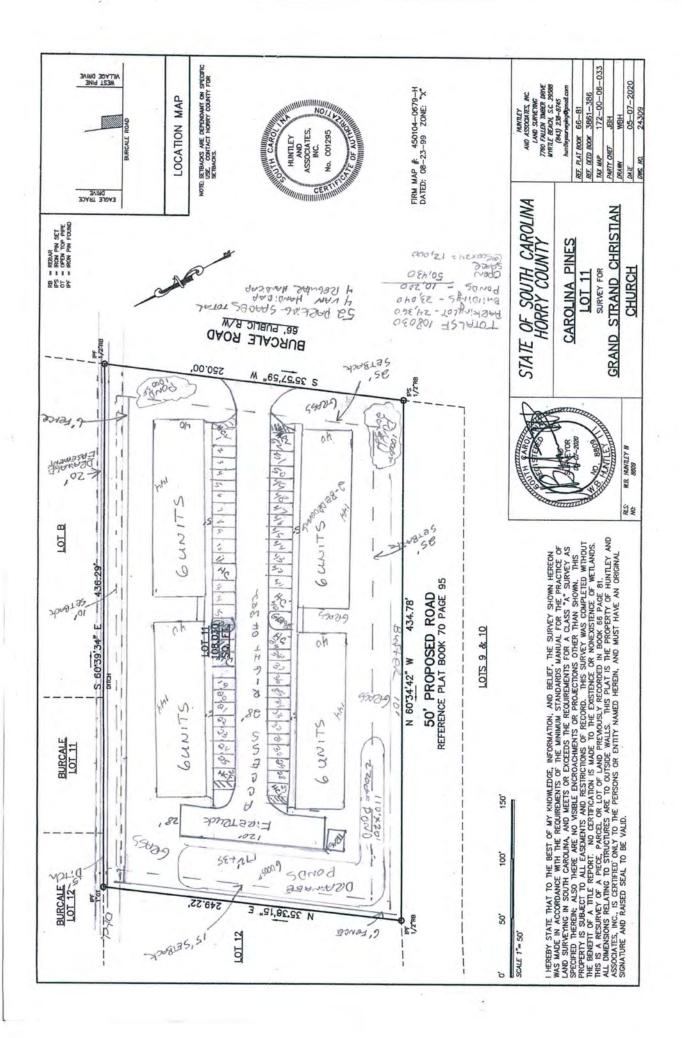
#### DIMENSIONAL STANDARDS

11 Passing	Requested	Current	Adjacent	Adjacent	Adjacent	Adjacent
Les Contraction	MRD3	SF10	SF10	GR	NC	
Min. Lot Size (in square feet)	.75 ac	10,000	10,000	6,000	10,000	
Front Setback (in feet)	25	25	25	20	25	
Side Setback (in feet)	10	10	10	10	10	
Corner Side Setback (in feet)	25	15	15	15	15	
Rear Setback (in feet)	15	15	15	15	15	
Bldg. Height (in feet)	40	35	35	35	35	









COUNTY OF HORRY

#### Ordinance 89-2020

#### STATE OF SOUTH CAROLINA

AN ORDINANCE TO APPROVE THE REQUEST TO AMEND THE OFFICIAL ZONING MAPS FOR HORRY COUNTY, SOUTH CAROLINA, SO AS TO REZONE PIN 44001040047 FROM RETAIL CONSUMER SERVICES (RCS) TO HIGH BULK RETAIL (RE4)

WHEREAS, Ordinance Number 1-87 authorizes Horry Council to periodically amend the Official Zoning Maps for Horry County; and,

WHEREAS, a request has been filed to amend the maps for the above mentioned parcel of land; and,

)

)

)

WHEREAS, Horry County Council finds that the present zoning is not appropriate for the above mentioned parcel(s) of land; and,

WHEREAS, Horry Council finds that the request to rezone the property from Retail Consumer Services (RCS) to High Bulk Retail (RE4) is in compliance with the Comprehensive Plan and the good of the public welfare and is a reasonable request:

**NOW THEREFORE** by the power and authority granted to the Horry County Council by the Constitution of the State of South Carolina and the powers granted to the County by the General Assembly of the State, it is ordained and enacted that:

- <u>Amendment of Official Zoning Maps of Horry County:</u> Parcel(s) of land identified by PIN 44001040047 and currently zoned Retail Consumer Services (RCS) is herewith rezoned to High Bulk Retail (RE4).
- Severability: If a Section, Sub-section, or part of this Ordinance shall be deemed or found to conflict with a provision of South Carolina law, or other pre-emptive legal principle, then that Section, Sub-section or part of this Ordinance shall be deemed ineffective, but the remaining parts of this Ordinance shall remain in full force and effect.
- Conflict with Preceding Ordinances: If a Section, Sub-section or provision of this Ordinance shall conflict with the provisions of a Section, Sub-section or part of a preceding Ordinance of Horry County, then the preceding Section, Sub-section or part shall be deemed repealed and no longer in effect.
- 4) Effective Date: This Ordinance shall become effective on Third Reading.

AND IT IS SO ORDAINED, ENACTED AND ORDERED this 20th day of October, 2020.

#### HORRY COUNTY COUNCIL

Johnny Gardner, Chairman

Harold G. Worley, District 1 Dennis DiSabato, District 3 Tyler Servant, District 5 Orton Bellamy, District 7 W. Paul Prince, District 9 Al Allen, District 11 Bill Howard, District 2 Gary Loftus, District 4 Cam Crawford, District 6 Johnny Vaught, District 8 Danny Hardee,

Attest:

Patricia S. Hartley, Clerk to Council

First Reading: September 15, 2020 Second Reading: October 6, 2020 Third Reading: October 20, 2020

#### Rezoning Review Sheet



2020-08-005

6 - Crawford

Approval

Unanimous

Approval

2.76

CFA

**SF40** 

HC

CFA

Subject

Property

HC

Date Advertised:

8/13/2020

Date

Posted

8/13/2020

#

**Property Owners Notified** 

19

Date Notification Mailed: 8/13/2020

Report Date: 8/13/2020

BY:DJ

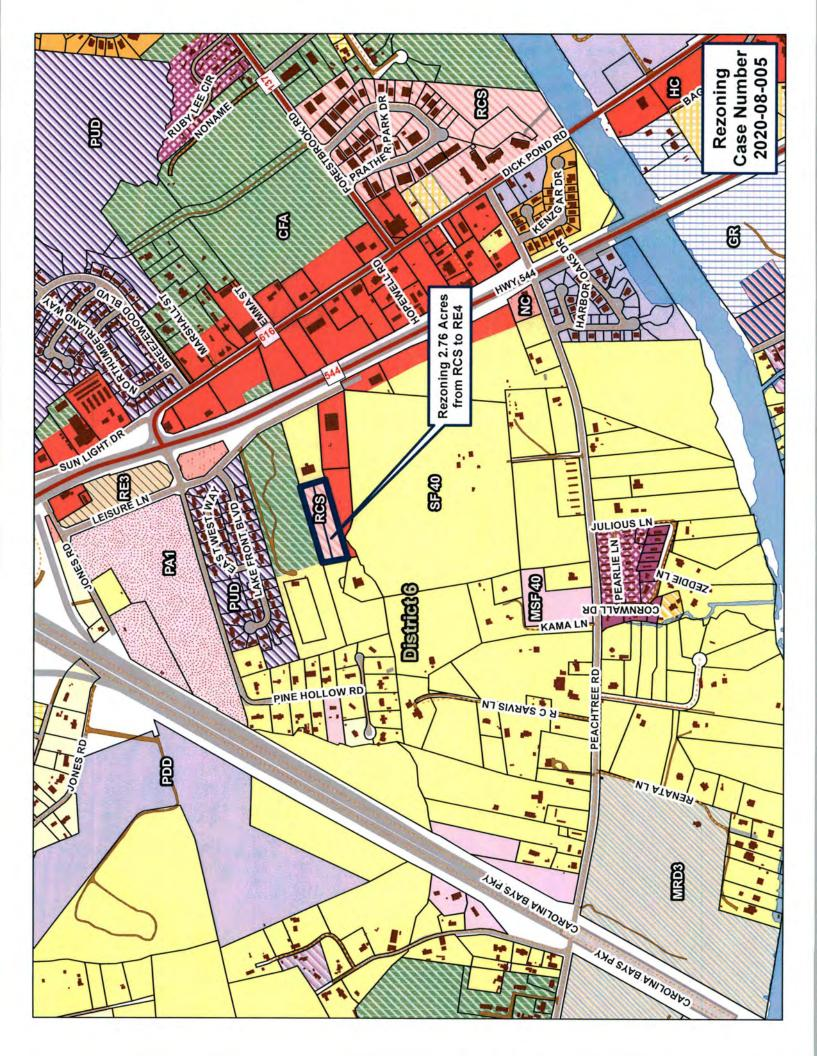
#### Applicant Jones & Jones Properties LLC (Energov # 050023) **Rezoning Request #** PIN # 44001040047 County Council District # Staff Recommendation Site Location Leisure Ln in Myrtle Beach PC Recommendation **Property Owner** Jones & Jones Properties LLC Contact Size (in acres) of Request ZONING DISTRICTS LOCATION INFORMATION ADJACENT PROPERTIES Flood and Wetland Current Zoning | RCS Information Х **SF40** (proposed FEMA maps) Public Health & Safety Proposed Zoning RE4 2.06 SF40 (EMS/fire) in miles Utilities None HC Proposed Use Outdoor Storage Character of the Area Residential & Commercial COMMENTS Comprehensive Plan District: Suburban Overlay/Area Plan: Discussion: The applicant has requested to rezone to the High Bulk Retail (RE4) zoning district to allow outdoor storage. Graves Pool & Spa is located on an adjacent parcel, this parcel would be utilized for outdoor storage of equipment and vehicles for Graves. In addition to the pool company other uses in the near vicinity include a church adjacent to this parcel, a near by auto repair business, and residences. Aerials indicate that the parcel is already being used for unpermitted outdoor storage. The parcel is located just outside of the Highway 544 overlay. Public Comment: 9/3/2020 There was no public input. Shannon Jones was present to address questions and concerns. TRANSPORTATION INFORMATION Daily Trips based on existing use 50/200 **Existing Road Conditions** State, Paved, Two-Lane / Max Daily Trips based on current zoning Projected Daily Trips based on proposed Rd, Station, SC 544, Station (239) 34,700 AADT use / Max Daily Trips based on proposed 50 / 500 Traffic AADT (2019) zoning) % Road Capacity 95-100% **Proposed Improvements**

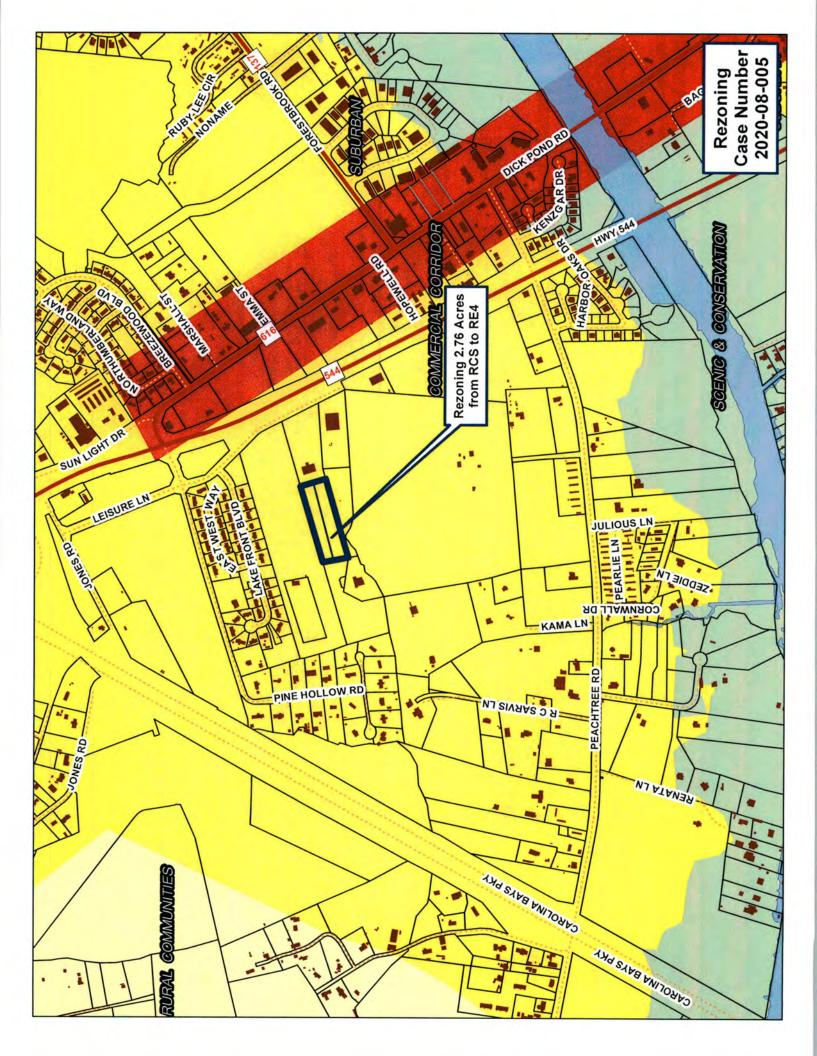
#### DIMENSIONAL STANDARDS

PROPERTY INFORMATION

11 Tesson	Requested	Current	Adjacent	Adjacent	Adjacent	Adjacent
	RE4	RCS	CFA Res / Comm	НС	SF40	
Min. Lot Size (in square feet)	21,780	10,000	21,780 / 43,560	10,000	40,000	
Front Setback (in feet)	60	60	25/60	50	50	
Side Setback (in feet)	10	10	10 / 25	10	20	
Corner Side Setback (in feet)	50	50	25/60	15	30	
Rear Setback (in feet)	50	15	25/60	15	30	
Bldg. Height (in feet)	36 per ½ ac not to exeed 120	65	35	120	35	

Setback Comments:







COUNTY OF HORRY

#### Ordinance 90-2020

#### STATE OF SOUTH CAROLINA

AN ORDINANCE TO APPROVE THE REQUEST TO AMEND THE OFFICIAL ZONING MAPS FOR HORRY COUNTY, SOUTH CAROLINA, SO AS TO REZONE PIN 40100000005 & 4010000006 FROM RESIDENTIAL (SF10) & HIGHWAY COMMERCIAL (HC) TO HIGH BULK RETAIL (RE4) & MULTI RESIDENTIAL THREE (MRD3)

WHEREAS, Ordinance Number 1-87 authorizes Horry County Council to periodically amend the Official Zoning Maps for Horry County; and,

WHEREAS, a request has been filed to amend the maps for the above mentioned parcel of land; and,

WHEREAS, Horry County Council finds that the present zoning is not appropriate for the above mentioned parcel(s) of land; and,

WHEREAS, Horry County Council finds that the request to rezone the property from Residential (SF10) & Highway Commercial (HC) to High Bulk Retail (RE4) & Multi-Residential Three (MRD3) is in compliance with the Comprehensive Plan and the good of the public welfare and is a reasonable request:

**NOW THEREFORE** by the power and authority granted to the Horry County Council by the Constitution of the State of South Carolina and the powers granted to the County by the General Assembly of the State, it is ordained and enacted that:

- <u>Amendment of Official Zoning Maps of Horry County:</u> Parcel(s) of land identified by PIN 40100000005 & 4010000006 and currently zoned Residential (SF10) & Highway Commercial (HC) is herewith rezoned to High Bulk Retail (RE4) & Multi-Residential Three (MRD3).
- 2) <u>Severability:</u> If a Section, Sub-section, or part of this Ordinance shall be deemed or found to conflict with a provision of South Carolina law, or other pre-emptive legal principle, then that Section, Sub-section or part of this Ordinance shall be deemed ineffective, but the remaining parts of this Ordinance shall remain in full force and effect.
- 3) <u>Conflict with Preceding Ordinances</u>: If a Section, Sub-section or provision of this Ordinance shall conflict with the provisions of a Section, Sub-section or part of a preceding Ordinance of Horry County, then the preceding Section, Sub-section or part shall be deemed repealed and no longer in effect.
- 4) Effective Date: This Ordinance shall become effective on Third Reading.

AND IT IS SO ORDAINED, ENACTED AND ORDERED this 20th day of October, 2020.

#### HORRY COUNTY COUNCIL

Johnny Gardner, Chairman

Harold G. Worley, District 1 Dennis DiSabato, District 3 Tyler Servant, District 5 Orton Bellamy, District 7 W. Paul Prince, District 9 Al Allen, District 11 Bill Howard, District 2 Gary Loftus, District 4 Cam Crawford, District 6 Johnny Vaught, District 8 Danny Hardee, District 10

Attest:

Patricia S. Hartley, Clerk to Council

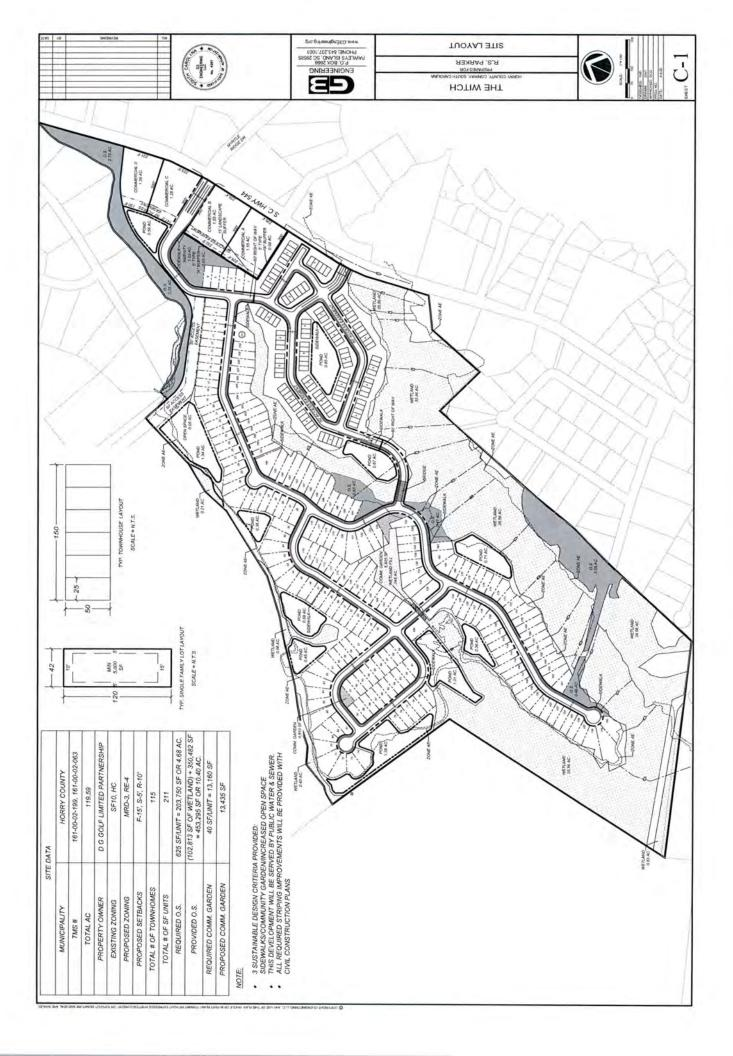
First Reading: September 15, 2020 Second Reading: October 6, 2020 Third Reading: October 20, 2020

#2020-08-004 G3 Engineering & Surveying, agent for DG Golf Limited Partnership

### Rezoning Review Sheet



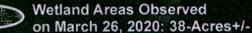
Applicant	G3 Engin	eering & Surveyir	ng (Energov # 050		Rezoni	ing Request #	2020-08-004		
PIN #	40100000	0005 & 40100000	006		(	County Cou	Incil District #	8 - Vaught	
Site Location	11.000 644	and the Advert	la Didas Dain Conur		Staff Reco	ommendation	Approval		
		across from Myrti	le Ridge Dr in Conwa	ау		PC Reco	ommendation	Approval 8:1	
Property Owner Contact		imited Partnersh	ip		S	ize (in acre	s) of Request	119.59	
ZONING DIS	TRICT	S	LOCATION	INFORMA				OPERTIES	
Current Zoning	SF10 & HC	;	Flood and Inf (proposed FEM	ormation Annu	lood Zone & rear (0.2%) al Chance I Hazard	CFA	SF20	нс	
Proposed Zoning	MRD3 & RE	4	Public Health (EMS/fire	& Safety e) in miles 0.68		CFA	Subjec Propert		
Dramoard Upo	Commercia Residential			Utilities Publ	c	SF20	SF10	RE3	
Proposed Use	Developme	ent	Character of	the Area Resi	dential & Con	nmercial			
OMMENTS									
Comprehensive Plan	District: S	Scenic & Conserv	ation and Suburban	Overlay/Area	Plan: Hwy	544 Overlay	,		
ecreational open spa present. The project is Design Modification w The surrounding area ubject to the requirem	ce, (2) a cor s requesting as approved is a mixture ments therein	corporate three su mmunity garden a a design modifica d on 9/3/2020 of residential and n.	ation to allow the use	ent criteria: (1) A se in open space e of a 50' private pment. The prop	Il residential . The propert access ease erty is locate	ots shall hav y has appro- ment within d within the	ximately 38 acr a major subdiv Hwy 544 Overl	ssive es of wetlands ision. The ay and is	
ecreational open span present. The project is Design Modification w The surrounding area subject to the requiren <b>Public Comment:</b> 9/3 poke in opposition of and schools. Felix Pitt	ce, (2) a cor s requesting vas approved is a mixture ments therein 3/2020 Eric S the request ts was present A T I O N	corporate three su mmunity garden a a design modifica d on 9/3/2020 of residential and n. Seiling, Michele P their concerns ent to address que I N F O R M A	Istainable developme and (3) 100% increas ation to allow the use d commercial develo Parker, Richard Johns were traffic, crime, p estions and concerns	ent criteria: (1) A se in open space e of a 50' private pment. The prop son, Billie Jo Re roperty value, st	Il residential I . The propert access ease erty is locate dell, Richard	ots shall have y has approximent within d within the Wojeck, Jos	ve active or pas ximately 38 acr a major subdiv Hwy 544 Overl seph Marchi, &	ssive es of wetlands ision. The ay and is Stasha Baker	
ecreational open spa oresent. The project is Design Modification w The surrounding area subject to the requiren <b>Public Comment:</b> 9/3 spoke in opposition of and schools. Felix Pitt	ce, (2) a cor s requesting vas approved is a mixture ments therein 3/2020 Eric S the request ts was prese A T I O N s based on	corporate three su mmunity garden a a design modifica d on 9/3/2020 of residential and n. Seiling, Michele P their concerns of the address que I N F O R M A existing use	Istainable developme and (3) 100% increas ation to allow the use d commercial develo Parker, Richard Johns were traffic, crime, p estions and concerns	ent criteria: (1) A se in open space e of a 50' private pment. The prop son, Billie Jo Re roperty value, st s.	Il residential I . The propert access ease erty is locate dell, Richard	ots shall have approximent within the Wojeck, Jos	ve active or pas ximately 38 acr a major subdiv Hwy 544 Overl seph Marchi, &	ssive es of wetlands ision. The ay and is Stasha Baker wildlife, density,	
ecreational open spa- resent. The project is Design Modification w The surrounding area ubject to the requiren Public Comment: 9/3 poke in opposition of ind schools. Felix Pitt RANSPORT Daily Trip:	ce, (2) a cor s requesting vas approved is a mixture ments therein 3/2020 Eric S the request is was prese A T I O N s based on based on cur rips based of	corporate three su mmunity garden a a design modifica d on 9/3/2020 of residential and n. Seiling, Michele P their concerns to ant to address que I N F O R M A existing use urrent zoning	Istainable development and (3) 100% increas ation to allow the use d commercial develo Parker, Richard Johns were traffic, crime, p estions and concerns T I O N	ent criteria: (1) A se in open space e of a 50' private pment. The prop son, Billie Jo Re roperty value, st s. Existing	Il residential I . The propert access ease erty is locate dell, Richard ormwater, dra	ots shall have y has approment within the Wojeck, Jos inage, flood	ve active or pas ximately 38 acr a major subdiv Hwy 544 Overl seph Marchi, & ding, wetlands,	ssive es of wetlands ision. The ay and is Stasha Baker wildlife, density, Four Lane	
ecreational open spa resent. The project is besign Modification w 'he surrounding area ubject to the requirer Public Comment: 9/3 poke in opposition of nd schools. Felix Pitt R A N S P O R T Daily Trips / Max Daily Trips b Projected Daily Tri use / Max Daily Tri	ce, (2) a cor s requesting vas approved is a mixture ments therein 3/2020 Eric S the request ts was prese A T I O N s based on cu rips based of	corporate three summunity garden a a design modifica d on 9/3/2020 of residential and n. Seiling, Michele P their concerns to ent to address que I N F O R M A existing use urrent zoning on proposed on proposed	Istainable developme and (3) 100% increas ation to allow the use d commercial develo Parker, Richard Johns were traffic, crime, p estions and concerns T I O N 500 / 4,000	ent criteria: (1) A se in open space e of a 50' private pment. The prop son, Billie Jo Re roperty value, st s. Existing	Il residential I The propert access ease erty is locate dell, Richard prmwater, dra Road Condit I, Station, AADT (2019	ots shall have y has approment within the Wojeck, Jos inage, flood	ve active or pas ximately 38 acr a major subdiv Hwy 544 Overl seph Marchi, & ding, wetlands, State, Paved, I SC 544, Statio 35,000 AADT	ssive es of wetlands ision. The ay and is Stasha Baker wildlife, density, Four Lane	
ecreational open spa present. The project is Design Modification w The surrounding area subject to the requiren Public Comment: 9/3 poke in opposition of and schools. Felix Pitt T R A N S P O R T Daily Trips / Max Daily Trips b Projected Daily Tri use / Max Daily Tri P	ce, (2) a cor s requesting vas approved is a mixture ments therein 3/2020 Eric S f the request ts was prese A T I O N s based on based on cu rips based of proposed Im	corporate three su munity garden a a design modifica d on 9/3/2020 of residential and n. Seiling, Michele P t. Their concerns ent to address que I N F O R M A existing use irrent zoning on proposed on proposed zoning)	Istainable developme and (3) 100% increas ation to allow the use d commercial develo Parker, Richard Johns were traffic, crime, p estions and concerns T I O N 500 / 4,000	ent criteria: (1) A se in open space e of a 50' private pment. The prop son, Billie Jo Re roperty value, st s. Existing	Il residential I The propert access ease erty is locate dell, Richard prmwater, dra Road Condit I, Station, AADT (2019	ots shall have y has approment within the Wojeck, Jos inage, flood	ve active or pas ximately 38 acr a major subdiv Hwy 544 Overl seph Marchi, & ding, wetlands, State, Paved, I SC 544, Statio 35,000 AADT	ssive es of wetlands ision. The ay and is Stasha Baker wildlife, density, Four Lane	
ecreational open spa resent. The project is besign Modification w he surrounding area ubject to the requiren rublic Comment: 9/3 poke in opposition of nd schools. Felix Pitt R A N S P O R T Daily Trips / Max Daily Trips b Projected Daily Tri use / Max Daily Tri	ce, (2) a cor s requesting vas approved is a mixture ments therein 3/2020 Eric S f the request ts was prese A T I O N s based on based on cu rips based of proposed Im	corporate three su munity garden a a design modifica d on 9/3/2020 of residential and n. Seiling, Michele P t. Their concerns ent to address que I N F O R M A existing use irrent zoning on proposed on proposed zoning)	Istainable developme and (3) 100% increas ation to allow the use d commercial develo Parker, Richard Johns were traffic, crime, p estions and concerns T I O N 500 / 4,000	ent criteria: (1) A se in open space e of a 50' private pment. The prop son, Billie Jo Re roperty value, st s. Existing Re Traffic % Ro Adjacent	Il residential I The propert access ease erty is locate dell, Richard prmwater, dra Road Condit I, Station, AADT (2019	ots shall have y has approment within the Wojeck, Jos inage, flood	ve active or pas ximately 38 acr a major subdiv Hwy 544 Overl seph Marchi, & ding, wetlands, State, Paved, I SC 544, Statio 35,000 AADT	ssive es of wetlands ision. The ay and is Stasha Baker wildlife, density, Four Lane	
ecreational open spa resent. The project is besign Modification w he surrounding area ubject to the requiren ublic Comment: 9/3 poke in opposition of nd schools. Felix Pitt R A N S P O R T Daily Trips / Max Daily Trips b Projected Daily Tri use / Max Daily Tri	ce, (2) a cor s requesting vas approved is a mixture ments therein 3/2020 Eric S f the request ts was prese A T I O N s based on based on cur rips based on cur rips based on cur rips based on cur rips based on cur	corporate three summunity garden a a design modifica d on 9/3/2020 of residential and n. Seiling, Michele P their concerns went to address que I N F O R M A existing use urrent zoning on proposed on proposed zoning) hprovements	Istainable development and (3) 100% increas ation to allow the use d commercial develo Parker, Richard Johns were traffic, crime, p estions and concerns T I O N 500 / 4,000	ent criteria: (1) A se in open space e of a 50' private pment. The prop son, Billie Jo Re roperty value, st s. Existing Re Traffic % Re	Il residential I The propert access ease erty is locate dell, Richard prmwater, dra Road Condit I, Station, AADT (2019 bad Capacity	ots shall have y has approment within the d within the Wojeck, Jos inage, flood	ve active or pas ximately 38 acr a major subdiv Hwy 544 Overl seph Marchi, & ding, wetlands, State, Paved, I SC 544, Statio 35,000 AADT 95-100%	ssive es of wetlands ision. The ay and is Stasha Baker wildlife, density, Four Lane n (241)	
ecreational open spa resent. The project is esign Modification w he surrounding area ubject to the requiren ublic Comment: 9/3 boke in opposition of nd schools. Felix Pitt R A N S P O R T Daily Trips / Max Daily Trips b Projected Daily Tr use / Max Daily Tr P I M E N S I O N A	ce, (2) a cor s requesting vas approved is a mixture ments therein 3/2020 Eric S the request ts was prese A T I O N s based on cased on cur rips based on croposed Im A L S T A	corporate three summunity garden a a design modifica d on 9/3/2020 of residential and n. Seiling, Michele P their concerns went to address que I N F O R M A existing use urrent zoning on proposed on proposed zoning) N D A R D S Requested	Istainable development and (3) 100% increas ation to allow the use d commercial develo Parker, Richard Johns were traffic, crime, p estions and concerns T I O N 500 / 4,000 4,400 / 4,400	ent criteria: (1) A se in open space e of a 50' private pment. The prop son, Billie Jo Re roperty value, st s. Existing Re Traffic % Re Adjacent CFA	I residential I The propert access ease erty is locate dell, Richard ornwater, dra Road Condit A, Station, AADT (2019 bad Capacity Adjac	ots shall have y has approment within the within the Wojeck, Jos inage, flood	ve active or pas ximately 38 acr a major subdiv Hwy 544 Overl seph Marchi, & ding, wetlands, State, Paved, I SC 544, Statio 35,000 AADT 95-100% Adjacent	ssive es of wetlands ision. The ay and is Stasha Baker wildlife, density, Four Lane n (241) Adjacent	
ecreational open spa resent. The project is lesign Modification w he surrounding area ubject to the requirer ublic Comment: 9/3 poke in opposition of nd schools. Felix Pitt R A N S P O R T Daily Trips / Max Daily Trips b Projected Daily Tr use / Max Daily Tr P O I M E N S I O N A	ce, (2) a cor s requesting vas approved is a mixture ments therein 3/2020 Eric S the request ts was prese A T I O N s based on cur rips based on cur rips on	corporate three summunity garden a a design modifica d on 9/3/2020 of residential and n. Seiling, Michele P Their concerns went to address que I N F O R M A existing use urrent zoning on proposed on proposed zoning) N D A R D S Requested MRD3   RE4	Istainable development and (3) 100% increas ation to allow the use d commercial develo Parker, Richard Johns were traffic, crime, p estions and concerns T I O N 500 / 4,000 4,400 / 4,400	ent criteria: (1) A se in open space e of a 50' private pment. The prop son, Billie Jo Re roperty value, st s. Existing Re Traffic % Ro Adjacent CFA Res / Comm	I residential I The propert access ease erty is locate dell, Richard ornwater, dra Road Condit A, Station, AADT (2019 bad Capacity Adjac	ots shall have y has approment within the within the Wojeck, Jos inage, flood	ve active or pas ximately 38 acr a major subdiv Hwy 544 Overl seph Marchi, & ding, wetlands, State, Paved, I SC 544, Statio 35,000 AADT 95-100% Adjacent RCS	ssive es of wetlands ision. The ay and is Stasha Baker wildlife, density, Four Lane n (241) Adjacent RE3	
ecreational open sparesent. The project is besign Modification whe surrounding area ubject to the requiren public Comment: 9/3 poke in opposition of nd schools. Felix Pitt R A N S P O R T Daily Trips / Max Daily Trips Projected Daily Tri use / Max Daily Tri P O I M E N S I O N A	ce, (2) a cor s requesting vas approved is a mixture ments therein 3/2020 Eric S f the request is was prese A T I O N s based on cased on cu rips based on cu rips based on L S T A are feet) at)	corporate three summunity garden a a design modifica d on 9/3/2020 of residential and n. Seiling, Michele P t. Their concerns ent to address que I N F O R M A existing use urrent zoning on proposed on proposed zoning) N D A R D S Requested MRD3   RE4 5,000   21,780	Istainable development and (3) 100% increas ation to allow the use of commercial develo Parker, Richard Johns were traffic, crime, p estions and concerns <b>T I O N</b> 500 / 4,000 4,400 / 4,400 6,400 / 4,400 6,510   HC 10,000	ent criteria: (1) A se in open space e of a 50' private pment. The prop son, Billie Jo Re roperty value, st s. Existing Re Traffic % Ro Adjacent CFA Res / Comm 21,780 / 43,560	I residential I The propert access ease erty is locate dell, Richard ornwater, dra Road Condit I, Station, AADT (2019 ad Capacity Adjac SF2 ) 20,00	ots shall have y has approment within the within the Wojeck, Jos inage, flood	ve active or pas ximately 38 acr a major subdiv Hwy 544 Overl seph Marchi, & ding, wetlands, State, Paved, I SC 544, Statio 35,000 AADT 95-100% Adjacent RCS	ssive es of wetlands ision. The ay and is Stasha Baker wildlife, density, Four Lane n (241) Adjacent RE3 10,000	
ecreational open span present. The project is Design Modification w The surrounding area subject to the requiren Public Comment: 9/3 poke in opposition of and schools. Felix Pitt TRANSPORT Daily Trips / Max Daily Trips b Projected Daily Tr use / Max Daily Tr P DIMENSIONA Min. Lot Size (in squat Front Setback (in feet)	ce, (2) a cor s requesting vas approved is a mixture ments therein 3/2020 Eric S f the request ts was prese A T I O N s based on cur rips based on cased on cur rips based on cur rips based on cur rips based on cur s ta t S T A are feet)	corporate three summunity garden a a design modification 9/3/2020 of residential and n. Seiling, Michele P their concerns to ent to address que I N F O R M A existing use trrent zoning on proposed on proposed zoning) N D A R D S Requested MRD3   RE4 5,000   21,780 15   60	Istainable development and (3) 100% increas ation to allow the use d commercial develo Parker, Richard Johns were traffic, crime, p estions and concerns <b>T I O N</b> 500 / 4,000 4,400 / 4,400 4,400 / 4,400 5F10   HC 10,000 25   50	ent criteria: (1) A se in open space e of a 50' private pment. The prop son, Billie Jo Re roperty value, st s. Existing Craffic % Ro Adjacent CFA Res / Comm 21,780 / 43,560	Il residential I The propert access ease erty is locate dell, Richard prmwater, dra Road Condit I, Station, AADT (2019 ad Capacity Adjac SF2 20,00 40	ots shall have y has approment within the Wojeck, Jos inage, flood	ve active or pas ximately 38 acr a major subdiv Hwy 544 Overl seph Marchi, & ding, wetlands, State, Paved, I SC 544, Statio 35,000 AADT 95-100% Adjacent RCS 10,000	ssive es of wetlands ision. The ay and is Stasha Baker wildlife, density, Four Lane n (241) Adjacent RE3 10,000 60	
ecreational open spa oresent. The project is Design Modification w The surrounding area subject to the requiren Public Comment: 9/3 spoke in opposition of and schools. Felix Pitt T R A N S P O R T Daily Trips / Max Daily Trips b Projected Daily Tr use / Max Daily Tr P D I M E N S I O N A	ce, (2) a cor s requesting vas approved is a mixture ments therein 3/2020 Eric S the request ts was prese A T I O N s based on cur rips based on cur rips based on cur rips based on cur rips based on cur rips based on cur s are feet) at (in feet)	corporate three summunity garden a a design modification 9/3/2020 of residential and n. Seiling, Michele P their concerns were into address que I N F O R M A existing use urrent zoning on proposed on proposed zoning) N D A R D S Requested MRD3   RE4 5,000   21,780 15   60 5   10	Istainable development and (3) 100% increases ation to allow the use of commercial develoe Parker, Richard Johns were traffic, crime, p estions and concerns T I O N 500 / 4,000 4,400 / 4,400 4,400 / 4,400 55   50 10   10 25   50 10   10 15   15 15   15	ent criteria: (1) A se in open space e of a 50' private pment. The prop son, Billie Jo Re roperty value, st s. Existing CFA Res / Comm 21,780 / 43,560 10 / 25	I residential I The propert access ease erty is locate dell, Richard primwater, dra Road Condit I, Station, AADT (2019 bad Capacity Adjac SF2 ) 20,00 40 15	ots shall have y has approment within the Wojeck, Jos inage, flood	ve active or pas ximately 38 acr a major subdiv Hwy 544 Overl seph Marchi, & ding, wetlands, State, Paved, I SC 544, Statio 35,000 AADT 95-100% Adjacent RCS 10,000 60	ssive es of wetlands ision. The ay and is Stasha Baker wildlife, density, Four Lane n (241) Adjacent RE3 10,000 60 10	



# LEGEND



Subject Property: 120 Acres+/-



The wetland areas, non-wetland areas, RPW, and NRPW depicted on this sketch have not been verified by the United States Army Corps of Engineers (USACE) and are subject to change. Our findings have been developed in accordance with generally accepted standards of practice of the USACE. No other warranty is expressed or implied. The client recognizes that the USACE is the sole authority responsible for certifying the presence or absence of jurisdictional and non-jurisdictional wetlands, and that future changes in their regulations/guidelines may affect the findings represented in this sketch. The wetlands depicted on this sketch have NOT been delineated in the field or surveyed by a P.L.S. Please note that a final Jurisdictional Determination (JD) Letter should be obtained from the USACE prior to any land disturbing activities taking place on the property.

EXHIBIT DISCLAIMER: PLEASE NOTE THIS EXHIBIT IS FOR INFORMATIONAL PURPOSES ONLY. IT IS NOT MEANT FOR DESIGN, LEGAL, OR ANY OTHER VSES. THERE ARE NO GUARANTEES REGARDING ACCURACY. S&ME, INC. ASSUMES NO RESPONSIBILITY FOR ANY DECISION MADE OR ANY ACTIONS TAKEN BY THE USER BASED UPON THIS EXHIBIT.

Project No:	4263-20-045
Source:	ESRI
Source Date:	2018
Date:	March 2020

Wetland Approximation Exhibit The Witch Golf Links Tract Conway, Horry County, SC

500

250

0

404F Logging Road

1,000

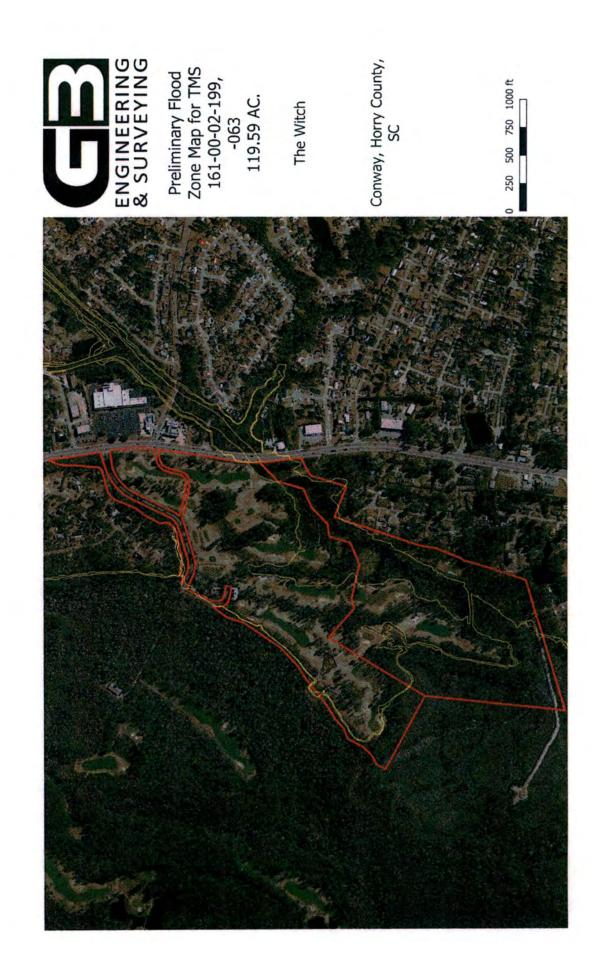
Source: Earl, DigitalGlobe, GooEye, Eartheter Geographics, CAESAhitus IS, USDA, NSGS, AaroGRD, 13N, and the GIS Usar Continuity

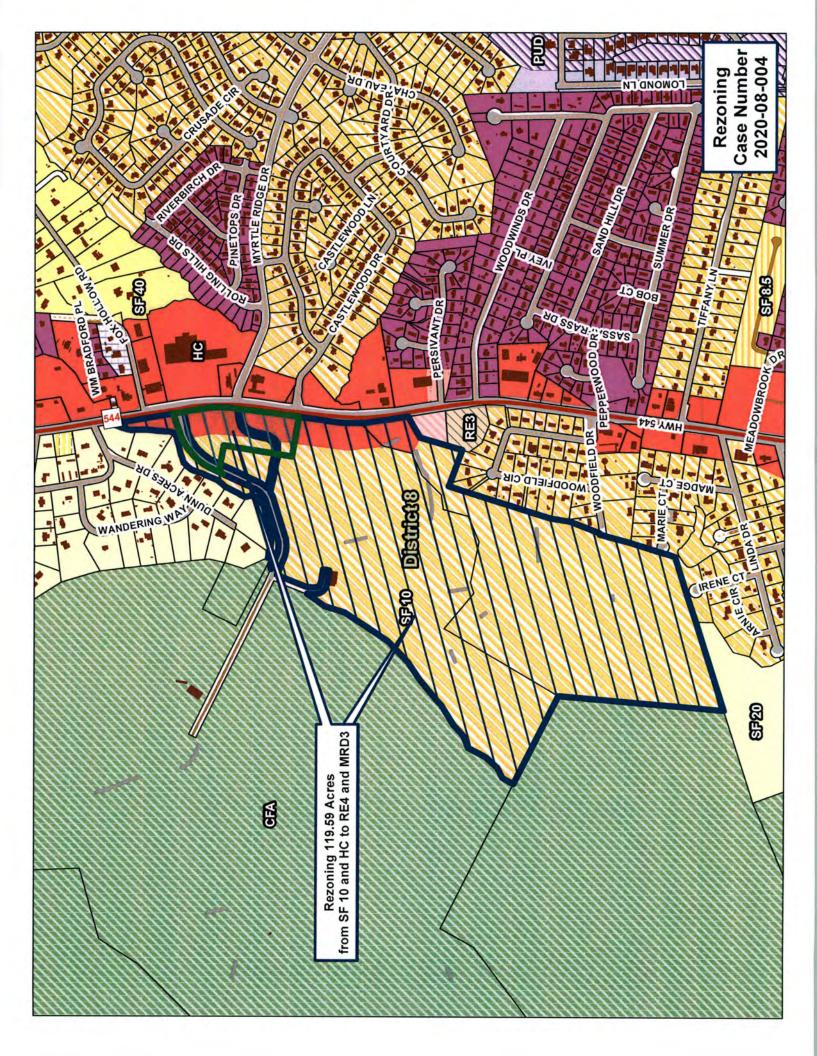
	1,500		Feet
4			Exhibit No.
		Č.	•
1			3

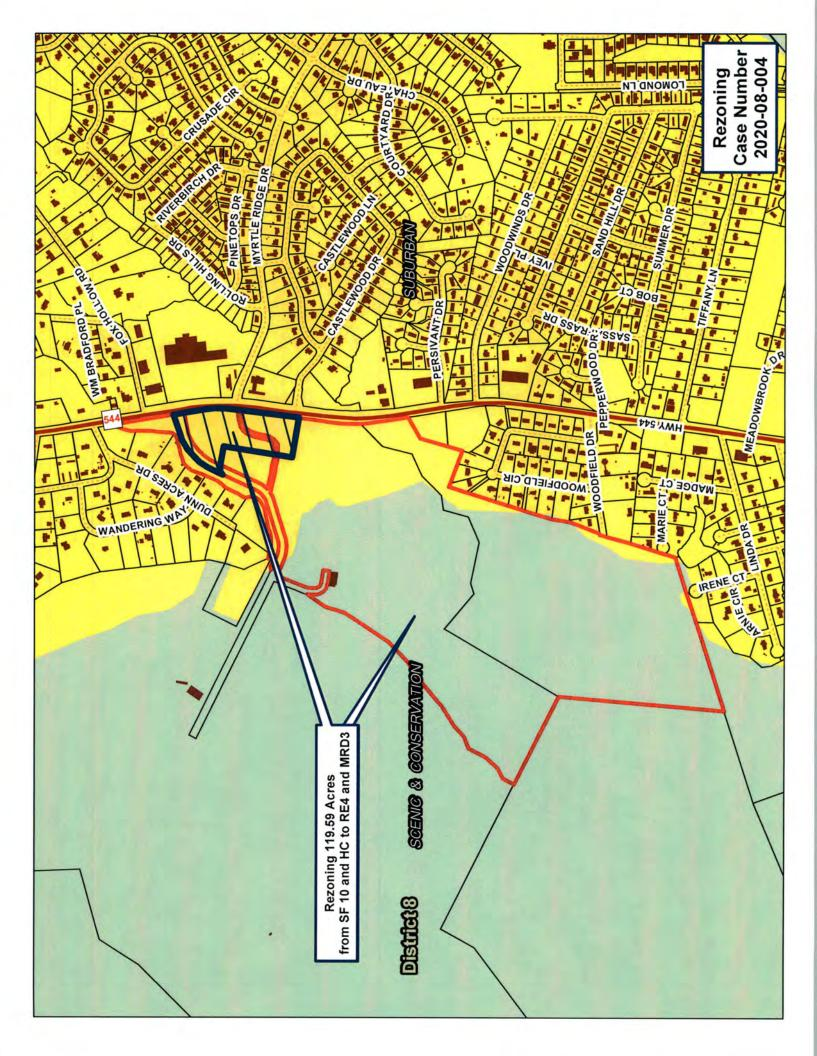
2 000

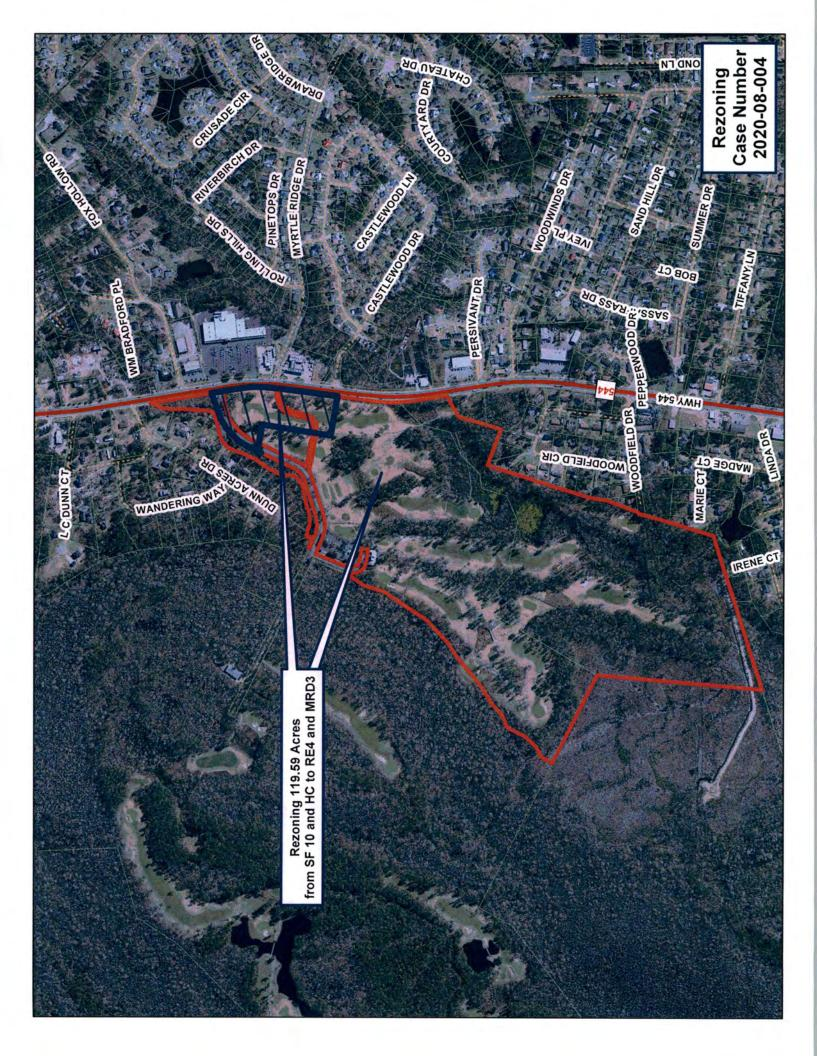
1 500

Highway 54.











#### Ordinance 76-2020

### STATE OF SOUTH CAROLINA

AN ORDINANCE TO APPROVE THE REQUEST TO AMEND THE OFFICIAL ZONING MAPS FOR HORRY COUNTY, SOUTH CAROLINA, SO AS TO REZONE PIN 45703030020 FROM RESIDENTIAL (MSF10) TO MANUFACTURED AGRICULTURAL RANCHETTES (AG7)

WHEREAS, Ordinance Number 1-87 authorizes Horry County Council to periodically amend the Official Zoning Maps for Horry County; and,

WHEREAS, a request has been filed to amend the maps for the above mentioned parcel of land; and,

1

)

)

WHEREAS, Horry County Council finds that the present zoning is not appropriate for the above mentioned parcel(s) of land; and,

WHEREAS, Horry County Council finds that the request to rezone the property from Residential (MSF10) to Manufactured Agricultural Ranchettes (AG7) is in compliance with the Comprehensive Plan and the good of the public welfare and is a reasonable request:

**NOW THEREFORE** by the power and authority granted to the Horry County Council by the Constitution of the State of South Carolina and the powers granted to the County by the General Assembly of the State, it is ordained and enacted that:

- <u>Amendment of Official Zoning Maps of Horry County:</u> Parcel(s) of land identified by PIN 45703030020 and currently zoned Residential (MSF10) is herewith rezoned to Manufactured Agricultural Ranchettes (AG7).
- 2) <u>Severability:</u> If a Section, Sub-section, or part of this Ordinance shall be deemed or found to conflict with a provision of South Carolina law, or other pre-emptive legal principle, then that Section, Sub-section or part of this Ordinance shall be deemed ineffective, but the remaining parts of this Ordinance shall remain in full force and effect.
- 3) <u>Conflict with Preceding Ordinances</u>: If a Section, Sub-section or provision of this Ordinance shall conflict with the provisions of a Section, Sub-section or part of a preceding Ordinance of Horry County, then the preceding Section, Sub-section or part shall be deemed repealed and no longer in effect.
- 4) Effective Date: This Ordinance shall become effective on Third Reading.
- AND IT IS SO ORDAINED, ENACTED AND ORDERED this\_\_\_\_

\_day of \_\_\_\_\_, 2020.

### HORRY COUNTY COUNCIL

Johnny Gardner, Chairman

Harold G. Worley, District 1 Dennis DiSabato, District 3 Tyler Servant, District 5 Orton Bellamy, District 7 W. Paul Prince, District 9 Al Allen, District 11 Bill Howard, District 2 Gary Loftus, District 4 Cam Crawford, District 6 Johnny Vaught, District 8 Danny Hardee, District 10

Attest:

Patricia S. Hartley, Clerk to Council



#### PROPERTY INFORMATION

Applicant	Kevin L Hackett (En	ergov # 049734)		Rezoning	Request #	ORD 76-2020 2020-07-010	
PIN #	45703030020			County Counci	I District #	4 - Loftus	
Site Location	Circle Lp in Myttle Bea	Circle Ln in Myrtle Beach			Staff Recommendation		
Property Owner				PC Recom	Approval 7:2		
Contact				Size (in acres)	of Request	3	
ZONING DIS	TRICTS	LOCATION INFOR	MATION	ADJACE	NT PRO	PERTIES	
Current Zoning	MSF10	Flood and Wetland Information (proposed FEMA maps)	x	MSF10	MSF10	CFA	
Proposed Zoning	AG7	Public Health & Safety (EMS/fire) in miles	2.5	MSF10	Subject Property		
Proposed Use	Allow for horse with	Utilities	Septic	MSF10	MSF10	MSF10	
Proposed Use	existing residence	Character of the Area	Residential				
OMMENTS							
comprehensive Plan	n District: Suburban/Sce	nic & Conservation Overlag	/Area Plan: B	urgess Community	Area Plan		
10,000 square foot lot along Circle Lane whi already built upon the he care for animals li	ts and the long narrow shi ch is an unpaved local ro- upland portion of the pro ke horses. Several condit elated facilities to minimize	one an existing residential property ape of the lot will likely limit further ad. A majority of the parcel remain perty. The Manufactured Agricultur ions will apply if a horse is kept on e impacts on surrounding parcels.	development. A s as forested we ral Ranchettes I the property inc	access to Hwy 707 etland with a home District (AG7) allow cluding a minimum	from the sub and associa s for persona lot size of 1.	ject parcel is ted structures al farming and 5 acres and	

### COMMENTS

Comprehensive Plan District: Suburban/Scenic & Conservation	Overlay/Area Plan: Burgess Community Area Plan
---	--

The subject parcel is located within the radius of an identified Neighborhood Activity Center and the property is designated for future land use as partially suburban and Scenic & Conservation.

35

Date Notification Mailed: 7/16/2020

Report Date: 7/16/2020

BY 2

8/18/2020 County Council remanded to Planning Commission for reconsideration. 8/6/2020 Staff & Planning Commission (8:1) recommended disapproval.

Public Comment: 8/6/2020 Bob Ziegler, Kevin Knox, Darlene Dukes, & Cephus Deas spoke in opposition to the request. Their concerns were land value, odor, disruption to area, ability to sell their property, and safety. Kevin Hackett was present to address questions and concerns 10/1/2020 Bob Ziegler (Greater Burgess Community Assoc.) spoke in opposition. They were concerned with horses, horse security/safety, and spot zoning. Mike Krokowski, Kent Piplinski, and Patricia \_\_\_\_ spoke in support of the Request.

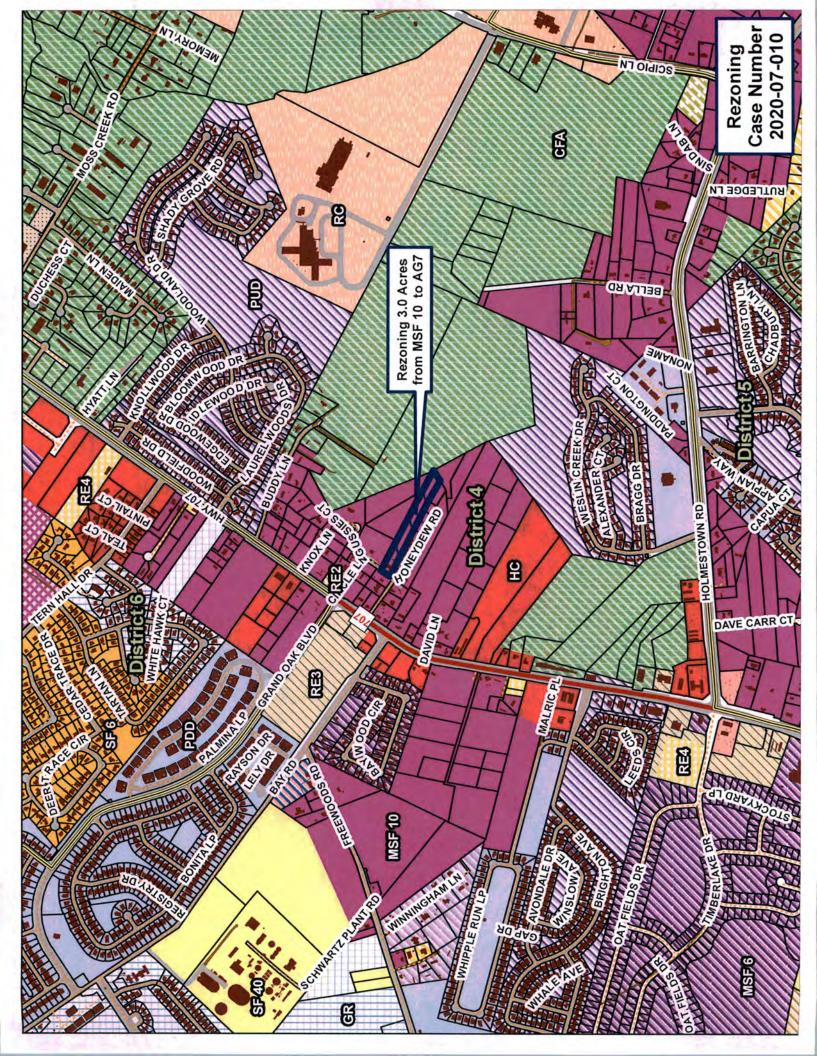
### TRANSPORTATION INFORMATION

Daily Trips based on existing use Max Daily Trips based on current zoning	8 / 96	Existing Road Conditions	County, Unpaved
Projected Daily Trips based on proposed use / Max Daily Trips based on proposed zoning)	16 / 16	Rd, Station, Traffic AADT (2019) % Road Capacity	SC 707, Station (247) 23,800 AADT 65-70%
Proposed Improvements	1.		

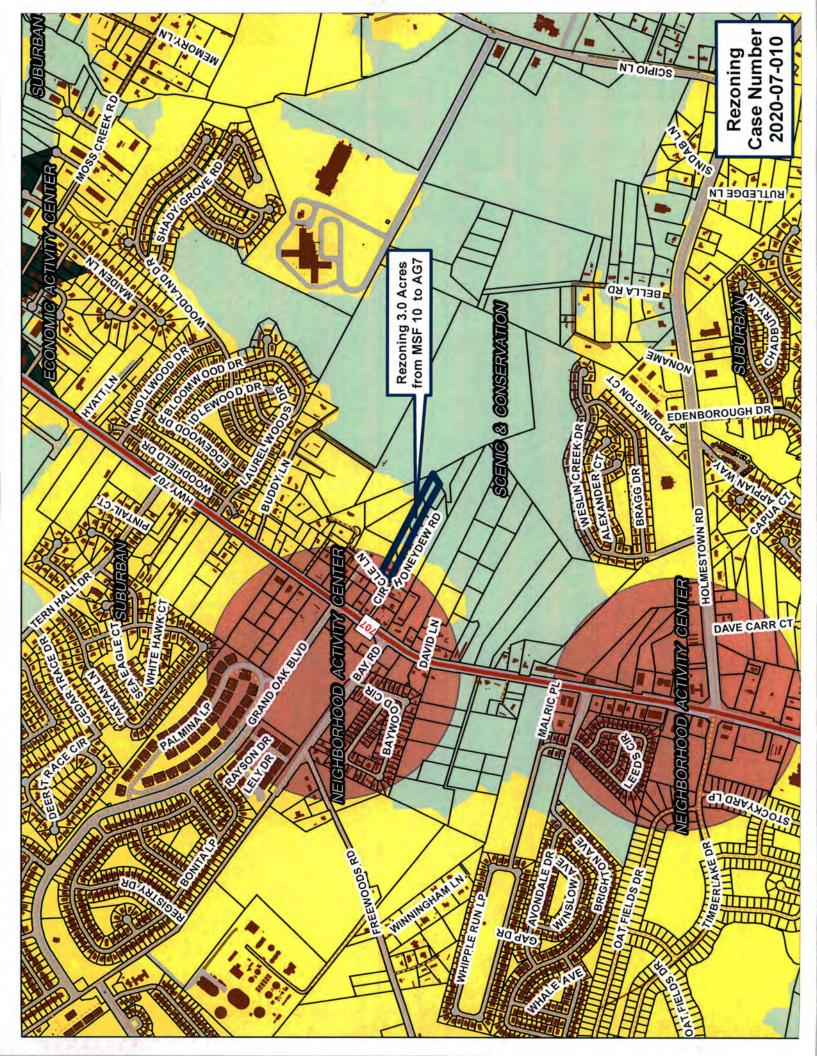
#### DIMENSIONAL STANDARDS

11283	Requested	Current	Adjacent	Adjacent	Adjacent	Adjacent
	AG7 Res / Stables, shelters, manure piles, pits or bins	MSF10	MSF10	CFA res/comm		
Min. Lot Size (in square feet)	1.5 ac	10,000	10,000	21,780 / 43,560		
Front Setback (in feet)	25/60	25	25	25/60		
Side Setback (in feet)	10 / 25	10	10	10 / 25		
Corner Side Setback (in feet)	15 / 37.5	15	15	15/37.5		
Rear Setback (in feet)	15/40	15	15	15/40		

		 	and the second se
etback Comments:			







#### Ordinance 97-2020

### STATE OF SOUTH CAROLINA

AN ORDINANCE TO APPROVE THE REQUEST TO AMEND THE OFFICIAL ZONING MAPS FOR HORRY COUNTY, SOUTH CAROLINA, SO AS TO REZONE PIN 30510040003 FROM PLANNED DEVELOPMENT DISTRICT (PDD) TO MULTI-RESIDENTIAL THREE (MRD3)

WHEREAS, Ordinance Number 1-87 authorizes Horry County Council to periodically amend the Official Zoning Maps for Horry County; and,

WHEREAS, a request has been filed to amend the maps for the above mentioned parcel of land; and,

WHEREAS, Horry County Council finds that the present zoning is not appropriate for the above mentioned parcel(s) of land; and,

WHEREAS, Horry County Council finds that the request to rezone the property from Planned Development District (PDD) to Multi-Residential Three (MRD3) is in compliance with the Comprehensive Plan and the good of the public welfare and is a reasonable request:

**NOW THEREFORE** by the power and authority granted to the Horry County Council by the Constitution of the State of South Carolina and the powers granted to the County by the General Assembly of the State, it is ordained and enacted that:

- <u>Amendment of Official Zoning Maps of Horry County:</u> Parcel(s) of land identified by PIN 30510040003 and currently zoned Planned Development District (PDD) is herewith rezoned to Multi-Residential Three (MRD3).
- 2) <u>Severability:</u> If a Section, Sub-section, or part of this Ordinance shall be deemed or found to conflict with a provision of South Carolina law, or other pre-emptive legal principle, then that Section, Sub-section or part of this Ordinance shall be deemed ineffective, but the remaining parts of this Ordinance shall remain in full force and effect.
- <u>Conflict with Preceding Ordinances</u>: If a Section, Sub-section or provision of this Ordinance shall conflict with the provisions of a Section, Sub-section or part of a preceding Ordinance of Horry County, then the preceding Section, Sub-section or part shall be deemed repealed and no longer in effect.
- 4) Effective Date: This Ordinance shall become effective on Third Reading.

### AND IT IS SO ORDAINED, ENACTED AND ORDERED this\_\_\_\_

day of , 2020.

### HORRY COUNTY COUNCIL

Johnny Gardner, Chairman

Harold G. Worley, District 1 Dennis DiSabato, District 3 Tyler Servant, District 5 Orton Bellamy, District 7 W. Paul Prince, District 9 Al Allen, District 11 Bill Howard, District 2 Gary Loftus, District 4 Cam Crawford, District 6 Johnny Vaught, District 8 Danny Hardee, District 10

Attest:

Patricia S. Hartley, Clerk to Council



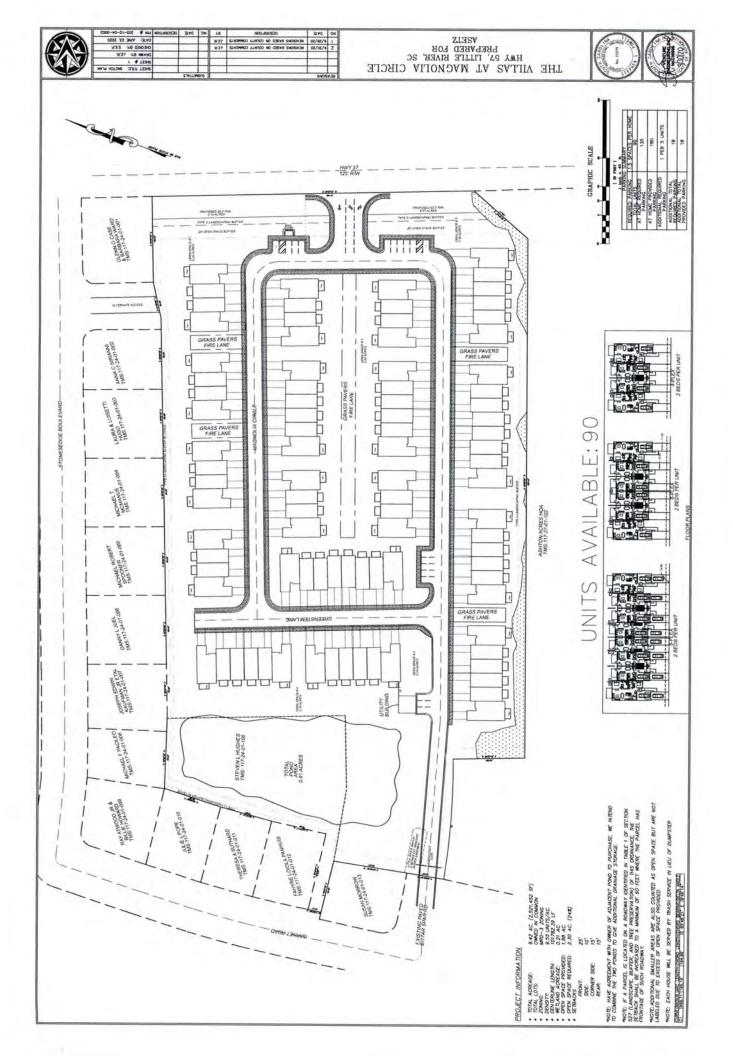
rippiloui	t Venture Engineerin	ng Inc (Energov # 050331)		Rezonir	ng Request #	2020-09-007	
PIN	# 30510040003			County Cour	ncil District #	1 - Worley	
Site Locatio	n Hwy 57 near Stone	Edge Blyd in Little River	lge Blvd in Little River			Approval	
						Unanimous	
Property Owne Contac						Approval	
				Size (in acres	b) of Request	9.41	
ONING DIS	TRICTS	LOCATION INFO	RMATION	ADJACI	ENT PRO	PERTIES	
Current Zoning	PDD	Flood and Wetlan Informatio (proposed FEMA map	n Zone X	MSF 6	MSF 6	CFA	
Proposed Zoning	MRD3	Public Health & Safe (EMS/fire) in mile		MSF 6	Subject Property	CFA	
Proposed Use	Townhomes	Utilitie	es Public	MSF 6	MSF 6/CFA	CFA	
		Character of the Are	a Mobile resider	ential, transitional area			
OMMENTS							
omprehensive Pla	an District: Suburban	Ove	rlay/Area Plan:				
nits/acre. The prop ixed use. The PDI ngle family detache	erty was zoned PDD in D had specific languaged community via Bitta	rezone from PDD to MRD3 to deve n 2008 (Ord. 133-08) for the develo e and the conceptual plan clearly la r Spar Road and Stones Edge Boul erty by deed 2843/1462.	pment of 58 cond beled connectivity evard. A perpetua	ominium units and / to the adjacent r al, non-exclusive o	d 43,350 sf of c neighborhood (S easement to the	ommercial Stones Edge), a	

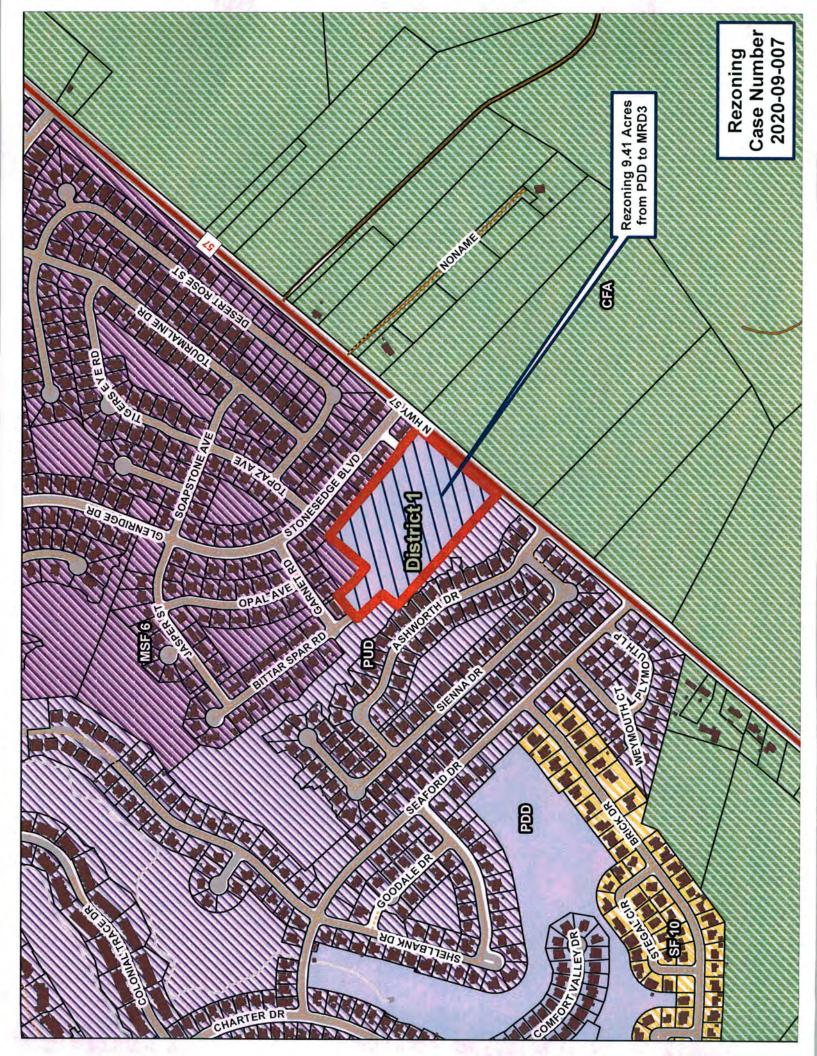
The intent of MRD is to encourage "the design of a more complete and sustainable environment...through the application of imaginative approaches to community design".

Public Comment: 10/1/2020 Norma Scardina, Susan Morrow, Judy Wydycke, and Rich Baruch spoke in opposition to this request. They were concerned with access, buffer, flooding, traffic, and density. Steve Powell addressed questions and concerns.

Daily Trips based on existing use / Max Daily Trips based on current zoning		0/224	0/224 Existing Road Conditions		State, Paved, Two Lane	
Projected Daily Trips based on use / Max Daily Trips based on the set of the		540/540	Traffic A	Station, AADT (2019) d Capacity	5-57, Station (449) 14,900 AADT 90-95%	
Proposed Im	provements					
DIMENSIONAL STAN	DARDS					
11000	Requeste	d Current	Adjacent	Adjacent	Adjacent	Adjacent
ATTOM STATE	MRD3	PDD	MSF 6 (sf / dup)	CFA (res / com)		
Min. Lot Size (in square feet)	0.75 ac	NA	6,000 / 8,000	21,780 / 43,560		
Front Setback (in feet)	25	60	20	25 / 60		1
Side Setback (in feet)	10	25	10	10 / 25		
Corner Side Setback (in feet)	15	25	10	15'/37.5		
Rear Setback (in feet)	15	25	15	15/40		
Bldg. Height (in feet)	40	35	35	35		1

Votification Mailed: 9/10/2020 Report Date: 9/10/2020 BY: JPD





#### Ordinance 98-2020

### STATE OF SOUTH CAROLINA

AN ORDINANCE TO APPROVE THE REQUEST TO AMEND THE OFFICIAL ZONING MAPS FOR HORRY COUNTY, SOUTH CAROLINA, SO AS TO REZONE PIN 4280000004 & 42800000022 FROM PLANNED UNIT DEVELOPMENT (PUD) & MULTI-RESIDENTIAL THREE (MRD3) TO PLANNED UNIT DEVELOPMENT (PUD) & MULTI-RESIDENTIAL THREE (MRD3)

WHEREAS, Ordinance Number 1-87 authorizes Horry County Council to periodically amend the Official Zoning Maps for Horry County; and,

WHEREAS, a request has been filed to amend the maps for the above mentioned parcel of land; and,

)

WHEREAS, Horry County Council finds that the present zoning is not appropriate for the above mentioned parcel(s) of land; and,

WHEREAS, Horry County Council finds that the request to rezone the property from Planned Unit Development (PUD) & Multi-Residential Three (MRD3) to Planned Unit Development (PUD) & Multi-Residential Three (MRD3) is in compliance with the Comprehensive Plan and the good of the public welfare and is a reasonable request:

**NOW THEREFORE** by the power and authority granted to the Horry County Council by the Constitution of the State of South Carolina and the powers granted to the County by the General Assembly of the State, it is ordained and enacted that:

- <u>Amendment of Official Zoning Maps of Horry County:</u> Parcel(s) of land identified by PIN 42800000004 & 42800000022 and currently zoned Planned Unit Development (PUD) & Multi-Residential Three (MRD3) is herewith rezoned to Planned Unit Development (PUD) & Multi-Residential Three (MRD3).
- 2) <u>Severability</u>: If a Section, Sub-section, or part of this Ordinance shall be deemed or found to conflict with a provision of South Carolina law, or other pre-emptive legal principle, then that Section, Sub-section or part of this Ordinance shall be deemed ineffective, but the remaining parts of this Ordinance shall remain in full force and effect.
- 3) <u>Conflict with Preceding Ordinances</u>: If a Section, Sub-section or provision of this Ordinance shall conflict with the provisions of a Section, Sub-section or part of a preceding Ordinance of Horry County, then the preceding Section, Sub-section or part shall be deemed repealed and no longer in effect.
- 4) Effective Date: This Ordinance shall become effective on Third Reading.

AND IT IS SO ORDAINED, ENACTED AND ORDERED this \_\_\_\_\_ day of \_\_\_\_\_, 2020.

### HORRY COUNTY COUNCIL

Johnny Gardner, Chairman

Harold G. Worley, District 1 Dennis DiSabato, District 3 Tyler Servant, District 5 Orton Bellamy, District 7 W. Paul Prince, District 9 Al Allen, District 11 Bill Howard, District 2 Gary Loftus, District 4 Cam Crawford, District 6 Johnny Vaught, District 8 Danny Hardee, District 10

Attest:

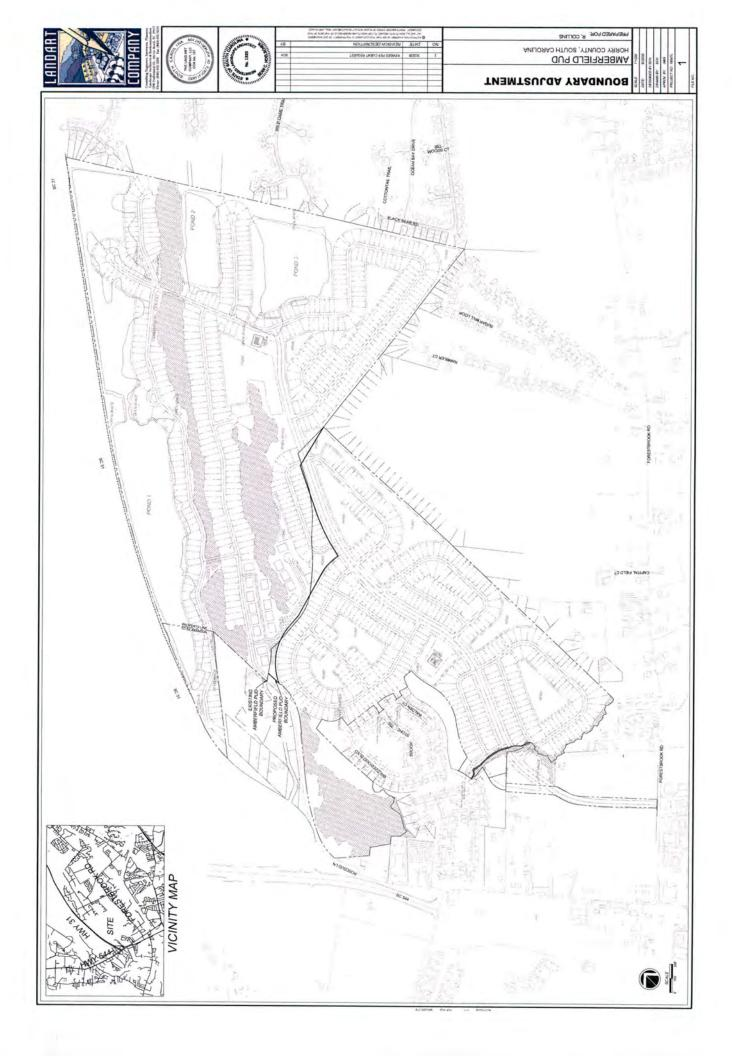
Patricia S. Hartley, Clerk to Council

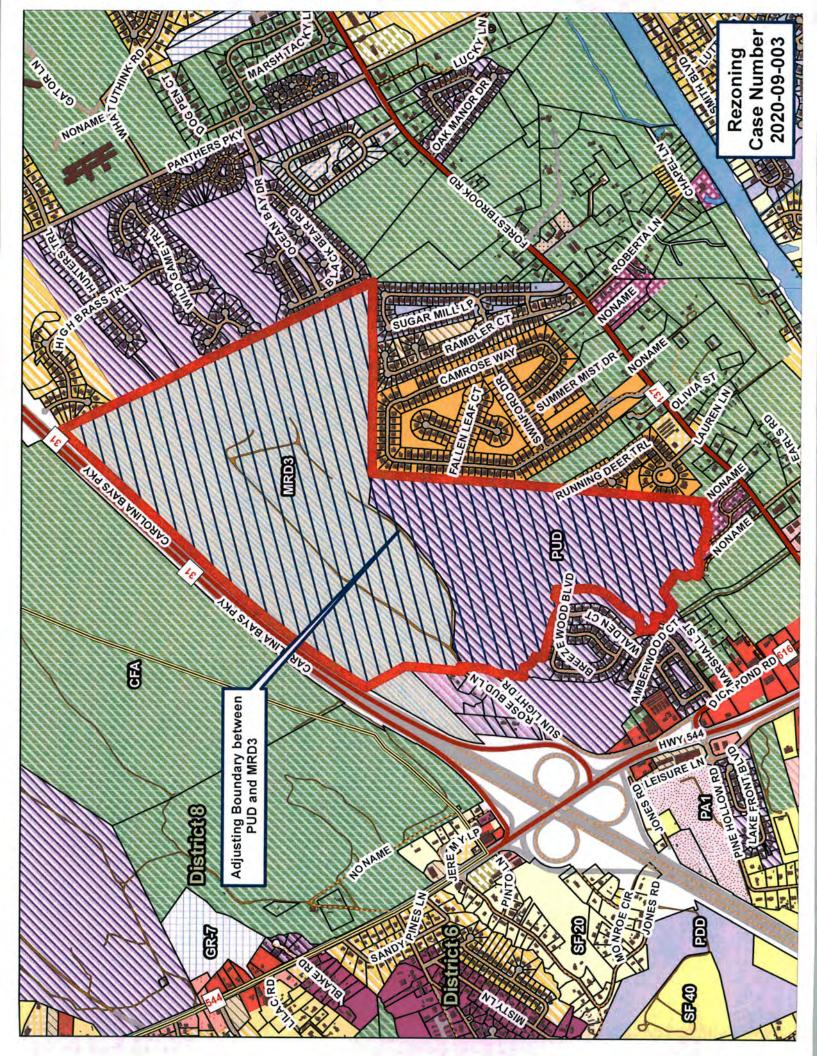
First Reading: October 20, 2020 Second Reading: Third Reading:

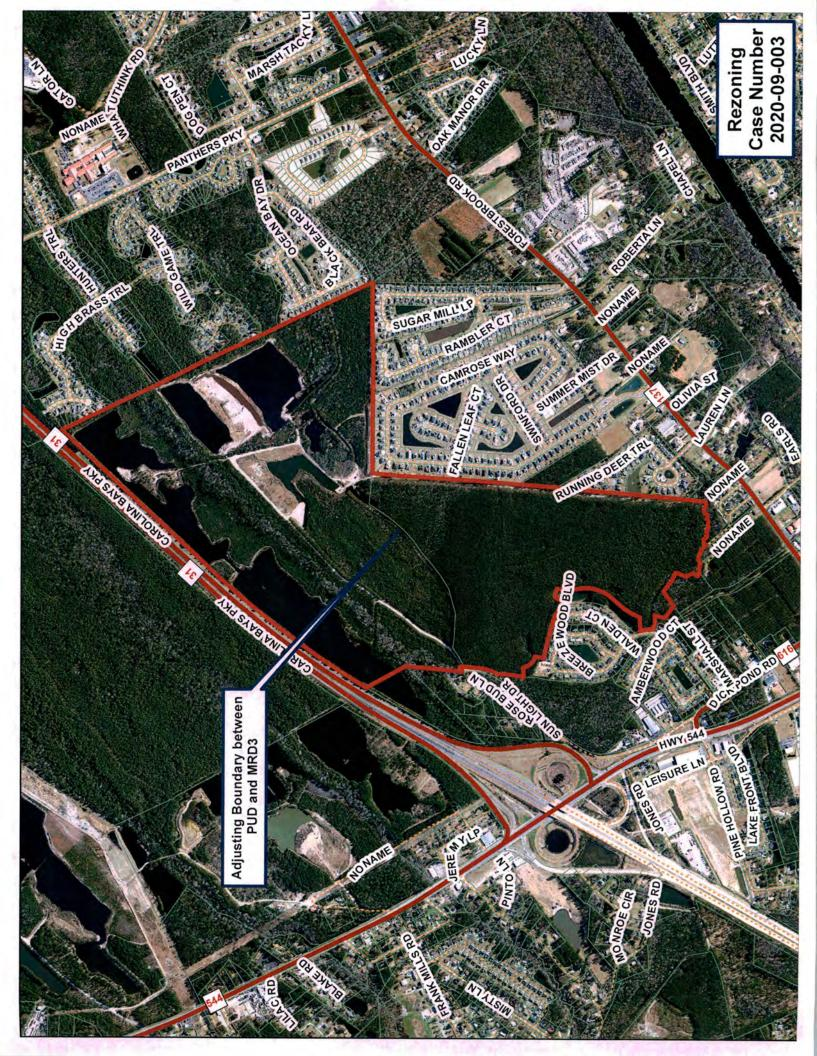
#2020-09-003 DDC Engineers, agent for Rebecca Collins

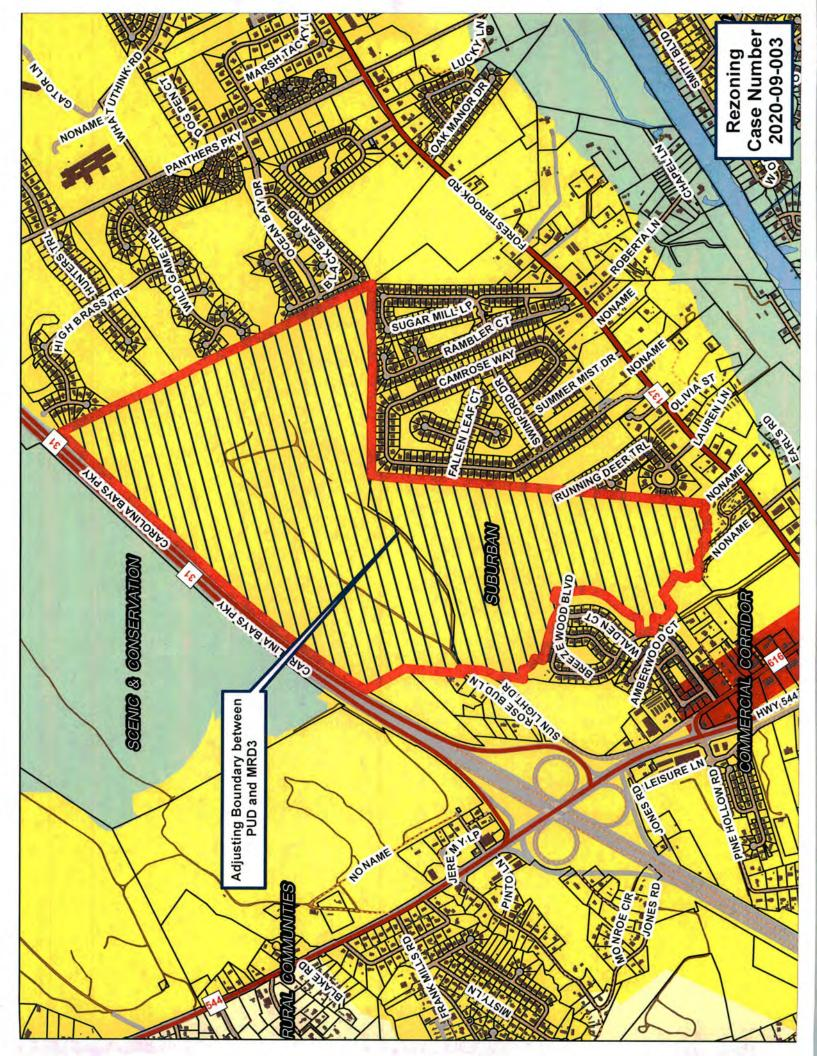


Applicar	nt DDC Engine	DC Engineers (Energov # 050312)				Rezoning Request #		2020-09-00
PIN							Council District #	
							Recommendation	
Site Locatio	n SC HWY 31	& SC HWY	544			Stall P	Recommendation	
Property Owne		Ilins				PC F	Recommendation	Unanimous Approval
Contac						Size (in a	cres) of Request	397.73
ONING DIS	TRICTS		LOCATION	INFOR	MATION	ADJA	CENT PRO	PERTIE
Current Zoning	PUD & MRD3			d Wetland formation MA maps)	x	CFA	A SF10	PUD
Proposed Zoning	PUD & MRD3		Public Healt (EMS/fi	h & Safety re) in miles	3.25 (Fire/Medi	c) PUE	D Subject Property	
Proposed Lise	Roundany adjus	tmont	Utilities		Public	нс	CFA	SF6
Froposed Ose	Boundary adjustment Character of the Area Resider		Residential & C	ial & Commercial				
COMMENTS								
Comprehensive Pla	n District: Sub	urban		Overlay	/Area Plan:			
project was previous everal PUD zoned p amily units for a tota lesign; site design o leveloped within the hrough an adjacent RIDE 3 Project ;The	ly rezoned (2019 properties. The N I of <b>858 units</b> , a f active open spa existing Weathe PUD (Weatherly widening of Fore	9-09-006) fo MRD project t a gross de ace (sidewa erly PUD. Tv ) to Forestb estbrook Ro	r a residential develor allows for mixed res nsity of <b>3.21 units/a</b> lks), increased recre vo points of access v	opment adjac sidential deve cre. Three su ation space, vere propose vv 501 and D	ent to existing r lopment consis istainable deve and community d, one direct ac	esidential su ting of 654 s lopment star gardens. Th cess to Sun	ubdivision communisingle-family lots and indered were include here are 732 units in Light Drive and o	nities and nd 204 multi- led in the left to be ne connection
project was previous several PUD zoned p amily units for a tota lesign; site design o leveloped within the hrough an adjacent RIDE 3 Project ;The ane and the installat	ly rezoned (2019 properties. The N I of <b>858 units</b> , a f active open spa existing Weather PUD (Weatherly widening of Fore ion of bike/peder	9-09-006) fo MRD project t a gross de ace (sidewa srly PUD. Tv ) to Forestb estbrook Ro strian faciliti	r a residential develo allows for mixed res nsity of <b>3.21 units/a</b> lks), increased recre vo points of access v rook Road. ad, between U.S. Hy	opment adjac idential deve cre. Three su ation space, a were propose vy 501 and D s and wider tr	ent to existing r lopment consis Istainable deve and community d, one direct ac ick Pond Road avel lanes.	esidential su ting of 654 s lopment star gardens. Th cess to Sun will feature s	ubdivision communisingle-family lots and indered are 732 units built being and of the second	nities and nd 204 multi- led in the left to be ne connection a center turn-
project was previous several PUD zoned p amily units for a tota lesign; site design o leveloped within the hrough an adjacent RIDE 3 Project ;The ane and the installat Public Comment: 1 questions and conce	ly rezoned (2019 properties. The N I of <b>858 units</b> , a f active open spa existing Weathe PUD (Weatherly widening of Fore ion of bike/pedes 0/1/2020 Amber rns.	9-09-006) fo MRD project t a gross de ace (sidewa erly PUD. Tv ) to Forestb estbrook Ro. strian faciliti McCann sta	r a residential develo allows for mixed res nsity of <b>3.21 units/a</b> lks), increased recre vo points of access v rook Road. ad, between U.S. Hv es such as sidewalks ated she was told sho	opment adjac idential deve cre. Three su ation space, a were propose vy 501 and D s and wider tr	ent to existing r lopment consis Istainable deve and community d, one direct ac ick Pond Road avel lanes.	esidential su ting of 654 s lopment star gardens. Th cess to Sun will feature s	ubdivision communisingle-family lots and indered are 732 units built being and of the second	nities and nd 204 multi- led in the left to be ne connection a center turn-
project was previous several PUD zoned p amily units for a tota design; site design o developed within the hrough an adjacent RIDE 3 Project ;The ane and the installat Public Comment: 1 questions and conce T R A N S P O R T Daily Trij	ly rezoned (2019 properties. The M I of <b>858 units</b> , a f active open spa existing Weather PUD (Weatherly widening of Fore ion of bike/peder 0/1/2020 Amber rns. A T I O N I N ps based on exi	0-09-006) fo MRD project t a gross de ace (sidewa erly PUD. Tv ) to Forestb estbrook Ro. strian faciliti McCann sta I F O R M	r a residential develo allows for mixed res nsity of <b>3.21 units/a</b> lks), increased recre vo points of access v rook Road. ad, between U.S. Hv es such as sidewalk: ated she was told sho A T I O N	opment adjac idential deve cre. Three su ation space, a vere propose vy 501 and D s and wider tr e would not h	ent to existing r lopment consis Istainable deve and community d, one direct ac ick Pond Road avel lanes.	esidential su ting of 654 s lopment star gardens. Th cess to Sun will feature s	ubdivision communisingle-family lots and indered are 732 units built being and of the second	nities and nd 204 multi- left to be ne connection a center turn- er addressed
Project was previous several PUD zoned p amily units for a tota design; site design o leveloped within the hrough an adjacent RIDE 3 Project ;The ane and the installat <b>Public Comment: 1</b> uuestions and conce	ly rezoned (2019 properties. The M I of <b>858 units</b> , a f active open spa existing Weathe PUD (Weatherly widening of Fore ion of bike/pedes 0/1/2020 Amber rns. A T I O N I N ps based on exi based on curre Frips based on	0-09-006) fo MRD project t a gross de ace (sidewa erly PUD. Tv ) to Forestb estbrook Ro strian faciliti McCann sta I F O R M isting use nt zoning proposed	r a residential develo allows for mixed res nsity of <b>3.21 units/a</b> lks), increased recre vo points of access w rook Road. ad, between U.S. Hw es such as sidewalks ated she was told sho <b>A T I O N</b>	ppment adjac idential deve cre. Three su ation space, , were propose vy 501 and D s and wider tr e would not h Exis	ent to existing r lopment consis Istainable deve and community d, one direct ac ick Pond Road avel lanes.	esidential su ing of 654 s opment star gardens. Th cess to Sun will feature s ors behind h nditions	ubdivision communisingle-family lots and indered are 732 units in Light Drive and on 5-lanes including a her. Sean Hoelsch	nities and nd 204 multi- left to be ne connection a center turn- er addressed
broject was previous several PUD zoned p amily units for a tota lesign; site design o leveloped within the hrough an adjacent RIDE 3 Project ;The ane and the installat Public Comment: 1 juestions and conce R A N S P O R T Daily Trij / Max Daily Trips Projected Daily T use / Max Daily T	ly rezoned (2019 properties. The M I of <b>858 units</b> , a f active open spa existing Weathe PUD (Weatherly widening of Fore ion of bike/pedes 0/1/2020 Amber rns. A T I O N I N ps based on exi based on curre Frips based on	O-09-006) fo MRD project t a gross de ace (sidewa ace (sidewa ace (sidewa orly D. Tv ) to Forestb estbrook Ro. strian faciliti McCann sta isting use nt zoning proposed proposed zoning)	r a residential develo allows for mixed res nsity of <b>3.21 units/a</b> lks), increased recre vo points of access v rook Road. ad, between U.S. Hv es such as sidewalk: ated she was told she <b>A T I O N</b> 6900 / 6900	ppment adjac idential deve cre. Three su ation space, , were propose vy 501 and D s and wider tr e would not h Exis	ent to existing r lopment consis istainable deve and community d, one direct ac ick Pond Road avel lanes. ave any neighb ting Road Con Rd, Station raffic AADT (2	esidential su ing of 654 s opment star gardens. Th cess to Sun will feature s ors behind h nditions	Ubdivision communisingle-family lots and indards were include here are 732 units in Light Drive and on 5-lanes including a her. Sean Hoelscher State, Paved, State, Paved, S-137, Station 10,400 AADT	nities and nd 204 multi- left to be ne connection a center turn- er addressed
project was previous several PUD zoned ( amily units for a tota lesign; site design o leveloped within the hrough an adjacent RIDE 3 Project ;The ane and the installat Public Comment: 1 juestions and conce T R A N S P O R T Daily Trij / Max Daily Trips Projected Daily T use / Max Daily T	ly rezoned (2019 properties. The M I of <b>858 units</b> , a f active open spa existing Weather PUD (Weatherly widening of Fore ion of bike/pedes 0/1/2020 Amber rns. A T I O N I N ps based on exi based on curre Frips based on p Proposed Impro	OP-09-006) fo MRD project t a gross de ace (sidewa ace (sidewa ace (sidewa ace (sidewa oright ) to Forestb estbrook Ro. strian faciliti McCann sta isting use nt zoning proposed proposed zoning) ovements	r a residential develo allows for mixed res nsity of <b>3.21 units/a</b> lks), increased recre vo points of access v rook Road. ad, between U.S. Hv es such as sidewalk: ated she was told she <b>A T I O N</b> 6900 / 6900	ppment adjac idential deve cre. Three su ation space, , were propose vy 501 and D s and wider tr e would not h Exis	ent to existing r lopment consis istainable deve and community d, one direct ac ick Pond Road avel lanes. ave any neighb ting Road Con Rd, Station raffic AADT (2	esidential su ing of 654 s opment star gardens. Th cess to Sun will feature s ors behind h nditions	Ubdivision communisingle-family lots and indards were include here are 732 units in Light Drive and on 5-lanes including a her. Sean Hoelscher State, Paved, State, Paved, S-137, Station 10,400 AADT	nities and nd 204 multi- left to be ne connection a center turn- er addressed
roject was previous everal PUD zoned j amily units for a tota lesign; site design o leveloped within the hrough an adjacent RIDE 3 Project ;The ane and the installat Public Comment: 1 uestions and conce R A N S P O R T Daily Trij / Max Daily Trips Projected Daily T use / Max Daily T	ly rezoned (2019 properties. The M I of <b>858 units</b> , a f active open spa existing Weather PUD (Weatherly widening of Fore ion of bike/pedes 0/1/2020 Amber rns. A T I O N I N ps based on exi based on curre Frips based on p Proposed Impro	OP-09-006) fo MRD project t a gross de ace (sidewa ace (sidewa ace (sidewa ace (sidewa oright ) to Forestb estbrook Ro. strian faciliti McCann sta isting use nt zoning proposed proposed zoning) ovements	r a residential develo allows for mixed res nsity of <b>3.21 units/a</b> lks), increased recre vo points of access v rook Road. ad, between U.S. Hv es such as sidewalk: ated she was told sho <b>A T I O N</b> 6900 / 6900	ppment adjac idential deve cre. Three su ation space, , were propose vy 501 and D s and wider tr e would not h Exis	ent to existing r lopment consis istainable deve and community d, one direct ac ick Pond Road avel lanes. ave any neighb ting Road Con Rd, Station raffic AADT (2 % Road Capa	esidential su ing of 654 s opment star gardens. Th cess to Sun will feature s ors behind h nditions	Ubdivision communisingle-family lots and indards were include here are 732 units in Light Drive and on 5-lanes including a her. Sean Hoelscher State, Paved, State, Paved, S-137, Station 10,400 AADT	nities and nd 204 multi- left to be ne connection a center turn- er addressed
roject was previous everal PUD zoned j amily units for a tota esign; site design o eveloped within the nrough an adjacent RIDE 3 Project ;The ane and the installat <b>Public Comment: 1</b> uestions and conce <b>R A N S P O R T</b> Daily Trij / Max Daily Trips Projected Daily T use / Max Daily T	ly rezoned (2019 properties. The M I of <b>858 units</b> , a f active open spa existing Weather PUD (Weatherly widening of Fore- ion of bike/peder 0/1/2020 Amber rns. A T I O N I N os based on exis based on curre Frips based on p Frips based on p	OP-09-006) fo MRD project t a gross de ace (sidewa acry PUD. Tv ) to Forestb estbrook Ro. strian faciliti McCann sta isting use int zoning proposed proposed proposed zoning) ovements O A R D S	r a residential develo allows for mixed res nsity of <b>3.21 units/a</b> lks), increased recre vo points of access v rook Road. ad, between U.S. Hv es such as sidewalk: ated she was told sho <b>A T I O N</b> 6900 / 6900	opment adjac idential deve cre. Three su ation space, vere propose vy 501 and D s and wider tr e would not h Exis T	ent to existing r lopment consis Istainable deve and community d, one direct ac ick Pond Road avel lanes. ave any neighb tting Road Cor Rd, Station raffic AADT (2 % Road Capace ent Ad	esidential su ing of 654 s opment star gardens. Th cess to Sun will feature s ors behind h nditions 019) city	Ubdivision communisingle-family lots and indards were include here are 732 units in Light Drive and o solution to the second state of the second s	nities and nd 204 multi- led in the left to be ne connection a center turn- er addressed Fwo-Lane 489
roject was previous everal PUD zoned j amily units for a tota esign; site design o eveloped within the nrough an adjacent RIDE 3 Project ;The ane and the installat rublic Comment: 1 uestions and conce R A N S P O R T Daily Trij / Max Daily Trips Projected Daily T use / Max Daily T	ly rezoned (2019 properties. The M I of <b>858 units</b> , a f active open spa existing Weather PUD (Weatherly widening of Fore- ion of bike/pedes 0/1/2020 Amber rns. A T I O N I N ps based on exi based on curre Frips based on proposed Impro- A L S T A N D	OP-09-006) fo MRD project t a gross de ace (sidewa ace (sidewa acry PUD. Tv ) to Forestb estbrook Ro. strian faciliti McCann sta isting use nt zoning proposed zoning) powements O A R D S Requested	r a residential develo allows for mixed res nsity of <b>3.21 units/a</b> lks), increased recre vo points of access v rook Road. ad, between U.S. Hv es such as sidewalks ated she was told sho <b>A T I O N</b> 6900 / 6900 6900 / 6900	ppment adjac idential deve cre. Three su ation space, a vere propose vy 501 and D s and wider tr e would not h Exis T Adjace	ent to existing r lopment consis istainable deve and community d, one direct ac ick Pond Road avel lanes. ave any neighb ting Road Con Rd, Station raffic AADT (2 % Road Capac ent Ad	esidential su ing of 654 s iopment star gardens. Th cess to Sun will feature s ors behind h nditions 019) city	billion communisingle-family lots and and swere include here are 732 units in Light Drive and o 5-lanes including a her. Sean Hoelsch State, Paved, S-137, Station 10,400 AADT 70-75%	hities and hd 204 multi- led in the left to be he connection a center turn- er addressed Fwo-Lane 489 Adjacent
roject was previous everal PUD zoned j amily units for a tota esign; site design o eveloped within the mough an adjacent RIDE 3 Project ;The ane and the installat rublic Comment: 1 uestions and conce R A N S P O R T Daily Trip / Max Daily Trips Projected Daily T use / Max Daily T	ly rezoned (2019 properties. The M I of <b>858 units</b> , a f active open spa existing Weather PUD (Weatherly widening of Fore- ion of bike/peder 0/1/2020 Amber rns. A T I O N I N ps based on exis based on curre Frips based on p Frips based on p Frips based on p are feet)	OP-09-006) fo MRD project t a gross de ace (sidewa acry PUD. Tv ) to Forestb estbrook Ro. strian faciliti McCann sta I F O R M isting use nt zoning proposed proposed proposed powements O A R D S Requested MRD3	r a residential develo allows for mixed res nsity of <b>3.21 units/a</b> lks), increased recre vo points of access v rook Road. ad, between U.S. Hv es such as sidewalks ated she was told sho <b>A T I O N</b> 6900 / 6900 6900 / 6900	ppment adjac idential deve cre. Three su ation space, , vere propose vy 501 and D s and wider tr e would not h Exis T Adjace	ent to existing r lopment consis istainable deve and community d, one direct ac ick Pond Road avel lanes. ave any neighb ting Road Con raffic AADT (2 % Road Capar ent Ad 1/Res) F	esidential su ing of 654 s iopment star gardens. Th cess to Sun will feature s ors behind h nditions 019) city	bdivision communisingle-family lots and and swere include here are 732 units in Light Drive and out of 5-lanes including a her. Sean Hoelsch State, Paved, S-137, Station 10,400 AADT 70-75%	hities and hd 204 multi- led in the left to be he connection center turn- er addressed Fwo-Lane 489 Adjacent SF6 & SF7
Project was previous everal PUD zoned j amily units for a tota lesign; site design o leveloped within the hrough an adjacent RIDE 3 Project ;The ane and the installat Public Comment: 1 uestions and conce R A N S P O R T Daily Trij / Max Daily Trips Projected Daily T use / Max Daily T o I M E N S I O N Min. Lot Size (in squ ront Setback (in fer	ly rezoned (2019 properties. The M I of <b>858 units</b> , a f active open spa existing Weather PUD (Weatherly widening of Fore- ion of bike/pedes 0/1/2020 Amber rns. A T I O N I N pos based on exi based on curre Frips based on proposed Impro- A L S T A N D are feet)	OP-09-006) fo MRD project t a gross de ace (sidewa ace (sidewa ace (sidewa ace (sidewa ace (sidewa orrestb ace (sidewa ace (sidewa orrestb ace (sidewa ace (sidewa const ace (sidewa const	r a residential develor allows for mixed resinsity of <b>3.21 units/a</b> lks), increased recreive points of access vireook Road. ad, between U.S. Hvies such as sidewalks ated she was told she <b>A T I O N</b> 6900 / 6900 6900 / 6900 6900 / 6900	ppment adjac idential deve cre. Three su ation space, vere propose vy 501 and D s and wider tr e would not h Exis T Adjace CFA (Con 43560/2	ent to existing r lopment consis Istainable deve and community d, one direct ac avel lanes. ave any neighb ting Road Cor Rd, Station raffic AADT (2 % Road Capar ent Ad 1/Res) F 1780 5	esidential su ing of 654 s opment star gardens. Th cess to Sun will feature s ors behind h nditions 019) city	ubdivision communisingle-family lots and indards were include here are 732 units in Light Drive and o         5-lanes including a         ber. Sean Hoelsch         State, Paved,         S-137, Station         10,400 AADT         70-75%         Adjacent         SF10         100000	hities and hd 204 multi- led in the left to be he connection a center turn- er addressed Fwo-Lane 489 Adjacent SF6 & SF7 6000/7000
broject was previous several PUD zoned j amily units for a tota design; site design o leveloped within the hrough an adjacent RIDE 3 Project ;The ane and the installat Public Comment: 1 questions and conce T R A N S P O R T Daily Trij / Max Daily Trips Projected Daily T use / Max Daily T 0 I M E N S I O N Min. Lot Size (in squ front Setback (in fee	ly rezoned (2019 properties. The M I of <b>858 units</b> , a f active open spa existing Weather PUD (Weatherly widening of Fore- ion of bike/pedes 0/1/2020 Amber rns. A T I O N I N ps based on exi based on curre Frips based on proposed Impro- A L S T A N D are feet) et)	O-09-006) fo MRD project t a gross de ace (sidewa ace (sidewa ace (sidewa ace (sidewa ace (sidewa orrestb ace (sidewa ace (sidewa orrestb ace (sidewa ace (sidewa ace (sidewa corestb ace (sidewa corestb	r a residential develor allows for mixed resinsity of <b>3.21 units/a</b> lks), increased recreive points of access with rook Road. ad, between U.S. Hy es such as sidewalks ated she was told she <b>A T I O N</b> 6900 / 6900 6900 / 6900 6900 / 6900 15	ppment adjac idential deve cre. Three su ation space, i vere propose vy 501 and D s and wider tr e would not h Exis T Adjace CFA (Con 43560/2 60/2	ent to existing r lopment consis istainable deve and community d, one direct ac ave any neighb ating Road Con Rd, Station raffic AADT (2 % Road Capac ent Ad 1/Res) F 1780 5 3 3	esidential su ting of 654 s topment star gardens. Th cess to Sun will feature f ors behind h nditions 019) city acent 2UD 10 10	Jubdivision communisingle-family lots and and swere include here are 732 units in Light Drive and o         5-lanes including and her. Sean Hoelsch         State, Paved,         S-137, Station 10,400 AADT 70-75%         Adjacent         SF10         10000         25	hities and hd 204 multi- led in the left to be he connection a center turn- er addressed Fwo-Lane 489 Adjacent SF6 & SF7 6000/7000 20/25
several PUD zoned j amily units for a tota design; site design o developed within the hrough an adjacent RIDE 3 Project ;The ane and the installat Public Comment: 1 questions and conce T R A N S P O R T Daily Trip / Max Daily Trips Projected Daily T use / Max Daily T	ly rezoned (2019 properties. The M I of <b>858 units</b> , a f active open spa existing Weather PUD (Weatherly widening of Fore- ion of bike/pedes 0/1/2020 Amber rns. A T I O N I N ps based on exi based on curre frips based on proposed Impro- A L S T A N D are feet) et) k (in feet)	0-09-006) fo         MRD project         t a gross de         ace (sidewa         acrity PUD. Tv         ) to Forestb         estbrook Ro.         estbrook Ro.         strian faciliti         McCann sta         I F O R M         isting use         nt zoning         proposed         proposed         zoning)         ovements         O A R D S         Requested         MRD3         5000         15         5	r a residential develor allows for mixed resinsity of <b>3.21 units/a</b> lks), increased recreive two points of access vireook Road. ad, between U.S. Hy es such as sidewalks ated she was told she <b>A T I O N</b> 6900 / 6900 6900 / 6900 6900 / 6900 6900 / 6900 15 5000	ppment adjac idential deve cre. Three su ation space, , were propose wy 501 and D s and wider tr e would not h Exis T Adjace CFA (Con 43560/2 60/2 25/10	ent to existing r lopment consis istainable deve and community d, one direct ac ick Pond Road avel lanes. ave any neighb sting Road Con Rd, Station raffic AADT (2 % Road Capad ent Ad 1/Res) F 1780 5 5 3 5 3	esidential su ing of 654 s iopment star gardens. Th cess to Sun will feature s ors behind f nditions 019) city	Jubdivision communisingle-family lots and and swere include here are 732 units of Light Drive and of the second	hities and hd 204 multi- led in the left to be he connection a center turn- er addressed Fwo-Lane 489 Adjacent SF6 & SF7 6000/7000 20/25 10/10









#### ORDINANCE 99-2020

### STATE OF SOUTH CAROLINA

#### AN ORDINANCE TO AMEND ORDINANCE 192-02, PERTAINING BLANTON BUSINESS PARK PLANNED DEVELOPMENT DISTRICT (PIN 31404040014 & 31400000016) CONSTITUTING A TOTAL OF 16.73 +/- ACRES.

WHEREAS, on August 20, 2002, Horry County Council enacted Ordinance 139-02 rezoning PINS 31404040014& 31400000016 adopting the Blanton Business Park Planned Development District; and

)

)

)

WHEREAS, a request has been filed to amend the Planned Development District (PDD) to include additional commercial uses; and

WHEREAS, County Council finds that the request to include additional commercial uses within the Planned Development Districts (PDD) is in compliance with the original intent of the district; and

WHEREAS, County Council finds that the request to include to include additional commercial uses within the Planned Development Districts (PDD) is in compliance with the original intent of the Ordinance 139-02, the Comprehensive Plan and the good of the public welfare and is a reasonable request; and

WHEREAS, no provision of this ordinance shall supercede the requirements of the Horry County Land Development Regulations; and

WHEREAS, no provision of this ordinance shall supercede the requirements of the Horry County Zoning Ordinance unless such provision is contained within this actual ordinance as recorded in the office of the Horry County Register of Deeds.

**NOW THEREFORE** by the power and authority granted to the Horry County Council by the Constitution of the State of South Carolina and the powers granted to the County by the General Assembly of the State, it is ordained and enacted that:

 <u>Amendment of Zoning Ordinance of Horry County:</u> The Horry County Code of Ordinances, Appendix B, shall be amended as set forth below:

#### Section 721.8 – Approved PDDs and Summary of Uses

Addition of Attachment A titled "Summary of the Blanton Business Park Planned Development District (PDD) Amendment, Ordinance # \_\_\_\_\_\_," and Exhibit 1 entitled "Conceptual Plan."

### Amendment of Official Zoning Maps of Horry County:

Parcels of land identified by PIN# PIN 31404040014 & 31400000016 constituting 16.73 +/- acres currently Planned Development District (PDD) is herewith amended to Planned Development District (PDD) and is restricted to the uses and development plan found within Blanton Business Park Planned Development District (PDD) Ordinance #\_\_\_\_\_," attached to this ordinance and incorporated herein by reference.

- 2) Severability: If a Section, Sub-section, or part of this Ordinance shall be deemed or found to conflict with a provision of South Carolina law, or other pre-emptive legal principle, then that Section, Sub-section, or part of this Ordinance shall be deemed ineffective, but the remaining parts of this Ordinance shall remain in full force and effect.
- 3) Conflict with Preceding Ordinance: If a Section, Sub-section or provision of this Ordinance shall conflict with the provisions of a Section, Sub-section or part of a preceding Ordinance of Horry County, then the preceding Section, Sub-section, or part shall be deemed repealed and no longer in effect.
- 4) Effective Date: This Ordinance shall become effective on Third Reading.

ADOPTED AND APPROVED by the governing body this \_\_\_\_\_ day of \_\_\_\_\_, 2020.

### HORRY COUNTY COUNCIL

Johnny Gardner, Chairman

Harold G. Worley, District 1 Dennis DiSabato, District 3 Tyler Servant, District 5 Orton Bellamy, District 7 W. Paul Prince, District 9 Al Allen, District 11 Bill Howard, District 2 Gary Loftus, District 4 Cam Crawford, District 6 Johnny Vaught, District 8 Danny Hardee, District 10

Attest:

Patricia S. Hartley, Clerk to Council

### ATTACHMENT A

## Summary of Blanton Business Park Planned Development District (PDD) ORDINANCE # HCPD Case # 2020-09-012 PINS 31404040014 & 31400000016

The Planned Development District (PDD) for the Blanton 's (AB Consulting Engineers, Inc., agent), includes the development of 16.73+/- acres located off SC Hwy. 57 near Stevens Crossroads in Horry County, South Carolina.

### GENERAL PROVISIONS

### 1A. Permitted land uses for area C1 (See Concept Plan):

- (a) Retail business involving the sale of merchandise on the premises in permanent buildings specifically including:
  - 1. Antique stores, gift or curio stores;
  - 2. Appliance, household furnishings, radio, television stores;
  - 3. Art supply, book, magazine, newspaper, photographic and camera supply and service, office supply and equipment, hobby and toy stores;
  - 4. Clothing, millinery or hat and shoe stores;
  - 5. Hardware, paint, sporting goods stores;
  - 6. Five- and ten-cent, general, or variety stores, music, and/or record stores;
  - 7. Florist shops and package liquor stores.
  - 8. Businesses involving rendering of personal or professional services or the repair and servicing of small equipment specifically including:
  - 9. Appliance, radio, television repair shops;
  - 10. Barber shops and beauty shops;
  - 11. Dressmakers, seamstresses and tailors;
  - 12. Dry cleaning self-service and/or laundry self-service facilities;
  - 13. Insurance and/or real estate agencies;
  - 14. Locksmith or gunsmith shops
  - 15. Medical or dental offices, clinics and/or laboratories
  - 16. Hospitals, group care facilities
  - 17. Offices for governmental, business, professional or general purposes
  - 18. Photographic studios
  - 19. Schools offering instruction in art, music, dancing, drama, or similar cultural activities
  - 20. Secretarial and/or telephone answering services
  - 21. Shoe repair shops
  - 22. Theatres, taverns, billiard halls, bowling alleys and skating rinks
  - 23. (cell towers are not permitted)
  - 24. Restaurants, including drive-ins
  - 25. Private or semi-private clubs, lodges, union halls or social centers
  - 26. Mini-warehouses
  - 27. Grocery Stores
  - 28. Shopping Centers
  - 29. Banks

### 1B. Permitted conditional land uses for area Cl (See Concept Plan):

- 1. (cell towers are not permitted);
- 2. Garages for the major repair of motor vehicles provided all operations are conducted within a fully enclosed building. Servicing shall be conducted in a proper manner so that the area can be cleaned, etc.; and provided that any open storage of vehicles, dismantled parts, scrap parts, or other salvage other than disabled vehicles is properly screened from adjoining residential properties by a suitable planting screen, fence or wall at least six (6) feet in height above finished grade;
- 3. Car washes provided that off-street paved ·parking areas capable of adequate storage for waiting vehicles is suitably located and maintained on the premises; and provided no safety hazard or impediment to traffic movement is created by the operation of such an establishment;
- Animal hospitals and/or boarding facilities provided all boarding arrangements are maintained within a building and no noises connected with the operation of the facility is perceptible beyond the premises;
- 5. Auto sales, mobile home sales, boat sales, and open junk yard uses for the sale, rental and/or storage of materials or equipment including junk and other salvage provided that such uses are separated from adjoining residential properties by a suitable planting screen, fence or wall at least six (6) feet in height above finished grade;
- 6. Manufacture of precision instruments, articles and equipment provided: such uses shall not create a public or private nuisance and all other applicable laws are met. All uses and work shall be conducted entirely within a fully enclosed structure;
- 7. Stands or shelters for the selling and/or display of seasonal agricultural produce, provided that:
  - a. Stands or shelters may be located within the minimum front yard area, not closer than twenty (20) feet to the nearest street right-of-way.
  - b. At least four (4) off-street parking spaces are provided and suitably maintained; and,
  - c. Ingress and egress of vehicle traffic shall not create a hazard for traffic on an adjacent street; and,
  - d. The stand shall be completely removed from the property when the produce season is over;
- 8. Motor vehicle service station or convenience store, provided all fuel pumps are setback at least 25' from the right of way/easement line. Where wrecker service is provided, wrecked or disabled vehicles with current license plates may be stored on premises provided that the maximum number of vehicles shall not exceed ten (10) provided that such uses are separated from adjoining residential properties by a suitable planting screen, fence or wall at least six (6) feet in height above finished grade;
- Farming and farm buildings excluding confined areas for animals/livestock for commercial uses, hog houses, feed lots, slaughter areas/pens/houses and poultry houses;
- 10. Trade shops of all kinds, including but not limited to: cabinet, carpentry, electrical, plumbing, heating and air conditioning, welding, sheet metal and machine shops, trophy and extermination shops; provided that such uses shall not create a public or private nuisance and other applicable laws are met;
- 11. Accessory uses and buildings provided all requirements for accessory structures as contained herein are satisfied;

- 12. Amusement and/or entertainment commercial uses provided the following performance standards are met:
  - a. Such uses shall be completely contained inside a fully enclosed building/structure
  - b. Such uses shall not produce noise, vibration, smoke, gas fumes, odor, dust fire hazards, dangerous radiation or any other condition that creates a public or private nuisance beyond the premises.

### 1C. Permitted land uses for area C2 (See Concept Plan):

- 1. One (1) batch plant involved in the manufacture and distribution of concrete or asphalt, but not both;
- 2. Scientific laboratories;
- 3. Public utility installations;
- 4. Horticultural farms and nurseries;
- Office buildings and/or offices for government, business, professional or general purposes;
- 6. Commercial trade or vocational schools;
- 7. (cell towers are not permitted);
- 8. Heavy equipment sales and rentals;
- 9. Trade shops of all kinds, including cabinet, carpentry, electrical, plumbing, heating and air conditioning, welding, sheet metal and machine shops, and extermination shops;
- 10. Manufacture of precision instruments and equipment;
- 11. Wholesale business outlets, warehouses and mini-warehouses;

### 1D. Permitted conditional land uses for area C2 (See Concept Plan):

- 1. Truck terminals provided that paved acceleration/deceleration lanes ten (10) feet wide and two hundred (200) feet in length are constructed at the entrance points to major highways; that no safety hazard or impediment to regular traffic movement produced; and no open storage of any type is conducted in connection with the operation;
- 2. (cell towers are not permitted);
- 3. Animal hospitals and/or boarding facilities provided all animals are housed within a build ing at night;
- 4. Garages or shops for the repair and servicing of motor vehicles, provided that any open yard storage is screened from adjacent property by a suitable planting hedge, fence or wall at least six (6) feet in height.
- Retail commercial and service uses and service stations appropriate to and necessary to serve the Commercial C2 District. Service stations shall have all gas pumps set back at least twenty-five (25) feet from the right-of-way line of any street;
- 6. Any other light manufacturing or assembly use which is of similar and Compatible nature to the above uses. Such use shall not produce noise, vibration, smoke, gas, fumes, odor, dust, fire hazards, dangerous radiation or any other conditions which constitute a nuisance beyond the premises. DHEC, EPA, or other accepted national standards shall be used to determine nuisance thresholds;
- 7. Accessory structures provided all requirements for accessory structures as contained herein are satisfied.

### 2. Dimensional Standards

Commercial C1 (See Concept Plan):

(a)	) SET	ГВА	CKS*
-----	-------	-----	------

	Minimum Separation	20 FT
	Front	50 FT
r,	Side	10 FT
	Rear	15 FT
	*PDD exterior lot lines require a 25F	T building setback
	Minimum Lot area	10,000 SF
	Maximum building height	120 FT
	Min. lot width @ bldg. line	60 FT
1	Corner Front	15 FT

Notes: Footnotes per Article VID of the Horry County Zoning Ordinance for Highway Commercial (HC) zoning apply.

The minimum building setback along the outer perimeter of the extents of this PDD shall be 25 feet. No structures shall be allowed within this perimeter setback. However, parking, roads, utilities and detention ponds, as well as other authorized uses (except aboveground buildings other than sewer lift station structures) are permitted within the perimeter setback.

Commercial /Industrial C2 (See Concept Plan):

### (b) SETBACKS\*

Minimum Separation	20 FT
Front	50 FT
Side	20 FT
Rear	25 FT
*PDD exterior lot lines require a 25FT bui	Iding setback
Minimum Lot area (batch plant)	4 ACRES
Minimum Lot area (other C2 uses	) 10,000 SF
Maximum building height	60 FT
Min. lot width @ bldg. line	80 FT

### Notes:

I. Footnotes per Article VIII of the Horry County Zoning Ordinance for Highway Commercial (HC) zoning apply.

2. The minimum building setback along the outer perimeter of the extents of this PDD shall be 25 feet. No structures shall be allowed within this perimeter setback. However, parking, roads, utilities and detention ponds, as well as other authorized uses (except aboveground buildings other than sewer lift station structures) are permitted within the PDD perimeter setback.

### Accessory structures:

(c) SETBACKS\*

SETBRICING	
Minimum separation	10 FT
Front	20 FT
Side	5 FT
Corner side	7.5 FT
Rear	5 FT
Maximum building height	15 FT
Maximum square feet	1500 SF
*PDD exterior lot lines require a 25 l	FT building setback

### Notes:

 Footnotes per Article VIII of the Horry County Zoning Ordinance for Highway Commercial (HC) zoning apply.

Accessory uses shall include: covered or uncovered, enclosed or open accessory structures (i.e. garages, gazebos, elevated porches or decks, and shall be allowed in front, side and rear yards. Accessory structures do not have to be connected to the principal structure by means of a breezeway or load bearing wall. Spas, pools, and storage buildings are permitted in side and rear yards only, but shall not be forward of the principal structure.

### 3. Project compliance with local, state, and federal regulations.

- (a) This land development project shall adhere to the current Horry County Landscape, Buffer, Tree Preservation, Parking, and Storm water ordinances in effect at the time applicable permits are issued, except where such provision may be modified herein.
- (b) An approved amendment to this PDD ordinance is required should the conversion of areas Identified in Exhibit A - Concept Plan as jurisdictional wetlands result in an increase in overall buildable area above that approved herein.

### SPECIAL PROVISIONS

### 1. Buffers between internal parcels and adjacent tracts

- (a) Buffers between parcels internal to and abutting this PDD shall be determined utilizing the widths typically instituted by the Horry County Zoning Administrator in accordance with the Buffer Width Requirement Table as found in section 527 of the Horry County Zoning Ordinance except where the following provisions apply:
  - Any concrete or asphalt batch plant shall be buffered from the adjacent C I zones (See Concept Plan), and other adjacent properties not included as a portion of this PDD by the following:
    - a. A berm at least four (4) feet in height along the perimeter of the batch plant site planted in double the plant quantities normally required in a buffer strip by the Horry County Zoning Administrator.

Note: Verify buffer requirements with the Horry County Zoning Administrator prior to detailed site planning and lot subdivision.

2. Exemption from Section 527.2(E) - Surface Parking and Interior Lot Landscaping

- (a) The batch plant site is not required to provide for surface parking and interior lot landscaping.
- 3. Lot Dimensional Standards for the existing stick-built single family residence constructed prior to 2002.
  - (a) Dimensional standards per Article VIII of the Horry County Zoning Ordinance shall be utilized should the parcel containing the subject residence be incorporated as a portion of a subdivision or platting action.



Applicant	Neal Bowers (Ene	rgov # 050298)			R	Rezoning Request #		
PIN #	\$ 3140000016				County	County Council District #		
Site Location	Intersection of Hwy 9	& Hwy 57 in Little Rive	er	Staff Recommend		Recommendati	on Approval	
Property Owner			PC F		Recommendati	on Unanimous Approval		
Contac						Size (in acres) of Request		
ONING DIS	TRICTS	LOCATION	INFOR	RMATI	ON ADJ	ACENT P	ROPERTIES	
Current Zoning	PDD	Flood and Wetland Information (proposed FEMA maps)		X	M	А2 НС	RE4	
Proposed Zoning	PDD	Public Heal (EMS/	th & Safety ire) in miles		M	A2 Subj Prope		
	Additional Commercial		Utilities		CI	A HC	НС	
Proposed Use	Uses	Character	Character of the Area		Commercial			
COMMENTS								
			1					
Suburban Discussion: The app Ord. 139-02 on Octol Ises: grocery stores, PDD previously slate s an establishment o	n District: Neighborhoo blicant has requested to ber 15, 2002. The PDD a shopping centers and b d for industrial use to all f a Front Corner Setback	amend the existing PD llowed a variety of reta anks. In addition to add w it to be developed u c of 15'.	D. The Blan ail and indus ding these re nder the ap	trial uses. etail uses, t proved Ret	ss Park / Industri The applicant is s he applicant is se ail Uses within th	eeking to allow eeking to change e PDD. The fina	additional retail a portion of the requested change	
Suburban Discussion: The app Ord. 139-02 on Octof uses: grocery stores, PDD previously slate is an establishment o In addition to being lo wide variety of comm	olicant has requested to ber 15, 2002. The PDD a shopping centers and b d for industrial use to all	amend the existing PD llowed a variety of reta anks. In addition to add ow it to be developed u of 15'. I Activity Center the pr mercial uses include: a	D. The Blan ail and indus ding these re nder the ap operty is in o	ton Busine trial uses. etail uses, t proved Ret close proxin n, mini-ware	ss Park / Industri The applicant is s he applicant is se ail Uses within th mity to a Comme shouses, tradesh	eeking to allow eking to change e PDD. The fina rcial Corridor. Th ops, a bank and	a additional retail a portion of the requested change is area supports a	
Suburban Discussion: The app Ord. 139-02 on Octob Uses: grocery stores, PDD previously slate s an establishment o n addition to being lo wide variety of comm Public Comment: 10	plicant has requested to ber 15, 2002. The PDD a shopping centers and b d for industrial use to all f a Front Corner Setback becated in a Neighborhood ercial uses. Nearby com	amend the existing PD llowed a variety of reta anks. In addition to add ow it to be developed u a of 15'. I Activity Center the pr mercial uses include: a ublic input. Neil Bower	D. The Blan ail and indus ding these re nder the ap operty is in o	ton Busine trial uses. etail uses, t proved Ret close proxin n, mini-ware	ss Park / Industri The applicant is s he applicant is se ail Uses within th mity to a Comme shouses, tradesh	eeking to allow eking to change e PDD. The fina rcial Corridor. Th ops, a bank and	a additional retail a portion of the requested change is area supports a	
Suburban Discussion: The app Ord. 139-02 on Octob uses: grocery stores, PDD previously slate is an establishment o In addition to being lo wide variety of comm Public Comment: 10 T R A N S P O R T Daily Trip	blicant has requested to ber 15, 2002. The PDD a shopping centers and b d for industrial use to all f a Front Corner Setback becated in a Neighborhood ercial uses. Nearby com D/1/2020 There was no p A TION INFOR s based on existing us	amend the existing PD llowed a variety of reta anks. In addition to add ow it to be developed u a of 15'. I Activity Center the pr mercial uses include: a ublic input. Neil Bower	D. The Blan and indus ding these re nder the ap operty is in o a gas station s was prese	ton Busine trial uses. T etail uses, t proved Ret close proxin n, mini-ware	ss Park / Industri The applicant is s he applicant is se ail Uses within th mity to a Comme shouses, tradesh	eeking to allow eking to change e PDD. The fina rcial Corridor. Th ops, a bank and	a additional retail a portion of the requested change is area supports a	
Suburban Discussion: The app Ord. 139-02 on Octol uses: grocery stores, PDD previously slate is an establishment o In addition to being lo wide variety of comm Public Comment: 10 T R A N S P O R T Daily Trips to Projected Daily T	blicant has requested to ber 15, 2002. The PDD a shopping centers and b d for industrial use to all f a Front Corner Setback becated in a Neighborhood ercial uses. Nearby com D/1/2020 There was no p A TION INFOR	amend the existing PD llowed a variety of reta anks. In addition to add wit to be developed u of 15'. I Activity Center the primercial uses include: a ublic input. Neil Bower M A T I O N g 0/2,000 d 2,000/2,000	D. The Blan and indus ding these re nder the ap operty is in o a gas station s was prese	ton Busine trial uses. " etail uses, t proved Ret close proxin n, mini-ware mt to addre xisting Ro Rd, \$ Traffic A	ss Park / Industri The applicant is so ail Uses within the mity to a Comme shouses, tradesh	eeking to allow eking to change e PDD. The fina rcial Corridor. Th ops, a bank and	a additional retail a portion of the requested change is area supports a a car sales lot.	
Suburban Discussion: The app Ord. 139-02 on Octol uses: grocery stores, PDD previously slate s an establishment o In addition to being lo wide variety of comm Public Comment: 10 T R A N S P O R T Daily Trip / Max Daily Trips I Projected Daily T use / Max Daily T	blicant has requested to ber 15, 2002. The PDD as shopping centers and b d for industrial use to all f a Front Corner Setback becated in a Neighborhood ercial uses. Nearby com D/1/2020 There was no p A T I O N I N F O R s based on existing us based on current zonin rips based on propose rips based on propose	amend the existing PD llowed a variety of reta anks. In addition to add wit to be developed us of 15'. I Activity Center the primercial uses include: a ublic input. Neil Bower M A T I O N g 0/2,000 g 2,000/2,000	D. The Blan and indus ding these re nder the ap operty is in o a gas station s was prese	ton Busine trial uses. " etail uses, t proved Ret close proxin n, mini-ware mt to addre xisting Ro Rd, \$ Traffic A	ss Park / Industri The applicant is s he applicant is s ail Uses within th mity to a Comme chouses, tradesh ss questions and ad Conditions Station, ADT (2019)	eeking to allow eeking to change e PDD. The fina rcial Corridor. Th ops, a bank and concerns.	a additional retail a portion of the requested change is area supports a a car sales lot.	
Suburban Discussion: The app Ord. 139-02 on Octol Jses: grocery stores, PDD previously slate s an establishment o n addition to being low wide variety of comm Public Comment: 10 T R A N S P O R T Daily Trips to Projected Daily T use / Max Daily T	blicant has requested to ber 15, 2002. The PDD as shopping centers and b d for industrial use to all f a Front Corner Setback ocated in a Neighborhood ercial uses. Nearby com 0/1/2020 There was no p A T I O N I N F O R s based on existing us based on current zonin rips based on propose rips based on propose zoning	amend the existing PD llowed a variety of reta anks. In addition to add ow it to be developed us to f 15'. I Activity Center the pr mercial uses include: a ublic input. Neil Bower M A T I O N g 0/2,000 g 2,000/2,000 s	D. The Blan and indus ding these re nder the ap operty is in o a gas station s was prese	ton Busine trial uses. " etail uses, t proved Ret close proxin n, mini-ware mt to addre xisting Ro Rd, \$ Traffic A	ss Park / Industri The applicant is s he applicant is s ail Uses within th mity to a Comme chouses, tradesh ss questions and ad Conditions Station, ADT (2019)	eeking to allow eeking to change e PDD. The fina rcial Corridor. Th ops, a bank and concerns.	a additional retail a portion of the requested change is area supports a a car sales lot.	
Suburban Discussion: The app Ord. 139-02 on Octol Ises: grocery stores, PDD previously slate s an establishment o n addition to being lo vide variety of comm Public Comment: 10 T R A N S P O R T Daily Trips t Projected Daily T use / Max Daily T	Dicant has requested to ber 15, 2002. The PDD a shopping centers and b d for industrial use to all f a Front Corner Setback ocated in a Neighborhood ercial uses. Nearby com 0/1/2020 There was no p A TION INFOR s based on existing us based on current zonin rips based on propose rips based on propose zoning Proposed Improvement	amend the existing PD llowed a variety of reta anks. In addition to add wit to be developed us of 15'. I Activity Center the primercial uses include: a ublic input. Neil Bower M A T I O N g 0/2,000 g 0/2,000 s 5	D. The Blan iil and indus ling these re nder the ap operty is in o a gas station s was prese	ton Busine trial uses. " etail uses, t proved Ret close proxin n, mini-ware mt to addre xisting Ro Rd, \$ Traffic A	ss Park / Industri The applicant is s he applicant is s ail Uses within th mity to a Comme chouses, tradesh ss questions and ad Conditions Station, ADT (2019)	eeking to allow eeking to change e PDD. The fina rcial Corridor. Th ops, a bank and concerns.	a additional retail a portion of the requested change is area supports a a car sales lot.	
Suburban Discussion: The app Ord. 139-02 on Octol Ises: grocery stores, PDD previously slate s an establishment o n addition to being lo vide variety of comm Public Comment: 10 T R A N S P O R T Daily Trips t Projected Daily T use / Max Daily T	Dilicant has requested to ber 15, 2002. The PDD a shopping centers and b d for industrial use to all f a Front Corner Setback ecated in a Neighborhood ercial uses. Nearby com 0/1/2020 There was no p A T I O N I N F O R s based on existing us based on current zonin rips based on propose rips based on propose zoning Proposed Improvement A L S T A N D A R D Reques	amend the existing PD llowed a variety of reta anks. In addition to add ow it to be developed u to of 15'. I Activity Center the pr mercial uses include: a ublic input. Neil Bower M A T I O N g 0/2,000 d 2,000/2,000 s 5 ted Current	D. The Blan and indus ding these re- nder the ap operty is in o a gas station s was prese	ton Busine trial uses. T etail uses, t proved Ret close proxim n, mini-ware ent to addre existing Ro Rd, S Traffic A % Road	ss Park / Industri The applicant is s he applicant is s ail Uses within th mity to a Comme shouses, tradesh ss questions and ad Conditions Station, ADT (2019) I Capacity	eeking to allow eeking to change e PDD. The fina rcial Corridor. Th ops, a bank and I concerns. S-57, Stati 6,500 AAD 40-45%	a additional retail a portion of the requested change is area supports a a car sales lot.	
Suburban Discussion: The app Discussion: The app Jord. 139-02 on Octob Jses: grocery stores, PDD previously slate s an establishment o n addition to being low wide variety of comment: 10 T R A N S P O R T Daily Trips I Projected Daily T use / Max Daily T F D I M E N S I O N /	Dilicant has requested to ber 15, 2002. The PDD a shopping centers and b d for industrial use to all f a Front Corner Setback ocated in a Neighborhood ercial uses. Nearby com 0/1/2020 There was no p A TION INFOR s based on existing us based on current zoning rips based on propose rips based on propose rips based on propose rips based on propose and the standard of the composed Improvement A L STANDARD Request PDD	amend the existing PD llowed a variety of reta anks. In addition to add ow it to be developed u to of 15'. I Activity Center the primercial uses include: a ublic input. Neil Bower M A T I O N e 0/2,000 d 2,000/2,000 s 5 ted Current PDD	D. The Blan and indus ding these re- inder the ap- operty is in o a gas station s was prese	ton Busine trial uses. T etail uses, t proved Ret close proxim , mini-ware ent to addre existing Ro Rd, S Traffic A % Roac	ss Park / Industri The applicant is si he applicant is si ail Uses within the mity to a Comme shouses, tradesh as questions and ad Conditions Station, ADT (2019) I Capacity Adjacent	eeking to allow seking to change PDD. The fina rcial Corridor. Thops, a bank and concerns.	B additional retail a portion of the requested change is area supports a a car sales lot.	
Suburban Discussion: The app Discussion: The app Jord. 139-02 on Octol ises: grocery stores, PDD previously slate is an establishment of in addition to being loc vide variety of comment: 10 I R A N S P O R T Daily Trips I Projected Daily T use / Max Daily T F D I M E N S I O N / Min. Lot Size (in squ	Dilicant has requested to ber 15, 2002. The PDD as shopping centers and bi d for industrial use to all f a Front Corner Setback ocated in a Neighborhood ercial uses. Nearby com 0/1/2020 There was no p A TION INFOR s based on existing us based on current zoning rips based on propose rips based on propose rips based on propose are feet) Even Name See Narrat	amend the existing PD llowed a variety of reta anks. In addition to add ow it to be developed u to of 15'. I Activity Center the pr mercial uses include: a ublic input. Neil Bower M A T I O N e 0/2,000 d 2,000/2,000 s 5 ted Current PDD ve See Narrative	D. The Blan iil and indus ding these re inder the ap operty is in o a gas station s was prese E E Adj	ton Busine trial uses. T etail uses, t proved Ret close proxim , mini-ware ent to addre existing Ro Rd, S Traffic A % Road acent	ss Park / Industri The applicant is she applicant is she applicant is she applicant is she all Uses within the shouses, tradesher so questions and conditions and Conditions Station, ADT (2019) I Capacity Adjacent RE4	eeking to allow seking to change PDD. The fina rcial Corridor. Thops, a bank and concerns.	a additional retail a portion of the requested change is area supports a a car sales lot. on (447) T Adjacent CFA 21,780 / 43,560	
Suburban Discussion: The app Ord. 139-02 on Octol uses: grocery stores, PDD previously slate is an establishment of In addition to being low wide variety of comment: 10 T R A N S P O R T Daily Trips I Projected Daily Trips I Projected Daily T use / Max Daily T F D I M E N S I O N / Min. Lot Size (in sque Front Setback (in feet	Dilicant has requested to ber 15, 2002. The PDD as shopping centers and b d for industrial use to all f a Front Corner Setback ocated in a Neighborhood ercial uses. Nearby com 0/1/2020 There was no p A T I O N I N F O R s based on existing us based on current zonin rips based on propose rips based on propose rips based on propose zoning Proposed Improvement A L S T A N D A R D Reques are feet) See Narrat	amend the existing PD llowed a variety of reta anks. In addition to add ow it to be developed u to of 15'. I Activity Center the pr mercial uses include: a ublic input. Neil Bower M A T I O N eg 0/2,000 d 2,000/2,000 s 5 ted Current PDD ve See Narrative ve See Narrative	D. The Blan iil and indus ding these re nder the ap operty is in o a gas station s was prese E E Adj	ton Busine trial uses. T etail uses, t proved Ret close proxim n, mini-ware mt to addre existing Ro Rd, S Traffic A % Road acent HC	ss Park / Industri The applicant is si he applicant is si ail Uses within the mity to a Comme shouses, tradesh as questions and ad Conditions Station, ADT (2019) I Capacity Adjacent RE4 21,780	eeking to allow seking to change PDD. The fina rcial Corridor. Thops, a bank and concerns.	a additional retail a portion of the requested change is area supports a a car sales lot. on (447) T Adjacent CFA 21,780 / 43,560 Res / Comm	
Suburban Discussion: The app Ord. 139-02 on Octob uses: grocery stores, PDD previously slate is an establishment o In addition to being low wide variety of comment: 10 T R A N S P O R T Daily Trips to Public Comment: 10 T R A N S P O R T Daily Trips to Projected Daily T use / Max Daily T F D I M E N S I O N /	Dilicant has requested to ber 15, 2002. The PDD a shopping centers and b d for industrial use to all f a Front Corner Setback becated in a Neighborhood ercial uses. Nearby com 0/1/2020 There was no p A T I O N I N F O R s based on existing us based on current zonin rips based on propose rips based on propose rips based on propose rips based on propose and C S T A N D A R D Reques PDD are feet) See Narrat t) See Narrat	amend the existing PD llowed a variety of reta anks. In addition to add ow it to be developed to a of 15'. I Activity Center the pr mercial uses include: a ublic input. Neil Bower M A T I O N e 0/2,000 d 2,000/2,000 s s ted Current PDD ve See Narrative ve See Narrative	D. The Blan iil and indus ding these re inder the ap operty is in o a gas station s was prese E E Adj	ton Busine trial uses. " etail uses, t proved Ret close proxin , mini-ware mt to addre xisting Ro Rd, S Traffic A % Road acent HC	ss Park / Industri The applicant is s he applicant is s ail Uses within the mity to a Comme shouses, tradesh ss questions and ad Conditions Station, ADT (2019) d Capacity Adjacent RE4 21,780 60	eeking to allow seking to change e PDD. The fina rcial Corridor. Thops, a bank and concerns.	a additional retail a portion of the requested change is area supports a a car sales lot. on (447) T Adjacent CFA 21,780 / 43,560 Res / Comm 25 / 60	

See Narrative

Bldg. Height (in feet)

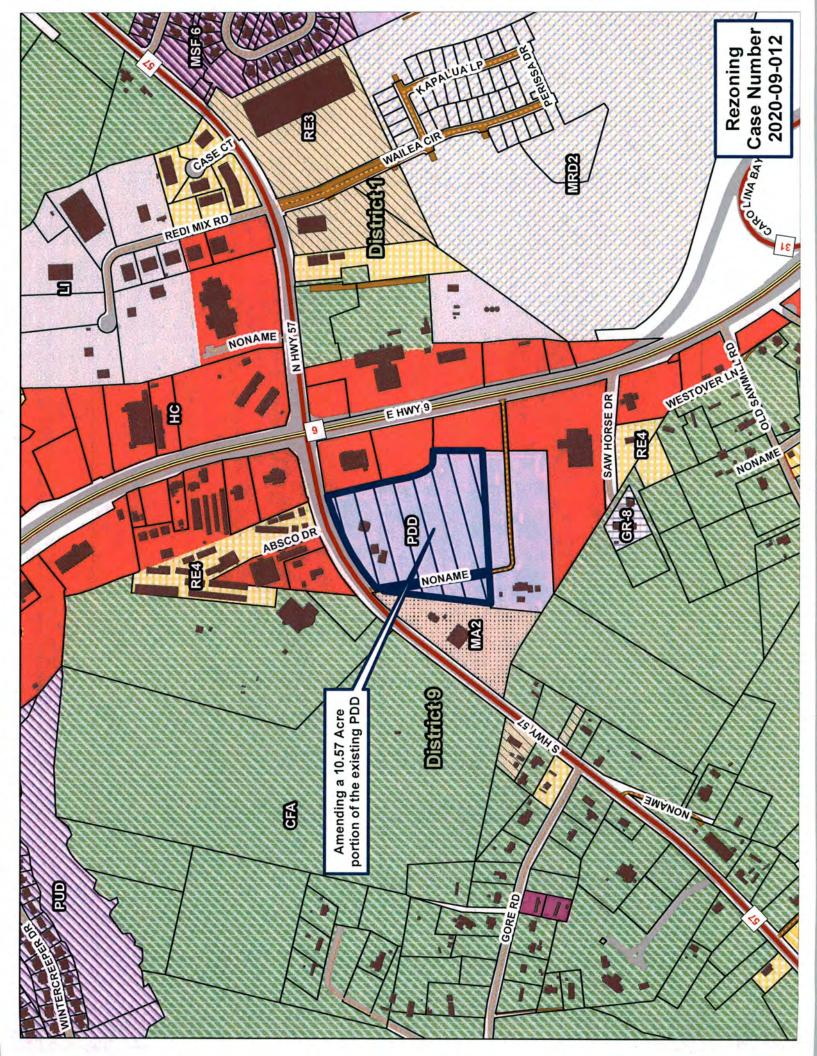
See Narrative

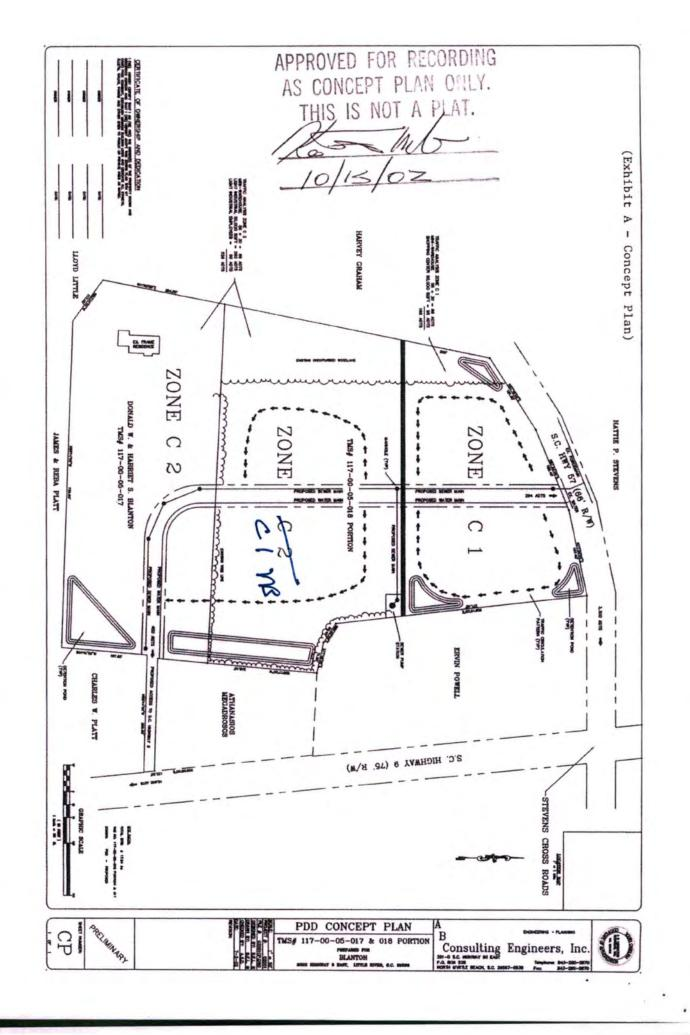
36' per 1/2 acre; not to exceed 120'

35

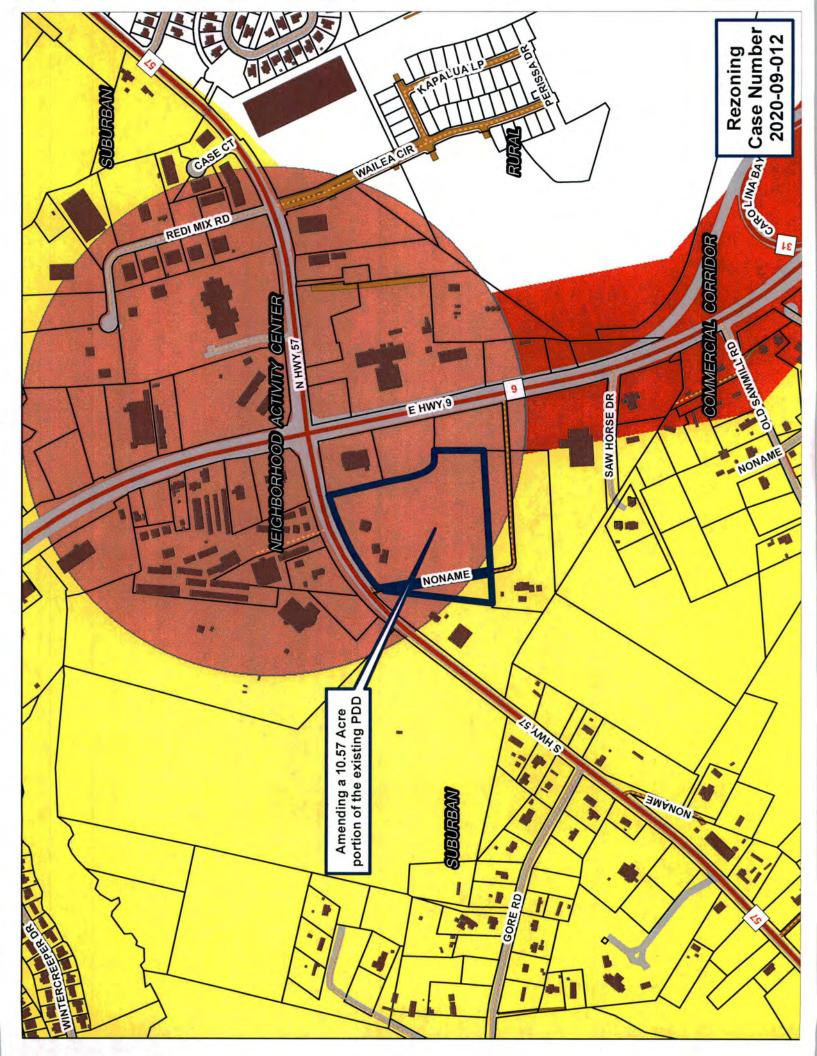
75

120









#### Ordinance 100-2020

#### STATE OF SOUTH CAROLINA

AN ORDINANCE TO APPROVE THE REQUEST TO AMEND THE OFFICIAL ZONING MAPS FOR HORRY COUNTY, SOUTH CAROLINA, SO AS TO REZONE PIN 31400000036 FROM COMMERCIAL FOREST AGRICULTURE (CFA) TO MULTI RESIDENTIAL THREE (MRD3)

WHEREAS, Ordinance Number 1-87 authorizes Horry Council to periodically amend the Official Zoning Maps for Horry County; and,

WHEREAS, a request has been filed to amend the maps for the above mentioned parcel of land; and,

WHEREAS, Horry County Council finds that the present zoning is not appropriate for the above mentioned parcel(s) of land; and,

WHEREAS, Horry County Council finds that the request to rezone the property from Commercial Forest Agriculture (CFA) to Multi Residential Three (MRD3) is in compliance with the Comprehensive Plan and the good of the public welfare and is a reasonable request:

**NOW THEREFORE** by the power and authority granted to the Horry County Council by the Constitution of the State of South Carolina and the powers granted to the County by the General Assembly of the State, it is ordained and enacted that:

- <u>Amendment of Official Zoning Maps of Horry County:</u> Parcel(s) of land identified by PIN 31400000036 and currently zoned Commercial Forest Agriculture (CFA) is herewith rezoned to Multi Residential Three (MRD3).
- 2) <u>Severability:</u> If a Section, Sub-section, or part of this Ordinance shall be deemed or found to conflict with a provision of South Carolina law, or other pre-emptive legal principle, then that Section, Sub-section or part of this Ordinance shall be deemed ineffective, but the remaining parts of this Ordinance shall remain in full force and effect.
- 3) <u>Conflict with Preceding Ordinances</u>: If a Section, Sub-section or provision of this Ordinance shall conflict with the provisions of a Section, Sub-section or part of a preceding Ordinance of Horry County, then the preceding Section, Sub-section or part shall be deemed repealed and no longer in effect.
- 4) Effective Date: This Ordinance shall become effective on Third Reading.
- AND IT IS SO ORDAINED, ENACTED AND ORDERED this\_

, 2020.

#### HORRY COUNTY COUNCIL

Johnny Gardner, Chairman

Harold G. Worley, District 1 Dennis DiSabato, District 3 Tyler Servant, District 5 Orton Bellamy, District 7 W. Paul Prince, District 9 Al Allen, District 11

Bill Howard, District 2 Gary Loftus, District 4 Cam Crawford, District 6 Johnny Vaught, District 8 Danny Hardee, District 10

day of

Attest:

Patricia S. Hartley, Clerk to Council



	nt G3 Engin	eering (Enor	gov # 050310)			Ber	oning Request	2020-09-010	
Applica			gov # 050310)				Rezoning Request #		
PIN	# 3140000	3140000036 Hwy 90 in Little River					County Council District # Staff Recommendation		
Site Locatio	Hwy 90 in								
Property Owne		Charles L Permenter & Drayda Hydeck					PC Recommendation		
Conta							Size (in acres) of Request		
ONING DIS	STRICTS	6	LOCATION I	NFOR	MATIO	N ADJA	CENT PR	OPERTIES	
Current Zoning	CFA		Flood and Info (proposed FEM	rmation	x	CF	A CFA	CFA	
Proposed Zoning	MRD3		Public Health & (EMS/fire)	& Safety in miles	1 (Fire)	CF	A Subjec Propert		
Proposed Use	Pasidential		Utilities		Public	LI	CFA	CFA	
r toposed ose	Residentia		Character of the Area		Residential				
OMMENTS									
Comprehensive Pla	an District: N	Mixed Use		Overlay	/Area Plar	: None			
		se Map support	s the urban density in a	a Mixed Us	se area just	outside of a Co	the SC 90 corrido mmunity Activity	Center.	
esidence which will mprovements to SC f the limits of future	open space is require an op 90 will need roadway exp	surrounded by paque landscap to be made inc pansion.	4-story buildings ringe e buffer equal to the se luding additional R/W,	a Mixed Us d by parkir etback and sidewalks	se area just ng. Adjacen privacy fer and turn lan	t outside of a Co nt land uses are nce. nes. Landscapi	ommunity Activity open fields and a	Center. single family	
esidence which will mprovements to SC of the limits of future A Design Modificatio	open space is require an op 90 will need roadway exp on is required	surrounded by paque landscap to be made inc pansion. for one point of	4-story buildings ringe e buffer equal to the se luding additional R/W, external access and a	a Mixed U: d by parkir etback and sidewalks ccompanie	se area just ng. Adjacen privacy fer and turn lan es this requ	t outside of a Co nt land uses are nce. nes. Landscapi est.	mmunity Activity open fields and a ng will need to be	Center. single family located outside	
esidence which will nprovements to SC f the limits of future Design Modificatio	open space is require an op 90 will need roadway exp on is required 0/1/2020 Fre	surrounded by paque landscap to be made inc pansion. for one point of d Earnhardt, W	4-story buildings ringe e buffer equal to the se luding additional R/W,	a Mixed U: d by parkir etback and sidewalks ccompanie	se area just ng. Adjacen privacy fer and turn lan es this requ	t outside of a Co nt land uses are nce. nes. Landscapi est.	mmunity Activity open fields and a ng will need to be	Center. single family located outside	
esidence which will nprovements to SC f the limits of future Design Modification ublic Comment: 1 vith traffic safety, ac	open space is require an op 90 will need roadway exp on is required 0/1/2020 Fre cess, and sto	surrounded by paque landscap to be made inc pansion. for one point of d Earnhardt, W prmwater.	4-story buildings ringer e buffer equal to the se luding additional R/W, external access and a ill White, and William E	a Mixed U: d by parkir etback and sidewalks ccompanie	se area just ng. Adjacen privacy fer and turn lan es this requ	t outside of a Co nt land uses are nce. nes. Landscapi est.	mmunity Activity open fields and a ng will need to be	Center. single family located outside	
esidence which will mprovements to SC f the limits of future Design Modification ublic Comment: 1 with traffic safety, ac RANSPORT	open space is require an op 90 will need roadway exp on is required 0/1/2020 Fre ccess, and sto A T I O N ps based on	surrounded by paque landscap to be made inc pansion. for one point of d Earnhardt, W prmwater.	4-story buildings ringer e buffer equal to the se luding additional R/W, external access and a ill White, and William E	a Mixed U: d by parkir etback and sidewalks accompanie E. Gordon,	se area just ng. Adjacen privacy fer and turn lan es this requ III spoke in	t outside of a Co nt land uses are nce. nes. Landscapi est.	mmunity Activity open fields and a ng will need to be	Center. single family located outside vere concerned	
esidence which will mprovements to SC f the limits of future Design Modification ublic Comment: 1 rith traffic safety, ac RANSPOR1 Daily Tri	open space is require an op 90 will need roadway exp on is required 0/1/2020 Fre ccess, and sto A T I O N ps based on based on cu Trips based	surrounded by paque landscap to be made inc pansion. for one point of d Earnhardt, W ormwater. I N F O R M existing use urrent zoning	4-story buildings ringer e buffer equal to the se luding additional R/W, external access and a ill White, and William E	a Mixed Us d by parkin etback and sidewalks accompanie E. Gordon, E. Gordon	se area just ng. Adjacen privacy fer and turn lan es this requ III spoke in	toutside of a Control land uses are loce. Ines. Landscapilest. opposition to the Conditions tion, OT (2019)	mmunity Activity open fields and a ng will need to be is request. They w	Center. single family located outside vere concerned Two Lane	
esidence which will mprovements to SC f the limits of future Design Modification ublic Comment: 1 rith traffic safety, ac R A N S P O R T Daily Tri / Max Daily Trips Projected Daily use / Max Daily	open space is require an op 90 will need roadway exp on is required 0/1/2020 Fre cess, and sto A T I O N ps based on based on cu Trips based	surrounded by paque landscap to be made inc pansion. for one point of d Earnhardt, W prmwater. I N F O R M existing use urrent zoning on proposed on proposed	4-story buildings ringer e buffer equal to the se luding additional R/W, e external access and a ill White, and William E A T I O N 0/500	a Mixed Us d by parkin etback and sidewalks accompanie E. Gordon, E. Gordon	se area just ng. Adjacer privacy fer and turn lar es this requ III spoke in sting Road Rd, Sta Fraffic AAD	toutside of a Control land uses are loce. Ines. Landscapilest. opposition to the Conditions tion, OT (2019)	mmunity Activity open fields and a ng will need to be is request. They w State, Paved, SC - 90, Stati 10500 AADT	Center. single family located outside vere concerned Two Lane	
esidence which will nprovements to SC f the limits of future Design Modificatio ublic Comment: 1 ith traffic safety, ac R A N S P O R 1 Daily Tri / Max Daily Trips Projected Daily use / Max Daily	open space is require an op 90 will need roadway exp on is required 0/1/2020 Fre cess, and sto A T I O N ps based on cu Trips based on Trips based on Trips based on	surrounded by baque landscap to be made inc bansion. for one point of d Earnhardt, W ormwater. I N F O R M existing use urrent zoning on proposed on proposed zoning)	4-story buildings ringer e buffer equal to the se luding additional R/W, e external access and a ill White, and William E A T I O N 0/500	a Mixed Us d by parkin etback and sidewalks accompanie E. Gordon, E. Gordon	se area just ng. Adjacer privacy fer and turn lar es this requ III spoke in sting Road Rd, Sta Fraffic AAD	toutside of a Control land uses are loce. Ines. Landscapilest. opposition to the Conditions tion, OT (2019)	mmunity Activity open fields and a ng will need to be is request. They w State, Paved, SC - 90, Stati 10500 AADT	Center. single family located outside vere concerned Two Lane	
esidence which will mprovements to SC f the limits of future Design Modification ublic Comment: 1 with traffic safety, ac RANSPORT Daily Tri / Max Daily Trips Projected Daily use / Max Daily	open space is require an op 90 will need roadway exp on is required 0/1/2020 Fre cess, and sto A T I O N ps based on cu Trips based on Trips based on Trips based on	surrounded by baque landscap to be made inc bansion. for one point of d Earnhardt, W ormwater. I N F O R M existing use urrent zoning on proposed on proposed zoning)	4-story buildings ringer e buffer equal to the se luding additional R/W, external access and a ill White, and William E A T I O N 0/500 1,440/1,440	a Mixed Us d by parkin etback and sidewalks accompanie E. Gordon, E. Gordon	se area just ng. Adjacer privacy fer and turn lar es this requ III spoke in sting Road Rd, Sta Fraffic AAE % Road C	toutside of a Control land uses are loce. Ines. Landscapilest. opposition to the Conditions tion, OT (2019)	mmunity Activity open fields and a ng will need to be is request. They w State, Paved, SC - 90, Stati 10500 AADT	Center. single family located outside vere concerned Two Lane	
esidence which will mprovements to SC if the limits of future Design Modificatio Public Comment: 1 vith traffic safety, ac R A N S P O R T Daily Tri / Max Daily Trips Projected Daily use / Max Daily	open space is require an op 90 will need roadway exp on is required 0/1/2020 Fre cess, and sto A T I O N ps based on cu Trips based on Trips based on Trips based on	surrounded by paque landscap to be made inconsion. for one point of d Earnhardt, Wormwater. I N F O R M existing use urrent zoning on proposed on proposed zoning) hprovements	4-story buildings ringer e buffer equal to the se luding additional R/W, external access and a ill White, and William E A T I O N 0/500 1,440/1,440	a Mixed Us d by parkir etback and sidewalks accompanie G. Gordon, Exis	se area just ng. Adjaced privacy fer and turn lad es this requ III spoke in sting Road Rd, Sta Fraffic AAE % Road C	toutside of a Control land uses are ace. Ines. Landscapinest. opposition to the Conditions tion, DT (2019) apacity	mmunity Activity open fields and a ng will need to be is request. They v State, Paved, SC - 90, Stati 10500 AADT 60-65%	Center. single family located outside vere concerned Two Lane on 226	
esidence which will mprovements to SC of the limits of future A Design Modificatio Public Comment: 1 with traffic safety, ac R A N S P O R T Daily Tri / Max Daily Trips Projected Daily use / Max Daily	ppen space is require an op 90 will need roadway exp on is required 0/1/2020 Fre ccess, and sto A T I O N ps based on based on cu Trips based Proposed Im A L S T A	surrounded by baque landscap to be made inc bansion. for one point of d Earnhardt, W mwater. I N F O R M existing use urrent zoning on proposed on proposed zoning) provements N D A R D S Requested	4-story buildings ringere e buffer equal to the sec luding additional R/W, a external access and a ill White, and William E A T I O N 0/500 1,440/1,440	a Mixed Us d by parkin etback and sidewalks accompanie E. Gordon, Exis	se area just ng. Adjacer privacy fer and turn lar es this requ III spoke in sting Road Rd, Sta Fraffic AAE % Road C	toutside of a Control land uses are not land uses are not land uses are not land so that the set of	mmunity Activity open fields and a ng will need to be is request. They v State, Paved, SC - 90, Stati 10500 AADT 60-65%	Center. single family located outside vere concerned Two Lane on 226	

Side Setback (in feet)

Rear Setback (in feet)

Bldg. Height (in feet)

Corner Side Setback (in feet)

15

30

20

120

25/10

60/25

40/15

35

25/10

60/25

40/15

35

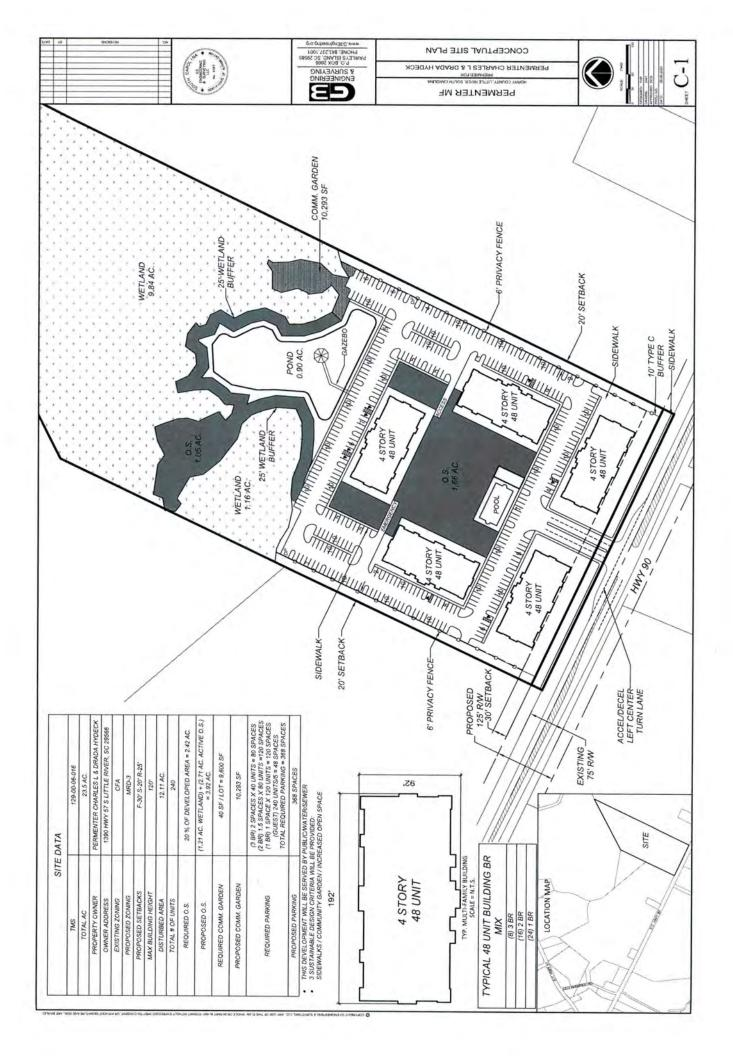
20

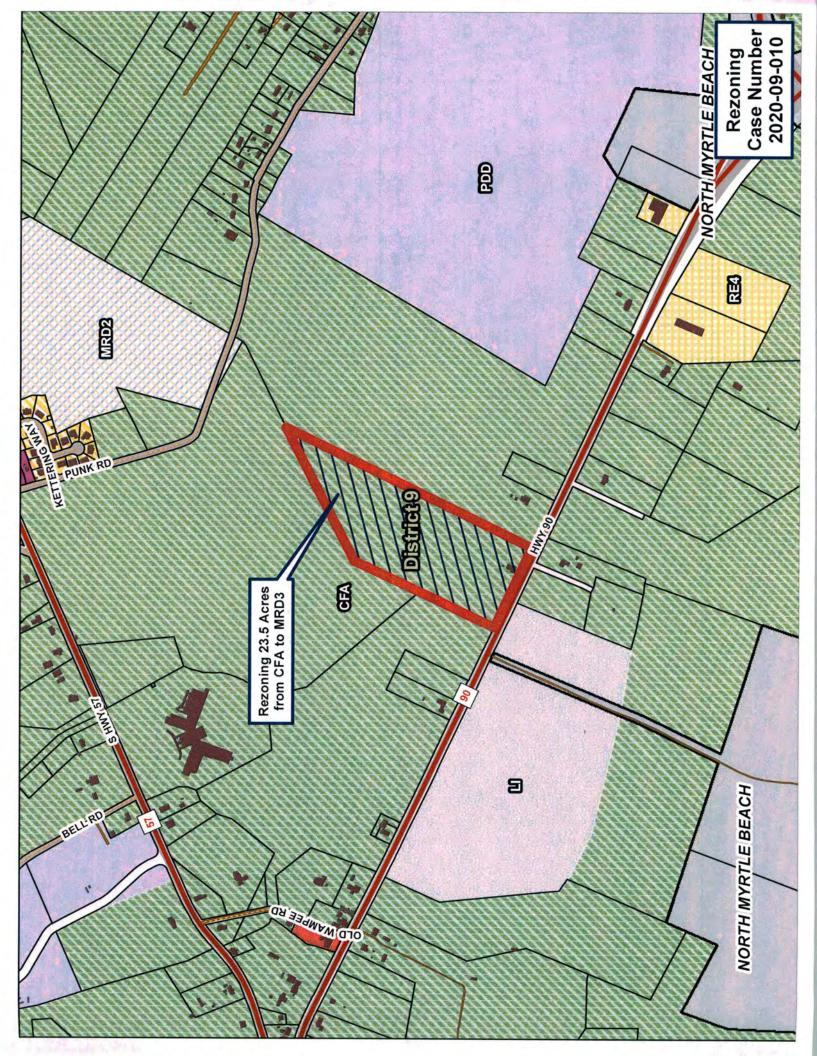
50

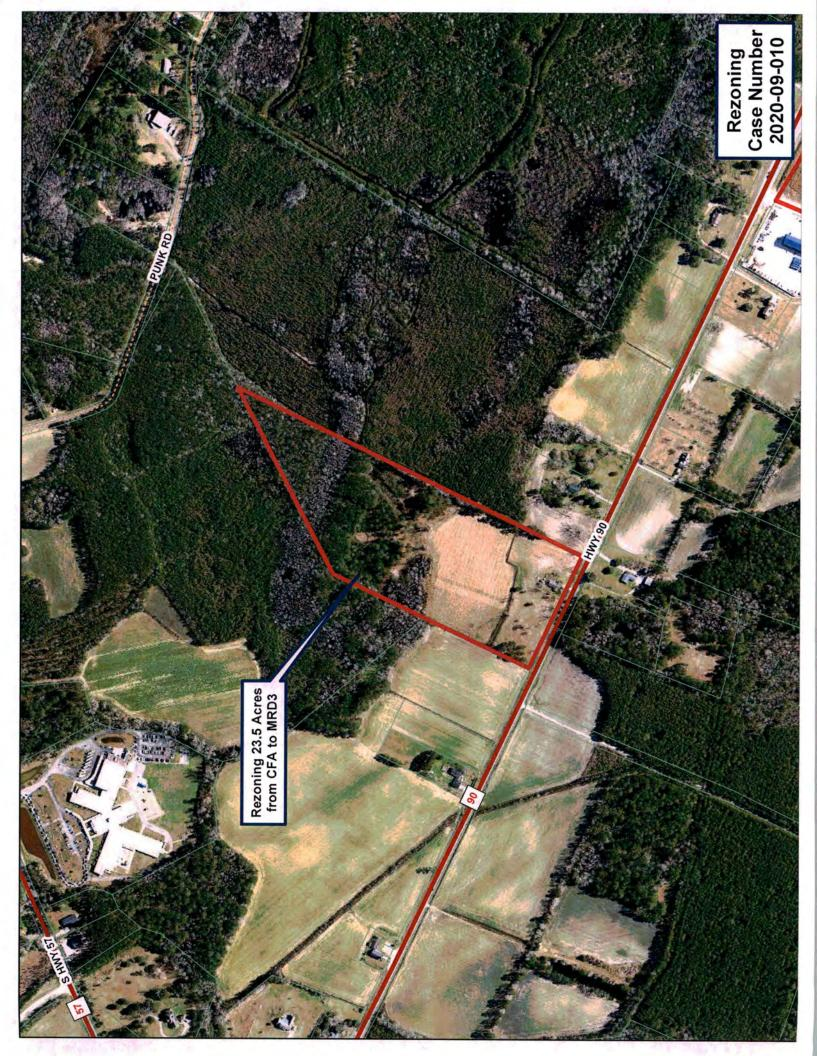
25

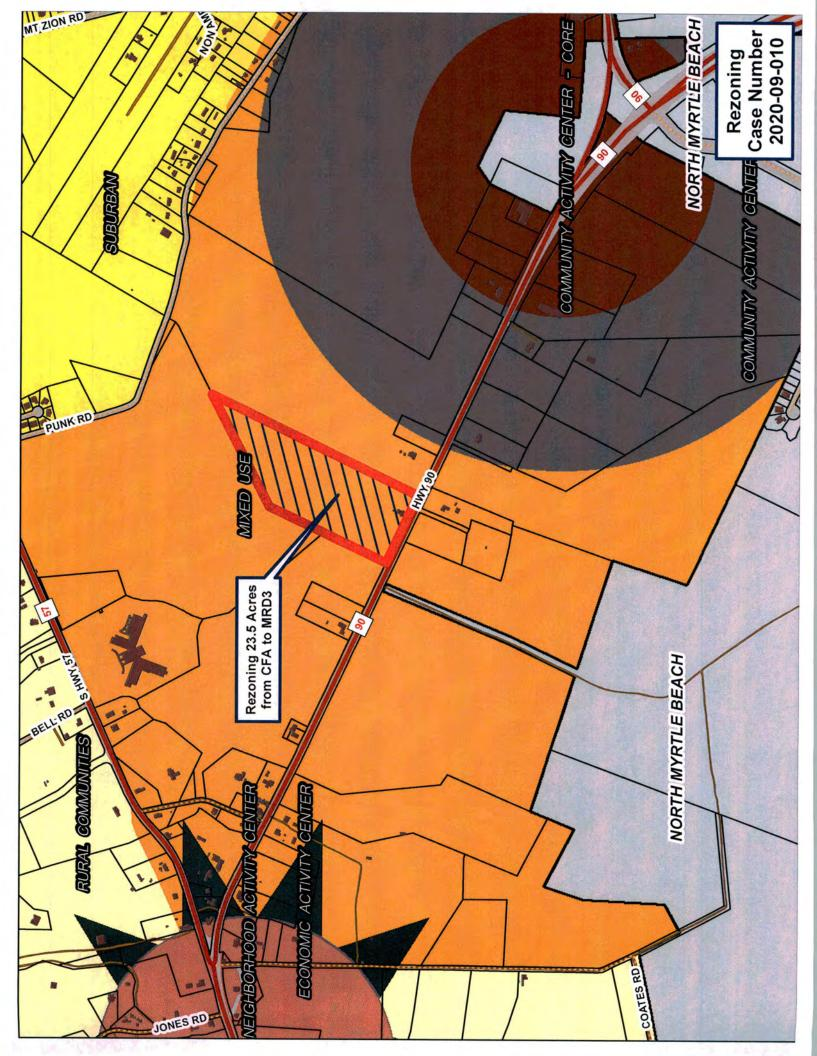
60

JPD









COUNTY OF HORRY

#### Ordinance 101-2020

2020.

#### STATE OF SOUTH CAROLINA

# AN ORDINANCE TO APPROVE THE REQUEST TO AMEND THE OFFICIAL ZONING MAPS FOR HORRY COUNTY, SOUTH CAROLINA, SO AS TO REZONE PIN 17700000011 FROM RESIDENTIAL (SF10) TO RESIDENTIAL (MSF10)

WHEREAS, Ordinance Number 1-87 authorizes Horry Council to periodically amend the Official Zoning Maps for Horry County; and,

WHEREAS, a request has been filed to amend the maps for the above mentioned parcel of land; and,

)

)

)

WHEREAS, Horry Council finds that the present zoning is not appropriate for the above mentioned parcel(s) of land; and,

WHEREAS, Horry County Council finds that the request to rezone the property from Residential (SF10) to Residential (MSF10) is in compliance with the Comprehensive Plan and the good of the public welfare and is a reasonable request:

**NOW THEREFORE** by the power and authority granted to the Horry Council by the Constitution of the State of South Carolina and the powers granted to the County by the General Assembly of the State, it is ordained and enacted that:

- <u>Amendment of Official Zoning Maps of Horry County:</u> Parcel(s) of land identified by PIN 17700000011 and currently zoned Residential (SF10) is herewith rezoned to Residential (MSF10).
- 2) <u>Severability:</u> If a Section, Sub-section, or part of this Ordinance shall be deemed or found to conflict with a provision of South Carolina law, or other pre-emptive legal principle, then that Section, Sub-section or part of this Ordinance shall be deemed ineffective, but the remaining parts of this Ordinance shall remain in full force and effect.
- 3) <u>Conflict with Preceding Ordinances</u>: If a Section, Sub-section or provision of this Ordinance shall conflict with the provisions of a Section, Sub-section or part of a preceding Ordinance of Horry County, then the preceding Section, Sub-section or part shall be deemed repealed and no longer in effect.
- 4) Effective Date: This Ordinance shall become effective on Third Reading.

AND IT IS SO ORDAINED, ENACTED AND ORDERED this

HORRY COUNTY COUNCIL

Johnny Gardner, Chairman

Harold G. Worley, District 1 Dennis DiSabato, District 3 Tyler Servant, District 5 Orton Bellamy, District 7 W. Paul Prince, District 9 Al Allen, District 11 Bill Howard, District 2 Gary Loftus, District 4 Cam Crawford, District 6 Johnny Vaught, District 8 Danny Hardee, District 10

day of

Attest:

Patricia S. Hartley, Clerk to Council

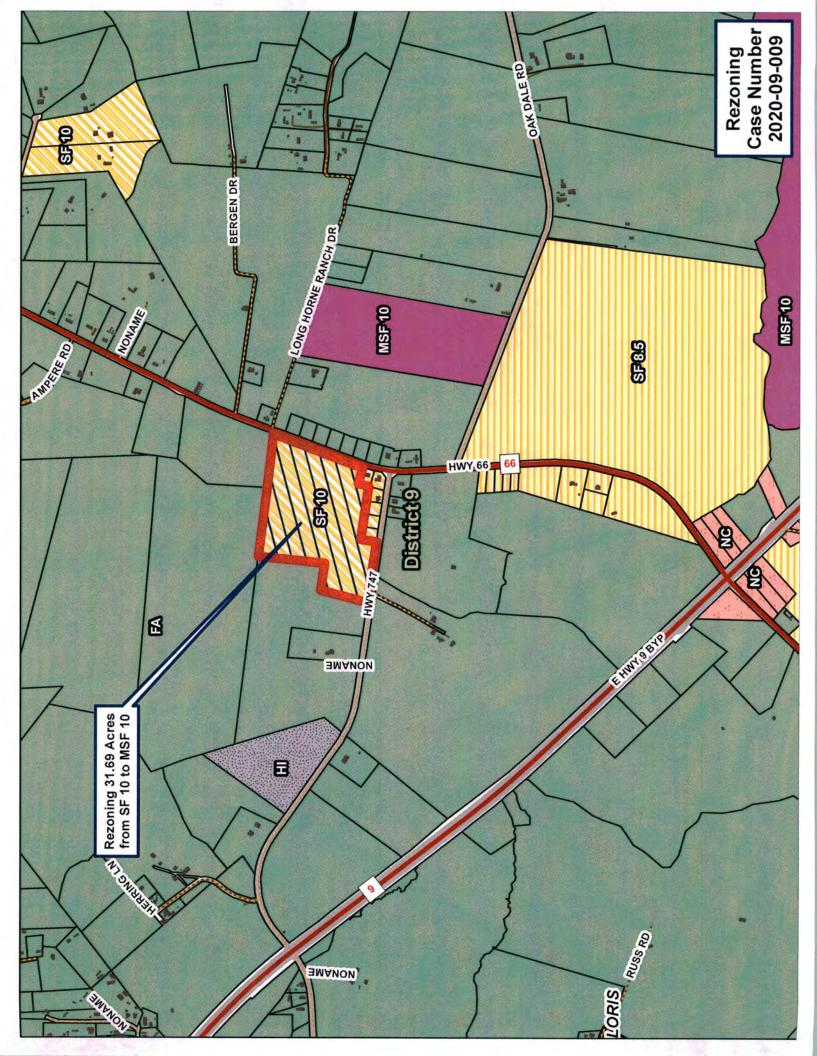
First Reading: October 20, 2020 Second Reading: Third Reading:

## Rezoning Review Sheet

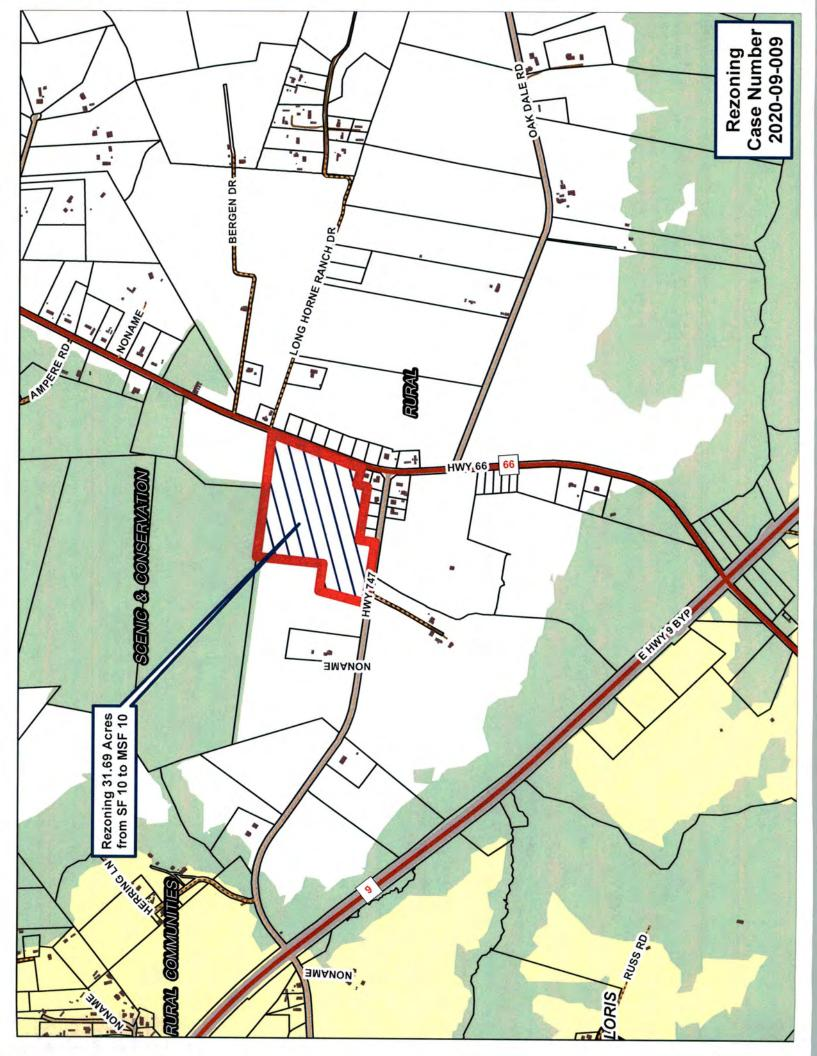


Applicar	t Venture Engineering Inc (Energov # 050333)				_	Rezoning Request #		# 2020-09-009
PIN	# 177000000	17700000011				County Council District #		# 9 - Prince
Site Location			Lada			Staff	Recommendatio	n Approval
Site Location Hwy 66 near Hwy 747			Lons			PC	Recommendatio	n Unanimous Approval
Property Owne Contac		LLC				Size (in	acres) of Reque	st 31.69
ONING DIS	TRICTS		LOCATION		MATI	ON ADJ	ACENT PR	OPERTIES
Current Zoning			LOCATION INFOR Flood and Wetland Information (proposed FEMA maps)			F/		FA
Proposed Zoning	MSF10		Public Health (EMS/fire	& Safety ) in miles	3.6 Fire	F/	Subje Proper	
Deserved line	Desidential			Utilities	Public	F/	A FA	SF10
Proposed Use	Residential		Character of	the Area	Residenti	al and Agricultura	al	
COMMENTS								
Comprehensive Pla	an District: Ru	ural / Scenic &	Conservation	Overla	ay/Area Pla	an: None		
approval in 2012 alth The current iteration stormwater pond and The applicant states updated prior to devi	of the plan has d there appears the boundary is elopment. The	lots) in 2006 (0 ovements did s 57 lots, the m s to be change s an approxim applicant will	Ord. 239-06). A porti not move forward at the ajority of which are lass to the wetland boun ation at this time as in need to create a land y required by Section	on of the c the time. arger than ndary sinc t has been scape eas	14,000 sf. e a recorde ditched an sement alo	The conceptual ad wetland bound ad drained for ag ng the lots frontin	1) was granted of plan does not inc ary in 2011 per F ricultural purpose g SC 66 to accor	construction plan lude any lat Book 251/294 s and will be nmodate the
The current iteration tormwater pond and the applicant states updated prior to devi- equired perimeter la ots fronting SC 66 8	of the plan has d there appears the boundary is elopment. The indscaping alor 747.	lots) in 2006 (0 ovements did s 57 lots, the m s to be change s an approxim applicant will ng the roadway	Ord. 239-06). A porti not move forward at majority of which are la to the wetland boun ation at this time as i need to create a land	on of the c the time. arger than ndary sinc t has been lscape eas 527 of the	14,000 sf. e a recorde ditched an sement alo e Zoning O	elopment (Phase The conceptual ed wetland bound ad drained for ag ng the lots frontin rdinance. SCDC	1) was granted of plan does not inc ary in 2011 per F icultural purpose g SC 66 to accor T will require sha	construction plan lude any lat Book 251/294 s and will be nmodate the
The current iteration tormwater pond and the applicant states updated prior to devi- equired perimeter la ots fronting SC 66 8 Public Comment: 1	of the plan has d there appears the boundary is elopment. The indscaping alor 747. 0/1/2020 There A T I O N I	lots) in 2006 (G ovements did s 57 lots, the m s to be change s an approxim applicant will ng the roadway e was no public N F O R M A	Ord. 239-06). A porti not move forward at a s to the wetland boun ation at this time as i need to create a land y required by Section	on of the c the time. arger than ndary sinc t has been lscape eas 527 of the	14,000 sf. e a recorde ditched an sement alo e Zoning O	elopment (Phase The conceptual ed wetland bound ad drained for ag ng the lots frontin rdinance. SCDC	1) was granted of plan does not inc ary in 2011 per F icultural purpose g SC 66 to accor T will require sha	construction plan lude any lat Book 251/294 s and will be nmodate the
The current iteration tormwater pond and the applicant states updated prior to devi- equired perimeter la ots fronting SC 66 8 Public Comment: 1	of the plan has d there appears the boundary is elopment. The indscaping alor 747. 0/1/2020 There A T I O N I ps based on e	Iots) in 2006 (G ovements did s 57 lots, the m s to be change s an approxim applicant will ng the roadway e was no public N F O R M A existing use	Ord. 239-06). A porti not move forward at a s to the wetland boun ation at this time as i need to create a land y required by Section	on of the c the time. arger than ndary sinc t has been lscape eas 527 of the was prese	14,000 sf. e a recorde ditched an sement alo e Zoning O	elopment (Phase The conceptual ed wetland bound ad drained for ag ng the lots frontin rdinance. SCDC	1) was granted of plan does not inc ary in 2011 per F icultural purpose g SC 66 to accor T will require sha	construction plan lude any lat Book 251/294 s and will be nmodate the red driveways for
Approval in 2012 alth The current iteration stormwater pond and the applicant states updated prior to dew equired perimeter la ots fronting SC 66 & Public Comment: 1 T R A N S P O R T Daily Tri	of the plan has d there appears the boundary is elopment. The indscaping alor 747. 0/1/2020 There A T I O N I ps based on e based on curr Trips based or	Iots) in 2006 (C ovements did s 57 lots, the m s to be change s an approxim applicant will ng the roadway e was no public N F O R M A existing use rent zoning n proposed	Ord. 239-06). A porti not move forward at s to the wetland bour ation at this time as i need to create a land y required by Section c input. Steve Powell	on of the c the time. arger than ndary sinc t has been lscape eas 527 of the was prese	14,000 sf. e a recorder o ditched ai esement alo e Zoning O ent to addro cisting Roa Rd, S Traffic A/	elopment (Phase The conceptual ed wetland bound nd drained for ag ng the lots frontir rdinance. SCDC	1) was granted of plan does not inc ary in 2011 per F ricultural purpose g SC 66 to accor T will require sha d concerns.	Internation plan lude any lat Book 251/294 s and will be nmodate the red driveways for
Projected Daily Max Daily Max Daily Max Daily Max Daily Max Daily Max Daily Max Daily	of the plan has d there appears the boundary is elopment. The indscaping alor 747. 0/1/2020 There A T I O N I ps based on e based on curr Trips based or	lots) in 2006 (C ovements did s 57 lots, the m s to be change s an approxim applicant will ng the roadway e was no public N F O R M A existing use rent zoning n proposed n proposed zoning)	Ord. 239-06). A porti not move forward at a s to the wetland boun ation at this time as i need to create a land y required by Section c input. Steve Powell A T I O N 0/456	on of the c the time. arger than ndary sinc t has been lscape eas 527 of the was prese	14,000 sf. e a recorder o ditched ai esement alo e Zoning O ent to addro cisting Roa Rd, S Traffic A/	elopment (Phase The conceptual ed wetland bound nd drained for ag ng the lots frontin rdinance. SCDC ess questions and ad Conditions tation, ADT (2019)	1) was granted of plan does not ind ary in 2011 per F icultural purpose g SC 66 to accor T will require sha d concerns.	Internation plan lude any lat Book 251/294 s and will be nmodate the red driveways for
pproval in 2012 alth he current iteration tormwater pond and he applicant states pdated prior to devi- equired perimeter la obts fronting SC 66 & Public Comment: 1 R A N S P O R 1 Daily Tri / Max Daily Trips Projected Daily use / Max Daily	of the plan has d there appears the boundary is elopment. The indscaping alor 747. 0/1/2020 There A T I O N I ps based on e based on curr Trips based on Trips based on Proposed Imp	lots) in 2006 (G ovements did s 57 lots, the m s to be change s an approxim applicant will ng the roadway e was no public N F O R M A existing use rent zoning n proposed zoning)	Ord. 239-06). A porti not move forward at a s to the wetland boun ation at this time as i need to create a land y required by Section c input. Steve Powell A T I O N 0/456	on of the c the time. arger than ndary sinc t has been lscape eas 527 of the was prese	14,000 sf. e a recorder o ditched ai esement alo e Zoning O ent to addro cisting Roa Rd, S Traffic A/	elopment (Phase The conceptual ed wetland bound nd drained for ag ng the lots frontin rdinance. SCDC ess questions and ad Conditions tation, ADT (2019)	1) was granted of plan does not ind ary in 2011 per F ricultural purpose g SC 66 to accor T will require sha d concerns.	Internation plan lude any lat Book 251/294 s and will be nmodate the red driveways for
pproval in 2012 alth he current iteration formwater pond and he applicant states pdated prior to devi- equired perimeter la tis fronting SC 66 & ublic Comment: 1 R A N S P O R 1 Daily Tri / Max Daily Trips Projected Daily use / Max Daily	of the plan has d there appears the boundary is elopment. The indscaping alor 747. 0/1/2020 There A T I O N I ps based on e based on curr Trips based on Trips based on Proposed Imp	lots) in 2006 (G ovements did s 57 lots, the m s to be change s an approxim applicant will ng the roadway e was no public N F O R M A existing use rent zoning n proposed zoning)	Ord. 239-06). A porti not move forward at a najority of which are la s to the wetland boun ation at this time as i need to create a land y required by Section c input. Steve Powell A T I O N 0/456 285/456	on of the c the time. arger than ndary sinc t has been scape eas 527 of the was prese	14,000 sf. e a recorder o ditched ai esement alo e Zoning O ent to addro cisting Roa Rd, S Traffic A/	elopment (Phase The conceptual ed wetland bound nd drained for ag ng the lots frontin rdinance. SCDC ess questions and ad Conditions tation, ADT (2019)	1) was granted of plan does not ind ary in 2011 per F ricultural purpose g SC 66 to accor T will require sha d concerns.	Internation plan lude any lat Book 251/294 s and will be nmodate the red driveways for
pproval in 2012 alth he current iteration formwater pond and he applicant states podted prior to devi- equired perimeter la ts fronting SC 66 8 ublic Comment: 1 R A N S P O R 1 Daily Tri / Max Daily Trips Projected Daily use / Max Daily	of the plan has d there appears the boundary is elopment. The indscaping alor 747. 0/1/2020 There A T I O N I ps based on e based on curr Trips based or Trips based or Proposed Imp A L S T A N	lots) in 2006 (G ovements did s 57 lots, the m s to be change s an approxim applicant will ng the roadway e was no public N F O R M A existing use rent zoning n proposed zoning) provements D A R D S Requested MSF10	Ord. 239-06). A porti not move forward at a najority of which are la s to the wetland boun ation at this time as i need to create a land y required by Section c input. Steve Powell A T I O N 0/456 285/456	on of the c the time. arger than ndary sinc t has been 527 of the was prese Ex Ex	14,000 sf. e a recorde diched an sement alo e Zoning O ent to addre tisting Roa Rd, S Traffic A/ % Road	elopment (Phase The conceptual ed wetland bound nd drained for ag ing the lots frontin rdinance. SCDC ess questions and ad Conditions tation, ADT (2019) Capacity Adjacent FA (com/res)	1) was granted of plan does not ind ary in 2011 per F icultural purpose g SC 66 to accor T will require sha d concerns. State, Paved S- 66, Statio 1100 AADT 10-15%	In the second se
pproval in 2012 alth he current iteration formwater pond and he applicant states podated prior to devi- equired perimeter la ts fronting SC 66 & ublic Comment: 1 RANSPORT Daily Tri / Max Daily Trips Projected Daily use / Max Daily I MENSION	of the plan has d there appears the boundary is elopment. The indscaping alor 747. 0/1/2020 There A T I O N I ps based on e based on curr Trips based on Proposed Imp A L S T A N	lots) in 2006 (C ovements did s 57 lots, the m s to be change s an approxim applicant will ing the roadway e was no public was no public n proposed n proposed zoning) provements D A R D S Requested MSF10 10000	Ord. 239-06). A porti not move forward at a so the wetland boun ation at this time as i need to create a land y required by Section c input. Steve Powell A T I O N 0/456 285/456 Current SF10 10000	on of the c the time. arger than ndary sinc t has been scape eas 527 of the was prese kas been scape eas 527 of the scape eas 527 of the been scape eas 527 of the scape eas 527	14,000 sf. e a recorder o ditched ai esement alo esement alo eant to addre cisting Roa Rd, S Traffic A/ % Road	elopment (Phase The conceptual ed wetland bound nd drained for ag ing the lots frontin rdinance. SCDC ess questions and ad Conditions tation, ADT (2019) Capacity Adjacent FA (com/res) 43560/21780	1) was granted of plan does not ind ary in 2011 per F icultural purpose g SC 66 to accor T will require sha d concerns. State, Paved S- 66, Statio 1100 AADT 10-15%	In the second se
pproval in 2012 alth he current iteration tormwater pond and he applicant states pdated prior to devi- equired perimeter la ots fronting SC 66 & 'ublic Comment: 1 'R A N S P O R T Daily Tri / Max Daily Trips Projected Daily use / Max Daily ' O I M E N S I O N	of the plan has d there appears the boundary is elopment. The indscaping alor 747. 0/1/2020 There A T I O N I ps based on curr Trips based on Proposed Imp A L S T A N	lots) in 2006 (G ovements did s 57 lots, the m s to be change s an approxim applicant will ng the roadway e was no public with roadway e was no public n proposed zoning) provements D A R D S Requested MSF10 10000 25	Ord. 239-06). A portinot move forward at a majority of which are liss to the wetland bount at this time as in need to create a land y required by Section c input. Steve Powell         A T I O N         0/456         285/456         Image: Current interval	on of the c the time. arger than ndary sinc. t has been lscape eas 527 of the was prese b Adja Adja SF 100	14,000 sf. e a recorded ditched an sement alo e Zoning O ent to addre tisting Roa Rd, S Traffic AJ % Road	elopment (Phase The conceptual ed wetland bound nd drained for ag ing the lots frontin rdinance. SCDC ess questions and ad Conditions tation, ADT (2019) Capacity Adjacent FA (com/res) 43560/21780 60/25	1) was granted of plan does not ind ary in 2011 per F icultural purpose g SC 66 to accor T will require sha d concerns. State, Paved S- 66, Statio 1100 AADT 10-15%	In the second se
Approval in 2012 alth The current iteration tormwater pond and The applicant states polated prior to deve equired perimeter la pots fronting SC 66 8 Public Comment: 1 TRANSPORT Daily Tri / Max Daily Trips Projected Daily use / Max Daily DIMENSION OIMENSION Ain. Lot Size (in squ Front Setback (in fee Side Setback (in fee	of the plan has d there appears the boundary is elopment. The indscaping alor 747. 0/1/2020 There A T I O N I ps based on e based on curr Trips based on Proposed Imp A L S T A N	lots) in 2006 (G ovements did s 57 lots, the m s to be change s an approxim applicant will ng the roadway e was no public N F O R M A existing use rent zoning n proposed zoning) D A R D S Requested MSF10 10000 25 10	Drd. 239-06). A portination of move forward at a majority of which are list to the wetland bour ation at this time as inneed to create a land y required by Section         c input. Steve Powell         A T I O N         0/456         285/456         Image: SF10         Image: SF10 <td>on of the c the time. arger than ndary sinc t has been scape eas 527 of the was prese Ex Ex Adja</td> <td>14,000 sf. e a recorded a diched an sement alo e Zoning O ent to addred cisting Roa Rd, S Traffic A/ % Road</td> <td>elopment (Phase The conceptual ed wetland bound nd drained for ag ing the lots frontin rdinance. SCDC ess questions and ad Conditions tation, ADT (2019) Capacity Adjacent FA (com/res) 43560/21780 60/25 25/10</td> <td>1) was granted of plan does not inc ary in 2011 per F icultural purpose g SC 66 to accor T will require sha d concerns. State, Paveo S- 66, Statio 1100 AADT 10-15%</td> <td>In the second se</td>	on of the c the time. arger than ndary sinc t has been scape eas 527 of the was prese Ex Ex Adja	14,000 sf. e a recorded a diched an sement alo e Zoning O ent to addred cisting Roa Rd, S Traffic A/ % Road	elopment (Phase The conceptual ed wetland bound nd drained for ag ing the lots frontin rdinance. SCDC ess questions and ad Conditions tation, ADT (2019) Capacity Adjacent FA (com/res) 43560/21780 60/25 25/10	1) was granted of plan does not inc ary in 2011 per F icultural purpose g SC 66 to accor T will require sha d concerns. State, Paveo S- 66, Statio 1100 AADT 10-15%	In the second se
Approval in 2012 alth The current iteration tormwater pond and the applicant states updated prior to devi- equired perimeter la ots fronting SC 66 & Public Comment: 1 TRANSPORT Daily Tri / Max Daily Trips Projected Daily use / Max Daily DIMENSION DIMENSION Ann. Lot Size (in squ Front Setback (in fee Side Setback (in fee Corner Side Setback	of the plan has d there appears the boundary is elopment. The indscaping alor 747. 0/1/2020 There A T I O N I ps based on e based on curr Trips based on Proposed Imp A L S T A N Jare feet) et) tk (in feet)	lots) in 2006 (G ovements did s 57 lots, the m s to be change s an approxim applicant will ing the roadway e was no public was no public n proposed n proposed coning) D A R D S Requested MSF10 10000 25 10 15	Ord. 239-06). A portination of move forward at a majority of which are lines to the wetland bountation at this time as inneed to create a land y required by Section         c input. Steve Powell         A T I O N         0/456         285/456         Image: Current         SF10         10000         25         10         15	on of the c the time. arger than ndary sinc. t has been scape eas 527 of the was prese b b b c c c c c c c c c c c c c c c c	14,000 sf. e a recorder o ditched ai esement alo esement alo eant to addre cisting Roa Rd, S Traffic A/ % Road acent 10 5 5 5 5	elopment (Phase The conceptual ed wetland bound and drained for ag ing the lots frontin rdinance. SCDC ess questions and ad Conditions tation, ADT (2019) Capacity Adjacent FA (com/res) 43560/21780 60/25 25/10 15	1) was granted of plan does not inc ary in 2011 per F icultural purpose g SC 66 to accor T will require sha d concerns. State, Paveo S- 66, Statio 1100 AADT 10-15%	In the second se
approval in 2012 alth The current iteration stormwater pond and The applicant states updated prior to dew required perimeter la ots fronting SC 66 & Public Comment: 1 T R A N S P O R T Daily Tri / Max Daily Trips Projected Daily use / Max Daily	of the plan has d there appears the boundary is elopment. The indscaping alor 747. 0/1/2020 There A T I O N I ps based on e based on curr Trips based on Proposed Imp A L S T A N Jare feet) et) tk (in feet)	lots) in 2006 (G ovements did s 57 lots, the m s to be change s an approxim applicant will ng the roadway e was no public N F O R M A existing use rent zoning n proposed zoning) D A R D S Requested MSF10 10000 25 10	Drd. 239-06). A portination of move forward at a majority of which are list to the wetland bour ation at this time as inneed to create a land y required by Section         c input. Steve Powell         A T I O N         0/456         285/456         Image: SF10         Image: SF10 <td>on of the c the time. arger than ndary sinc t has been 527 of the was prese b Adja C SF 100 20 110 100 100 100 100 100 100 100</td> <td>14,000 sf. e a recorded a diched an sement alo e Zoning O ent to addred cisting Roa Rd, S Traffic A/ % Road</td> <td>elopment (Phase The conceptual ed wetland bound nd drained for ag ing the lots frontin rdinance. SCDC ess questions and ad Conditions tation, ADT (2019) Capacity Adjacent FA (com/res) 43560/21780 60/25 25/10</td> <td>1) was granted of plan does not inc ary in 2011 per F icultural purpose g SC 66 to accor T will require sha d concerns. State, Paveo S- 66, Statio 1100 AADT 10-15%</td> <td>In the second se</td>	on of the c the time. arger than ndary sinc t has been 527 of the was prese b Adja C SF 100 20 110 100 100 100 100 100 100 100	14,000 sf. e a recorded a diched an sement alo e Zoning O ent to addred cisting Roa Rd, S Traffic A/ % Road	elopment (Phase The conceptual ed wetland bound nd drained for ag ing the lots frontin rdinance. SCDC ess questions and ad Conditions tation, ADT (2019) Capacity Adjacent FA (com/res) 43560/21780 60/25 25/10	1) was granted of plan does not inc ary in 2011 per F icultural purpose g SC 66 to accor T will require sha d concerns. State, Paveo S- 66, Statio 1100 AADT 10-15%	In the second se









COUNTY OF HORRY

#### Ordinance 102-2020

#### STATE OF SOUTH CAROLINA

AN ORDINANCE TO APPROVE THE REQUEST TO AMEND THE OFFICIAL ZONING MAPS FOR HORRY COUNTY, SOUTH CAROLINA, SO AS TO REZONE PIN 29905040002 FROM LIMITED FOREST AGRICULTURE (LFA) TO RESIDENTIAL (SF14.5)

WHEREAS, Ordinance Number 1-87 authorizes Horry County Council to periodically amend the Official Zoning Maps for Horry County; and,

WHEREAS, a request has been filed to amend the maps for the above mentioned parcel of land; and,

)

WHEREAS, Horry County Council finds that the present zoning is not appropriate for the above mentioned parcel(s) of land; and,

WHEREAS, Horry Council finds that the request to rezone the property from Limited Forest Agriculture (LFA) to Residential (SF14.5) is in compliance with the Comprehensive Plan and the good of the public welfare and is a reasonable request:

**NOW THEREFORE** by the power and authority granted to the Horry County Council by the Constitution of the State of South Carolina and the powers granted to the County by the General Assembly of the State, it is ordained and enacted that:

- <u>Amendment of Official Zoning Maps of Horry County:</u> Parcel(s) of land identified by PIN 29905040002 and currently zoned Limited Forest Agriculture (LFA) is herewith rezoned to Residential (SF14.5).
- 2) <u>Severability:</u> If a Section, Sub-section, or part of this Ordinance shall be deemed or found to conflict with a provision of South Carolina law, or other pre-emptive legal principle, then that Section, Sub-section or part of this Ordinance shall be deemed ineffective, but the remaining parts of this Ordinance shall remain in full force and effect.
- 3) <u>Conflict with Preceding Ordinances</u>: If a Section, Sub-section or provision of this Ordinance shall conflict with the provisions of a Section, Sub-section or part of a preceding Ordinance of Horry County, then the preceding Section, Sub-section or part shall be deemed repealed and no longer in effect.
- 4) Effective Date: This Ordinance shall become effective on Third Reading.
- AND IT IS SO ORDAINED, ENACTED AND ORDERED this\_

\_day of \_\_\_\_\_, 2020.

#### HORRY COUNTY COUNCIL

Johnny Gardner, Chairman

Harold G. Worley, District 1 Dennis DiSabato, District 3 Tyler Servant, District 5 Orton Bellamy, District 7 W. Paul Prince, District 9 Al Allen, District 11 Bill Howard, District 2 Gary Loftus, District 4 Cam Crawford, District 6 Johnny Vaught, District 8 Danny Hardee, District 10

Attest:

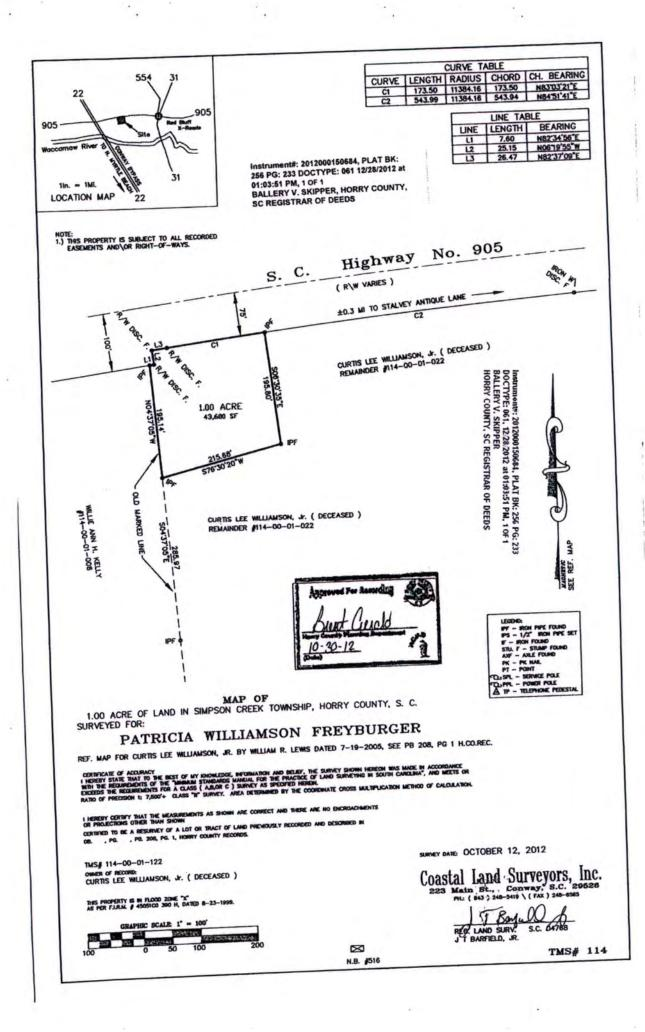
Patricia S. Hartley, Clerk to Council

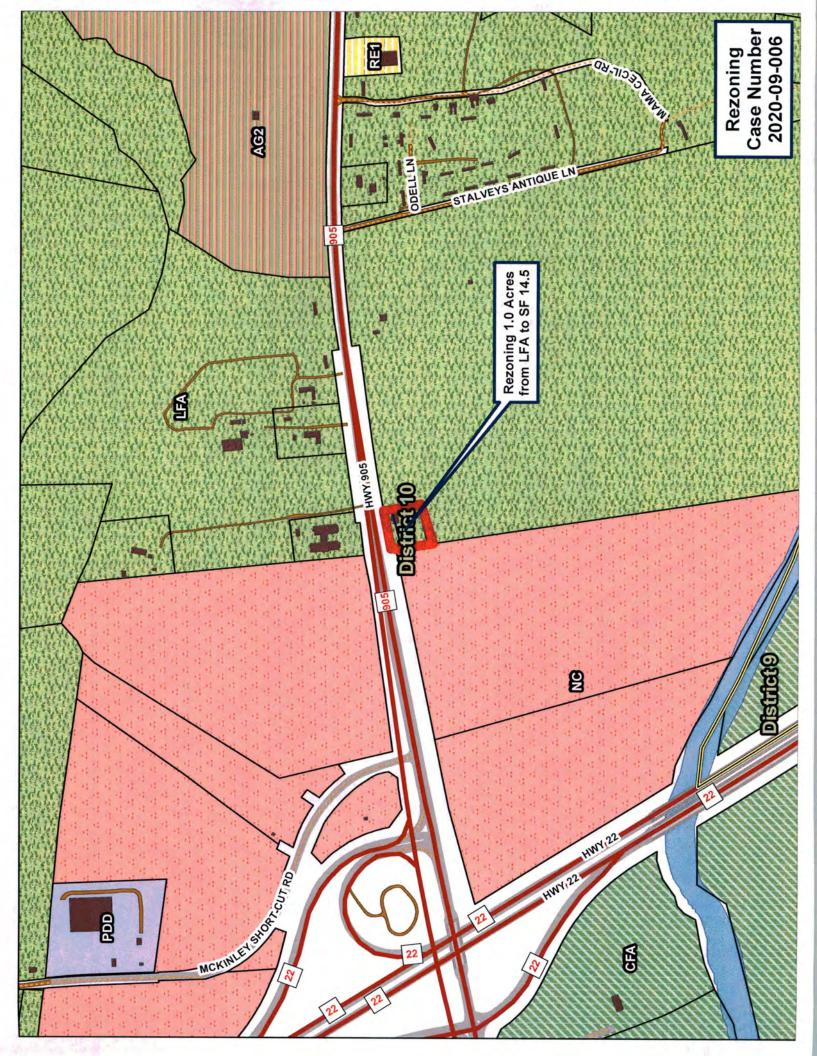
First Reading: October 20, 2020 Second Reading: Third Reading:

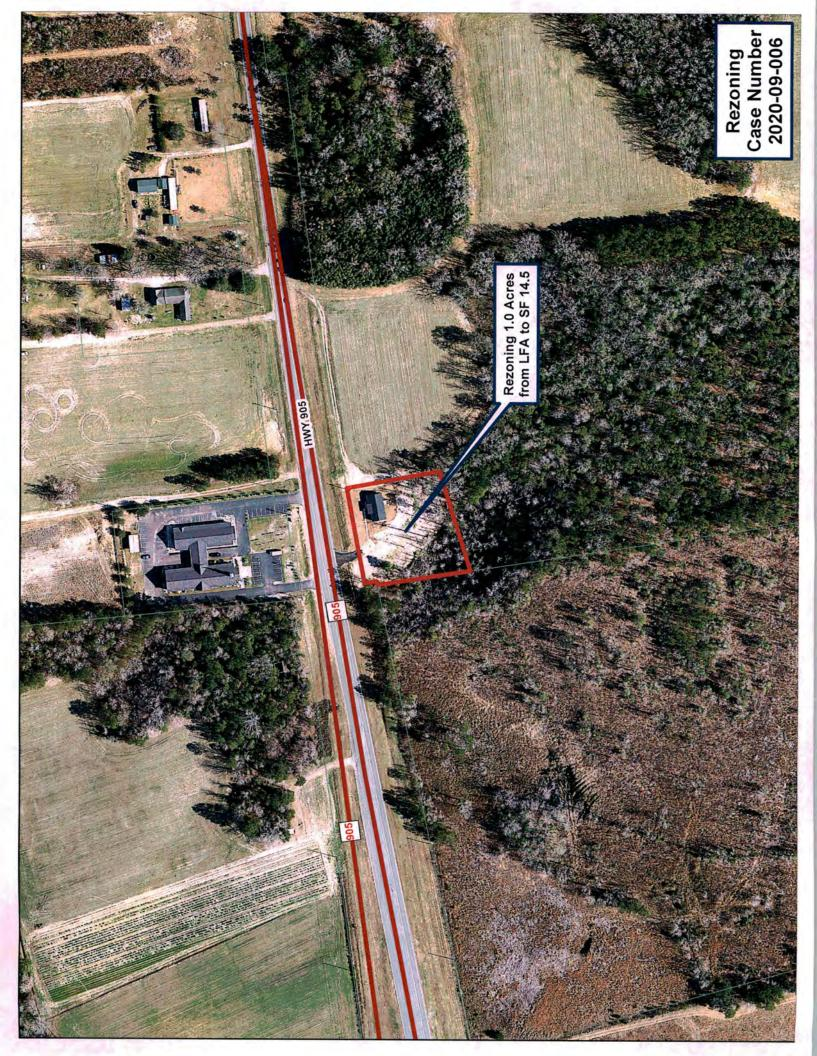
#### Rezoning Review Sheet

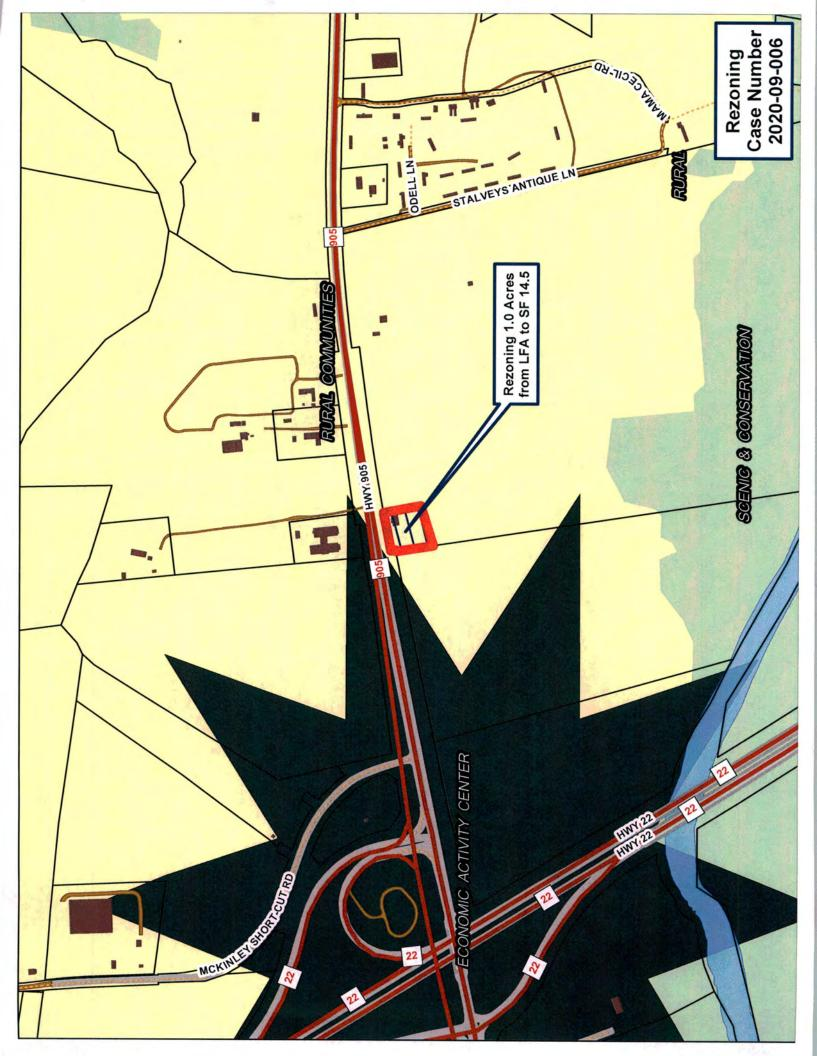


Applica	nt Todd Huffste	Todd Huffstetler (Energov # 050294)				Re	Rezoning Request #	
PIN	# 2990504000	29905040002			County	County Council District #		
Site Locatio	tion Off Hwy 905 near Hwy 22 in Conway				Staff		Recommendatio	n Approval
Property Owne					PC		Recommendatio	n Unanimous Approval
Contac		fstetler ETAL	-		_	Size (in	acres) of Reques	st 1
ZONING DIS	TRICTS		LOCATION	NEOR	MATIC		ACENT PR	OPERTIES
Current Zoning			LOCATION INFORMATIC Flood and Wetland Information (proposed FEMA maps)		N		LFA	
Proposed Zoning	SF14.5		Public Health & (EMS/fire)		1 (Fire)	N	C Subjec	
Dramoard U.a.	Desidential			Utilities	Public	N	C LFA	LFA
Proposed Use	Residential		Character of t	he Area	Residentia	al & Commercial		
COMMENTS								
Comprehensive Pla	an District: Run	al Communitie	es	Overla	v/Area Pla	an: Veterans Hw	v Overlav	
property for family. S across from Pleasan approximately ½ mile Depending on how th allowing multiple end The property is locat abuts existing Neighl	SF14.5 allows fo t Hill Missionary e to the west. ne applicant sub croachment perm ed in close proxi borhood Comme	or 14,500 sf lot Baptist Church divides the pro- nits. imity to an Ecc ercial (NC) zor	is for single-family det ch. Adjacent land use operty, SCDOT could onomic Activity Cente ning which allows 10,0	tached sti es are fore require t or on the F 000 sf res	ck built hol est and agr he use of a future Land idential lot	mes. The proper iculture, and the shared driveway d Use Map which s as a permitted	ty is located on S SC 905 and SC 2 y to access multip	C 905 directly 2 intersection is le lots instead of
property for family. 3 across from Pleasan approximately ½ mile Depending on how th allowing multiple end The property is locat abuts existing Neigh Public Comment: 1	SF14.5 allows fo t Hill Missionary e to the west. the applicant sub stroachment perm ed in close proxi borhood Comme 0/1/2020 There	or 14,500 sf lot Baptist Church divides the pro- nits. imity to an Eco ercial (NC) zor was no public	is for single-family det ch. Adjacent land use operty, SCDOT could onomic Activity Cente ning which allows 10,0 input. Todd Huffstetle	tached sti es are fore require t or on the F 000 sf res	ck built hol est and agr he use of a future Land idential lot	mes. The proper iculture, and the shared driveway d Use Map which s as a permitted	ty is located on S SC 905 and SC 2 y to access multip	C 905 directly 2 intersection is le lots instead of
across from Pleasan approximately ½ mike Depending on how the allowing multiple encount The property is locat abuts existing Neigh Public Comment: 1	SF14.5 allows fo t Hill Missionary e to the west. the applicant sub- croachment perm ed in close proxi- borhood Comme 0/1/2020 There MATION IN ps based on exi-	or 14,500 sf lot Baptist Church divides the pro- nits. imity to an Ecc ercial (NC) zor was no public N F O R M A isting use	is for single-family det ch. Adjacent land use operty, SCDOT could onomic Activity Cente ning which allows 10,0 input. Todd Huffstetle	tached sti es are fore require t or on the F 000 sf res er explain	ck built hol est and agr he use of a future Land idential lot ed his requ	mes. The proper iculture, and the shared driveway d Use Map which s as a permitted	ty is located on S SC 905 and SC 2 y to access multip	C 905 directly 2 intersection is le lots instead of oning. Also it
property for family. S across from Pleasan approximately ½ mike Depending on how the allowing multiple end The property is locat abuts existing Neigh Public Comment: 1	SF14.5 allows fo t Hill Missionary e to the west. the applicant sub- croachment perm ed in close proxi- borhood Comme 0/1/2020 There MATION IN ps based on ex- based on currer frips based on	or 14,500 sf lot Baptist Church divides the pro- nits. imity to an Eco ercial (NC) zor was no public N F O R M A isting use ent zoning	is for single-family det ch. Adjacent land use operty, SCDOT could onomic Activity Cente ning which allows 10,0 input. Todd Huffstetle TION	tached sti es are fore require the or on the F 000 sf res er explain	ck built hol est and agr he use of a Future Land idential lot ed his requ sting Roa Rd, St	mes. The proper iculture, and the shared driveway d Use Map which s as a permitted lest. d Conditions tation, DT (2019)	ty is located on S SC 905 and SC 2 y to access multip supports the rezo use.	C 905 directly 2 intersection is le lots instead of oning. Also it , Two-Lane
property for family. S across from Pleasan approximately ½ mike Depending on how the allowing multiple end The property is locat abuts existing Neigh Public Comment: 1 T R A N S P O R T Daily Trip / Max Daily Trips Projected Daily T use / Max Daily T	SF14.5 allows fo t Hill Missionary e to the west. the applicant sub- croachment perm ed in close proxi- borhood Comme 0/1/2020 There MATION IN ps based on ex- based on currer frips based on	v F O R M A isting use proposed zoning)	is for single-family det ch. Adjacent land use operty, SCDOT could onomic Activity Cente ning which allows 10,0 input. Todd Huffstetle TION 8/200	tached sti es are fore require the or on the F 000 sf res er explain	ck built hol est and agr he use of a Future Land idential lot ed his requ sting Roa Rd, St Traffic AA	mes. The proper iculture, and the shared driveway d Use Map which s as a permitted lest. d Conditions tation, DT (2019)	ty is located on S SC 905 and SC 2 y to access multip supports the rezu use. State, Paved SC 905, Stati 4800 AADT	C 905 directly 2 intersection is le lots instead of oning. Also it , Two-Lane
oroperty for family. S across from Pleasan approximately ½ mile Depending on how th allowing multiple end The property is locat abuts existing Neigh Public Comment: 1 T R A N S P O R T Daily Trip / Max Daily Trips Projected Daily T use / Max Daily T	SF14.5 allows fo t Hill Missionary e to the west. The applicant sub- broachment perm ed in close proxi- borhood Comme 0/1/2020 There of A T I O N I N ps based on ex- based on curre frips based on Frips based on Proposed Impro-	ovements	is for single-family det ch. Adjacent land use operty, SCDOT could onomic Activity Cente ning which allows 10,0 input. Todd Huffstetle TION 8/200	tached sti es are fore require the or on the F 000 sf res er explain	ck built hol est and agr he use of a Future Land idential lot ed his requ sting Roa Rd, St Traffic AA	mes. The proper iculture, and the shared driveway d Use Map which s as a permitted lest. d Conditions tation, DT (2019)	ty is located on S SC 905 and SC 2 y to access multip supports the rezu use. State, Paved SC 905, Stati 4800 AADT	C 905 directly 2 intersection is le lots instead of oning. Also it , Two-Lane
oroperty for family. S across from Pleasan approximately ½ mile Depending on how th allowing multiple end The property is locat abuts existing Neigh Public Comment: 1 T R A N S P O R T Daily Trip / Max Daily Trips Projected Daily T use / Max Daily T	SF14.5 allows fo t Hill Missionary e to the west. The applicant sub- broachment perm ed in close proxi- borhood Comme 0/1/2020 There of A T I O N I N ps based on ex- based on curre frips based on Frips based on Proposed Impro-	ovements	is for single-family det ch. Adjacent land use operty, SCDOT could onomic Activity Cente ning which allows 10,0 input. Todd Huffstetle TION 8/200	tached sti es are fore require the or on the F 000 sf res er explain	ck built hol est and agr he use of a Future Land idential lot ed his requ ssting Roa Rd, St Traffic AA % Road	mes. The proper iculture, and the shared driveway d Use Map which s as a permitted lest. d Conditions tation, DT (2019)	ty is located on S SC 905 and SC 2 y to access multip supports the rezu use. State, Paved SC 905, Stati 4800 AADT	C 905 directly 2 intersection is le lots instead of oning. Also it , Two-Lane
oroperty for family. S across from Pleasan approximately ½ mile Depending on how th allowing multiple end The property is locat abuts existing Neigh Public Comment: 1 T R A N S P O R T Daily Trip / Max Daily Trips Projected Daily T use / Max Daily T	SF14.5 allows fo t Hill Missionary e to the west. The applicant sub- broachment perm ed in close proxi- borhood Comme 0/1/2020 There 0/1/2020 There The based on ex- based on curre frips based on Frips based on Proposed Impro-	ovements	is for single-family det ch. Adjacent land use operty, SCDOT could onomic Activity Cente ning which allows 10,0 input. Todd Huffstetle T I O N B/200	tached sti es are fore require t or on the F 000 sf res er explain	ck built hol est and agr he use of a future Land idential lot ed his requ sting Roa Rd, St Traffic AA % Road cent	mes. The proper iculture, and the shared driveway d Use Map which s as a permitted lest. d Conditions tation, DT (2019) Capacity	ty is located on S SC 905 and SC 2 y to access multip supports the rezu use. State, Paved SC 905, Stati 4800 AADT 25-30%	C 905 directly 2 intersection is le lots instead of oning. Also it , Two-Lane ion 252
oroperty for family. S across from Pleasan approximately ½ mile Depending on how the allowing multiple end The property is locat abuts existing Neigh Public Comment: 1 T R A N S P O R T Daily Trip / Max Daily Trips Projected Daily T use / Max Daily T O I M E N S I O N	SF14.5 allows for t Hill Missionary e to the west. The applicant sub- proachment perm ed in close proxi- borhood Comme 0/1/2020 There of A T I O N I N ps based on ex- based on currer Trips based on Frips based on Proposed Impre- A L S T A N I	ovements D A R D S Requested	s for single-family det ch. Adjacent land use operty, SCDOT could onomic Activity Cente ning which allows 10,0 input. Todd Huffstetle T I O N B/200 24/24	tached sti es are fore require t er on the F 000 sf res er explain Exi	ck built hol est and agr he use of a future Land idential lot ed his requ sting Roa Rd, St Traffic AA % Road cent	mes. The proper iculture, and the a shared driveway d Use Map which s as a permitted lest. d Conditions tation, DT (2019) Capacity Adjacent	ty is located on S SC 905 and SC 2 y to access multip supports the rezu use. State, Paved SC 905, Stati 4800 AADT 25-30%	C 905 directly 2 intersection is le lots instead of oning. Also it , Two-Lane ion 252
Across from Pleasan approximately ½ mile Depending on how the allowing multiple end The property is locat abuts existing Neigh Public Comment: 1 TRANSPORT Daily Trip / Max Daily Trips Projected Daily T use / Max Daily T	SF14.5 allows for t Hill Missionary e to the west. The applicant sub- croachment perm ed in close proxi- borhood Comme 0/1/2020 There of A T I O N I N ps based on currer Trips based on currer Trips based on Proposed Impro- A L S T A N I are feet)	ovements Contents Papers of lot Papers of lot P	is for single-family det ch. Adjacent land use operty, SCDOT could phomic Activity Centening which allows 10,0 input. Todd Huffstetle TION 8/200 24/24 Current LFA	tached sti es are fore require t ron the F 000 sf res er explain Exi Adjac	ck built hol est and agr he use of a future Land idential lot ed his requ sting Roa Rd, St Traffic AA % Road of cent A 60	mes. The proper iculture, and the shared driveway d Use Map which s as a permitted rest. d Conditions ration, DT (2019) Capacity Adjacent NC	ty is located on S SC 905 and SC 2 y to access multip supports the rezu use. State, Paved SC 905, Stati 4800 AADT 25-30%	C 905 directly 2 intersection is le lots instead of oning. Also it , Two-Lane ion 252
oroperty for family. S across from Pleasan approximately ½ mile Depending on how the allowing multiple end The property is locat abuts existing Neighl Public Comment: 1 T R A N S P O R T Daily Trip / Max Daily Trips Projected Daily Trips Projected Daily Trips O I M E N S I O N Min. Lot Size (in sque Front Setback (in fer	SF14.5 allows for t Hill Missionary e to the west. The applicant sub- croachment perm ed in close proxi- borhood Comme 0/1/2020 There of A T I O N I N ps based on currer frips	ovements Proposed propos	is for single-family det ch. Adjacent land use operty, SCDOT could conomic Activity Cente ning which allows 10,0 input. Todd Huffstetle TION 8/200 24/24 Current LFA 43560	tached sti es are fore require the ron the F 000 sf res er explain Exi Adjac	ck built hol est and agr he use of a future Land idential lot ed his requ sting Roa Rd, St Traffic AA % Road cent A	mes. The proper iculture, and the shared driveway d Use Map which s as a permitted lest. d Conditions fation, DT (2019) Capacity Adjacent NC 10000	ty is located on S SC 905 and SC 2 y to access multip supports the rezu use. State, Paved SC 905, Stati 4800 AADT 25-30%	C 905 directly 2 intersection is le lots instead of oning. Also it , Two-Lane ion 252
property for family. S across from Pleasan approximately ½ mike Depending on how the allowing multiple end The property is locat abuts existing Neigh Public Comment: 1 T R A N S P O R T Daily Trip / Max Daily Trips Projected Daily T use / Max Daily T	SF14.5 allows for t Hill Missionary e to the west. The applicant sub- proachment perm ed in close proxi- borhood Comme 0/1/2020 There were A T I O N I N ps based on ex- based on currer Frips based on Proposed Impre- A L S T A N I ware feet) et)	ovements D A R D S Requested SF14.5 14,500 sf lot Baptist Church divides the pro- mits. A R D S Requested SF14.5 14500 25	is for single-family det ch. Adjacent land use operty, SCDOT could onomic Activity Cente hing which allows 10,0 input. Todd Huffstetle T I O N B/200 24/24 Current LFA 43560 60	tached sti es are fore require t er on the F 000 sf res er explain Exi Adjac LF 435 60	ck built hol est and agr he use of a future Land idential lot ed his requ isting Roa Rd, St Traffic AA % Road ( cent A 60	mes. The proper iculture, and the a shared driveway d Use Map which s as a permitted lest. d Conditions fation, DT (2019) Capacity Adjacent NC 10000 25	ty is located on S SC 905 and SC 2 y to access multip supports the rezu use. State, Paved SC 905, Stati 4800 AADT 25-30%	C 905 directly 2 intersection is le lots instead of oning. Also it , Two-Lane ion 252
property for family. S across from Pleasan approximately ½ mike Depending on how the allowing multiple end The property is locat abuts existing Neigh Public Comment: 1 T R A N S P O R T Daily Trip / Max Daily Trips Projected Daily T use / Max Daily T USE / Max Daily T D I M E N S I O N A C I M E N S I O N A Front Setback (in fee Side Setback (in fee	SF14.5 allows for t Hill Missionary e to the west. The applicant sub- croachment perm ed in close proxi- borhood Comme 0/1/2020 There were a T I O N I N ps based on currer frips based on currer frip	ovements A R D S Requested SF14.5 14500 10 10 10 14,500 sf lot Baptist Church 14,500 sf lot 14,500 25 10	is for single-family det ch. Adjacent land use operty, SCDOT could promic Activity Centening which allows 10,0 input. Todd Huffstetle TION 3/200 24/24 Current LFA 60 60 25	tached sti es are fore require t er on the F 000 sf res er explain Exi Adjac LF. 435 60	ck built hol est and agr he use of a future Land idential lot ed his requ sting Roa Rd, St Traffic AA % Road ( cent A 60	mes. The proper iculture, and the ishared driveway d Use Map which s as a permitted rest. d Conditions ration, DT (2019) Capacity Adjacent NC 10000 25 10	ty is located on S SC 905 and SC 2 y to access multip supports the rezu use. State, Paved SC 905, Stati 4800 AADT 25-30%	C 905 directly 2 intersection is le lots instead of oning. Also it , Two-Lane ion 252









COUNTY OF HORRY

#### Ordinance 103-2020

#### STATE OF SOUTH CAROLINA

AN ORDINANCE TO APPROVE THE REQUEST TO AMEND THE OFFICIAL ZONING MAPS FOR HORRY COUNTY, SOUTH CAROLINA, SO AS TO REZONE A 16.15 ACRE PORTION OF PIN 29200000030 FROM AGRICULTURAL MANUFACTURED ESTATE (AG5) TO COMMERCIAL AGRICULTURE (AG2)

WHEREAS, Ordinance Number 1-87 authorizes Horry Council to periodically amend the Official Zoning Maps for Horry County; and,

WHEREAS, a request has been filed to amend the maps for the above mentioned parcel of land; and,

WHEREAS, Horry County Council finds that the present zoning is not appropriate for the above mentioned parcel(s) of land; and,

WHEREAS, Horry County Council finds that the request to rezone the property from Agricultural Manufactured Estate (AG5) to Commercial Agriculture (AG2) is in compliance with the Comprehensive Plan and the good of the public welfare and is a reasonable request:

**NOW THEREFORE** by the power and authority granted to the Horry County Council by the Constitution of the State of South Carolina and the powers granted to the County by the General Assembly of the State, it is ordained and enacted that:

- Amendment of Official Zoning Maps of Horry County: Parcel(s) of land identified by PIN 29200000030 and currently zoned Agricultural Manufactured Estate (AG5) and a 16.15 acre portion is herewith rezoned to Commercial Agriculture (AG2).
- 2) <u>Severability:</u> If a Section, Sub-section, or part of this Ordinance shall be deemed or found to conflict with a provision of South Carolina law, or other pre-emptive legal principle, then that Section, Sub-section or part of this Ordinance shall be deemed ineffective, but the remaining parts of this Ordinance shall remain in full force and effect.
- 3) <u>Conflict with Preceding Ordinances</u>: If a Section, Sub-section or provision of this Ordinance shall conflict with the provisions of a Section, Sub-section or part of a preceding Ordinance of Horry County, then the preceding Section, Sub-section or part shall be deemed repealed and no longer in effect.
- 4) <u>Effective Date:</u> This Ordinance shall become effective on Third Reading.
- AND IT IS SO ORDAINED, ENACTED AND ORDERED this\_

day of , 2020.

#### HORRY COUNTY COUNCIL

Johnny Gardner, Chairman

Harold G. Worley, District 1 Dennis DiSabato, District 3 Tyler Servant, District 5 Orton Bellamy, District 7 W. Paul Prince, District 9 Al Allen, District 11 Bill Howard, District 2 Gary Loftus, District 4 Cam Crawford, District 6 Johnny Vaught, District 8 Danny Hardee, District 10

Attest:

Patricia S. Hartley, Clerk to Council

First Reading: October 20, 2020 Second Reading: Third Reading:

#### Rezoning Review Sheet



#### PROPERTY INFORMATION

Applicant	Timothy D. Davis (Energov # 049604)			Rezoning Request #		2020-07-003	
PIN #	PIN # 2920000030 (portion)			County Council District #		11- Allen	
Site Location Willard Ed in Convey		Staff Recommendation		Approval			
Site Location	Site Location     Willard Rd in Conway       Property Owner     Timothy D. Davis			PC Recommendation		Approval 8:1	
Property Owner Contact							
Contact				Size (in acres) o	f Request	16.15(portion)	
ONING DIS	TRICTS	LOCATION INFOR	MATION	ADJACE	NT PRO	PERTIES	
Current Zoning	AG5	Flood and Wetland Information (proposed FEMA maps)	x	AG5	FA	AG5	
Proposed Zoning	AG2	Public Health & Safety (EMS/fire) in miles		AG5	Subject Property		
Descondition	Residential – Subdivide	Utilities	Septic	AC	AG5	AG5	
Proposed Use	property into .5 acre lots	Character of the Area Residential and		nd Agricultural			

#### COMMENTS

Comprehensive Plan District: Rural Communities	Overlay/Area Plan:
--	--------------------

**Discussion:** Applicant is requesting to rezone a 16.15 acre of the property. The property is currently zoned Agricultural Manufactured Estates (AG5) which requires a minimum lot size of 5 acres. Rezoning the property to Commercial Agriculture (AG2) allow a minimum lot size of 0.5 acres while retaining the ability to develop agricultural uses. Much of the surrounding parcels are zoned AG5 and FA. There is a large area of Amusement Commercial (AC) zoning near the site; a portion of which is adjacent to the subject parcel.

This property was previously rezoned from AC to AG5 (Case 2012-03-006) to allow agricultural and forestry activities, as well as low density residential uses. The previous AC zoning was at the request of the owner, during the original rezoning of the western portion of the county, to develop a raceway.

Public Comment: 10/1/2020: John Mark Bessant and another neighbor spoke in opposition. They were concerned with a potential mobile home park, number of lots allowed in AG2, and wanted it to stay as is. Reggie Davis, Jason Hucks, and Cory Virgil spoke in favor of Mr. Davis and his request to rezone.

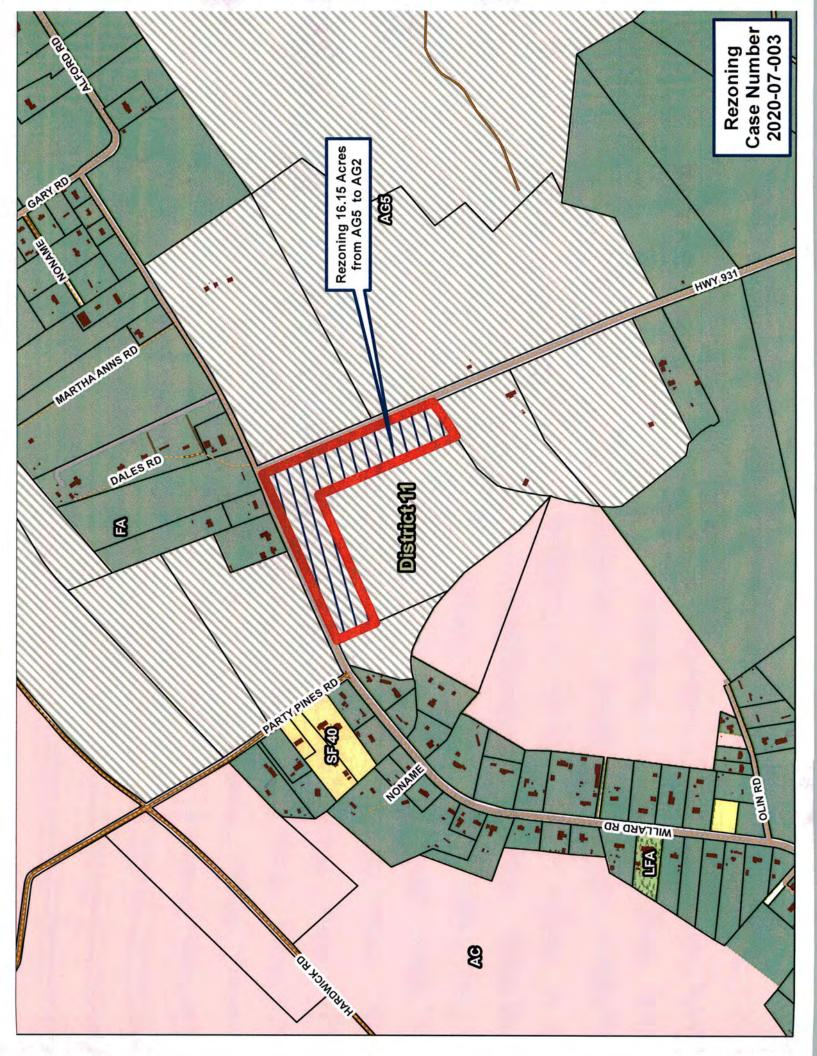
#### TRANSPORTATION INFORMATION

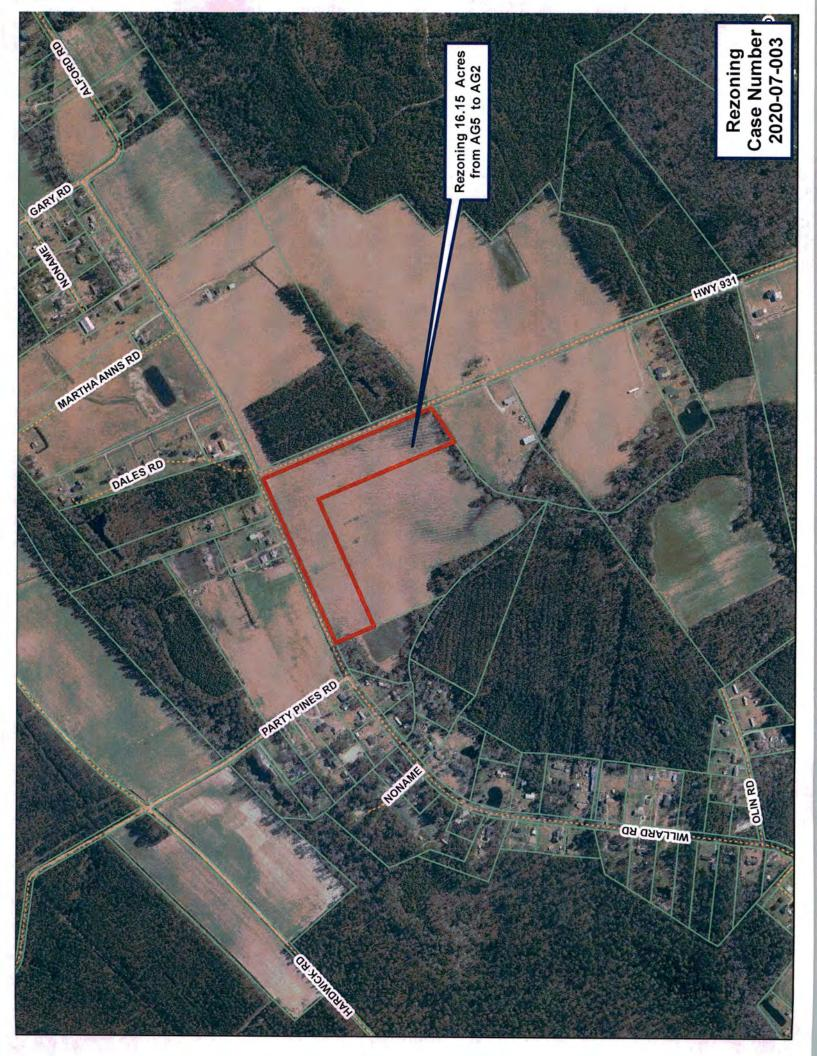
Daily Trips based on existing use / Max Daily Trips based on current zoning	0 / 100	Existing Road Conditions	County, Paved, Two Lane
Projected Daily Trips based on proposed use / Max Daily Trips based on proposed zoning)	640 / 1,000	Rd, Station, Traffic AADT (2019) % Road Capacity	US 501, Station (150) 20,000 AADT 50-55%
Proposed Improvements			

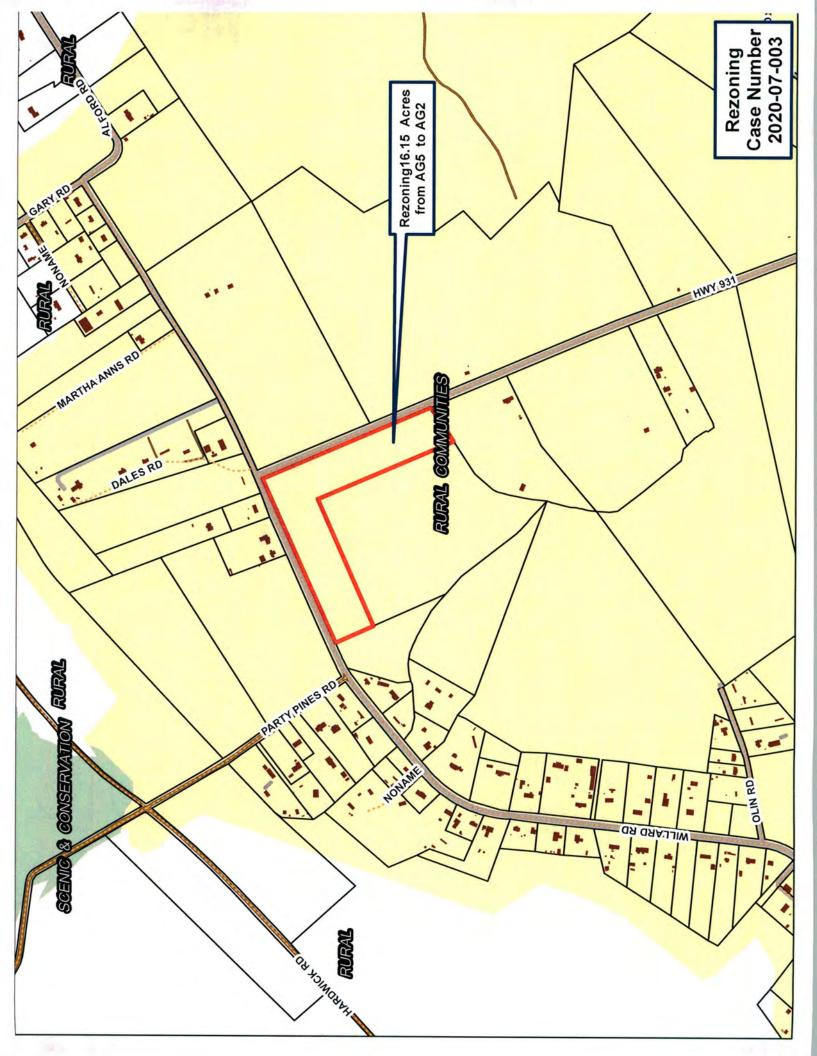
#### DIMENSIONAL STANDARDS

111233	Requested	Current	Adjacent	Adjacent	Adjacent	Adjacent
	AG2 Res/Comm	AG5	AG5	FA Res/Comm	AC	
Min. Lot Size (in square feet)	21,780	5 Acres	5 Acres	21,780 / 43,560	15,000	
Front Setback (in feet)	25 / 50	60	60	25 / 60	50	
Side Setback (in feet)	10 / 10	25	25	10 / 25	10	
Corner Side Setback (in feet)	15 / 15	37.5	37.5	15 / 37.5	15	
Rear Setback (in feet)	15 / 15	25	25	15 / 40	15	
Bldg. Height (in feet)	35 / 65	35	35	35	120	

2







## STATE OF SOUTH CAROLINA )

## AN ORDINANCE TO AMEND CHAPTER 9, SECTIONS 9-2, 9-5 AND 9-10 AND CHAPTER 17.7, ARTICLES 1 AND 2, OF THE HORRY COUNTY CODE OF ORDINANCES IN REGARDS TO FLOOD DAMAGE PREVENTION AND CONTROL AND STORMWATER MANAGEMENT AS IT RELATES TO MINING.

)

**WHEREAS,** the South Carolina Mining Act and Mining Compact, along with Federal laws, provide comprehensive regulation and permitting requirements for the operation of mines, which preempt County ordinances and regulation, with the exception of zoning laws that do not otherwise conflict with the State and Federal laws; and

WHEREAS, Horry County Council deems it appropriate to remove from County regulation and ordinance mining requirements that are already subject to regulation and permitting by, *inter alia*, the Clean Water Act, National Pollutant Discharge Elimination System ("NPDES") program, South Carolina Pollution Control Act, South Carolina Mining Act, South Carolina Mining Compact Act, and similar programs and regulations which are appropriately and adequately administered by the South Carolina Department of Health and Environmental Control ("SCDHEC"); and

**WHEREAS,** Horry County Council sees a need to amend the Horry County Code of Ordinances to remove the regulation of mining activities by Horry County through its Flood Damage Prevention and Control and Stormwater Management Ordinances.

**NOW THEREFORE** by the power and authority granted to the Horry Council by the Constitution of the State of South Carolina and the powers granted to the County by the General Assembly of the State, it is ordained and enacted that

## 1) <u>Amendment of Chapter 9 of the Horry County Code of Ordinances:</u>

## Article I, Section 9-2, new subsection (c) is added:

(c)Mining activities are regulated by federal and state regulatory schemes that sufficiently control any risks of flooding or erosion from mining activities in Horry County such that it is not necessary and constitutes expensive and duplicative regulation for the County to continue to require compliance with this Chapter by mining activities.

## Article I, Section 9-5, definition of Development shall be amended and replaced as below:

*Development* means any man-made change to improved or unimproved real estate, including, but not limited to, buildings or other structures, dredging (except dredging associated with mining activities), filling, grading, paving, excavating (except excavating

associate with mining activities), drilling operations, or permanent storage or materials or equipment.

#### Article I, Section 9-10, new section (4) is added:

(4) No activity associated with mining activities as defined by the S.C. Mining Act, S.C. Code Sec. 48-20-40(1) shall be subject to the requirements of this Chapter.

#### 2) Amendment of Chapter 17.7 of the Horry County Code of Ordinances:

#### Article I, Section 17.7-1, new subsections (8) and (9) are added:

(8) Purpose. The purpose and intent of this section is to promote mining as a source of essential materials required to facilitate the construction in Horry County in a manner that promotes economic development and ensures the protection of health, safety, and welfare of the citizens of Horry County. This section is not intended to supersede regulations from state or federal agencies or to supersede state or federal law. This section specifically recognizes that mining operation and activities are controlled by: (i) South Carolina Mining Act, S.C. Code Ann. §§ 48-20-10 et seq.,; (ii) regulations promulgated pursuant to the South Carolina Mining Act, S.C. Code Ann. Regs. 89-10-89-350, (iii) South Carolina Mining Compact, S.C. Code Ann. §§ 48-21-10 et seq.; (iv) Stormwater Management and Sediment Reduction Act §§48-14-10, et al., (v) regulations promulgated pursuant to the Stormwater Management and Sediment Reduction Act, S.C. Code Ann. Regulations 72-300 through 72-316; and (vi) the Clean Water Act, 33 U.S.C. §§1251, et seq. and regulations promulgated thereto. The South Carolina Department of Health and Environmental is the agency responsible for administering the South Carolina Mining Act and Stormwater Management and Sediment Reduction Act and regulations promulgated pursuant to both acts. The listing of these specific statutes is not intended to be exhaustive, but is intended to be illustrative of the scheme governing mining activities in Horry County and these statutes, inter alia, are the controlling authority for mining in Horry County. No act shall be taken that conflicts with these authorities.

(9) Horry County has been issued an MS4 permit by SCDHEC as approved by the USEPA authorizing discharge of storm water from its municipal separate storm sewer system and this Chapter of the County Ordinances was, in part, adopted to implement the required elements of County review of discharges of storm water into its MS4 system, but with respect to mining activities, the NDPES regulations at 40 C.F.R. Part 122.26(a)(2)(i)only require discharges from mining operations to be regulated when they are "composed entirely of flows, which are from conveyances or systems of conveyances (including but not limited to pipes, conduits, ditches, and channels) used for collecting and conveying precipitation

runoff and which are not contaminated by contact with or that have not come into contact with, any overburden, raw material, intermediate products, finished product, byproduct, or waster products located on the site of such operations except in accordance with paragraph (c)(1)(iv) of this section."

## Article I, Section 17.7-33, subsection (6) is added:

(6) Discharges from mining activities which are not composed entirely of flows, which are from conveyances or systems of conveyances (including but not limited to pipes, conduits, ditches, and channels) used for collecting and conveying precipitation runoff and which are not contaminated by contact with or that have not come into contact with, any overburden, raw material, intermediate products, finished product, byproduct, or waster products located on the site of such operations.

- **3) Severability:** If a Section, Sub-section or part of this Ordinance shall be deemed or found to conflict with a provision of South Carolina law, or other pre-emptive legal principle, then that Section, Sub-section or part of this Ordinance shall be deemed ineffective, but the remaining parts of this Ordinance shall remain in full force and effect.
- 4) **Conflict with Preceding Ordinances:** If a Section, Sub-section or provision of this Ordinance shall conflict with the provisions of a Section, Sub-section or part of a preceding Ordinance of Horry County, then the preceding Section, Sub-section or part shall be deemed repealed and no longer in effect.
- 5) Effective Date: This ordinance shall become effective on third reading.

## AND IT IS SO ORDAINED, ENACTED AND ORDERED.

## HORRY COUNTY COUNCIL

Johnny Gardner, Chairman

Harold G. Worley, District 1 Dennis DiSabato, District 3 Tyler Servant, District 5 Orton Bellamy, District 7 W. Paul Prince, District 9 Al Allen, District 11

Bill Howard, District 2 Gary Loftus, District 4 Cam Crawford, District 6 Johnny Vaught, District 8 Danny Hardee, District 10

Attest:

Patricia S. Hartley, Clerk to Council

First Reading: October 20, 2020 Second Reading: Third Reading:

## STATE OF SOUTH CAROLINA )

# AN ORDINANCE TO AMEND THE COMPREHENSIVE PLAN, IMAGINE 2040, OF HORRY COUNTY IN REGARDS TO MINING OPERATIONS.

)

)

**WHEREAS,** Horry County Council approved Ordinance 54-19 on December 10, 2019 adopting the Horry County Comprehensive Plan, Imagine 2040; and

WHEREAS, Horry County Council deems it appropriate to remove from County regulation and ordinance mining requirements that are already subject to regulation and permitting by, *inter alia*, the Clean Water Act, National Pollutant Discharge Elimination System ("NPDES") program, South Carolina Pollution Control Act, South Carolina Mining Act, South Carolina Mining Compact Act, and similar programs and regulations which are appropriately and adequately administered by the South Carolina Department of Health and Environmental Control ("SCDHEC"); and

**WHEREAS,** Horry Council sees a need to amend the Horry County Comprehensive Plan to clarify the intent and policy of Horry County as to its role in the regulation of mining and otherwise update the Comprehensive Plan in accordance with shifts in County policy regarding future land use; and

**WHEREAS,** Horry County Planning Commission has publically advertised this proposed amendment to the Comprehensive Plan more than 30-days in advance of a public hearing to meet the requirements of S.C. Code § 6-29-530; and

**WHEREAS,** Horry County Planning Commission deems that the proposed changes are necessary to ensure that the Comprehensive Plan is consist with current County policies; and

**NOW THEREFORE** by the power and authority granted to the Horry Council by the Constitution of the State of South Carolina and the powers granted to the County by the General Assembly of the State, it is ordained and enacted that

## <u>Amendment of Horry County Ordinance 54-19 Comprehensive Plan, Imagine 2040,</u> <u>Chapter 4 to permit mining as explained above.</u> Pages 4.15-4.16 of the Comprehensive Plan shall be amended as follows. (All text in strikethrough shall be deleted and all text <u>underlined</u> <u>and bolded</u> shall be added.)

## MINING

There are several types of surface mining done in South Carolina, including open pit, strip mines, and sand dredging from river bottoms. The SC Mining Act of 1974 defines mining as the removal of ores from the ground for sale or for use in a business. The Act and regulations outline the application process, how to conduct mine operations, and

minimum reclamation standards. Mine permits and certificates are issued through DHEC's Division of Mining and Solid Waste Management.

There are 45 SCDHEC permitted mines in the County (SCDHEC, 2018). The material coming out of these mines is primarily used for road construction and development projects. Borrow pits operated by or for the SC Department of Transportation (SCDOT) are exempt from mining permits if the material is used solely for the building or repair of South Carolina public roads. Practices such as farming and on-site construction are also exempt from mining permits from SCDHEC.

In 2006, Horry County Council began permitting new mining operations as conditional uses in Forest Agriculture or Commercial Forest Agricultural zoning classifications. Recently, zones AG1 & AG2 also began allowing new mining operations. Ponds less than two acres in size, farm ponds less than five acres, and all stormwater ponds associated with an approved development, do not require mining permits from SCDHEC or Horry County Council.

2) <u>Amendment of Horry County Ordinance 54-19 Comprehensive Plan, Imagine 2040,</u> <u>Chapter 11 to remove references to mining from the Scenic & Conservation Future Land</u> <u>Use definition.</u> Page 11.19 of the Comprehensive Plan shall be amended as follows. (All text in strikethrough shall be deleted and all text <u>underlined and bolded</u> shall be added.)

## **RECOMMENDED LAND USES**

*Primary Land Uses:* Open space, nature-based recreation, timberland, agriculture and agricultural/forestry support uses.

*Secondary Land Uses:* Permanent and temporary educational and research facilities, ecotourism and agritourism operations.

Conditional Uses: Mining, oOutdoor shooting ranges, campgrounds.

## POLICY GUIDANCE

1. If Scenic & Conservation Areas make up a portion of a property, it should not prohibit the remaining portion of the property from being developed.

2. These areas should be considered to meet or mitigate open space criteria within major residential subdivisions, as defined within the Land Development Regulations.

3. If the County pursues the development of a Density Bonus Program, Scenic & Conservation Areas should be identified as "sending" areas for transferring out development rights to higher density "receiving" areas.

4. If mining operations or outdoor shooting ranges are pursued, an evaluation of the surrounding natural resources and communities should strongly be taken into consideration.

3) <u>Amendment of Horry County Ordinance 54-19 Comprehensive Plan, Imagine 2040,</u> <u>Chapter 11 to remove references to mining from the Rural Future Land Use definition.</u> Page 11.20 of the Comprehensive Plan shall be amended as follows. (All text in strikethrough

shall be deleted.)

## **RECOMMENDED LAND USES**

*Primary Land Uses:* Agriculture, timberland, and their support uses and services, including, but not limited to crop and livestock processing facilities, stables, veterinary services and farm equipment sales. Single-family detached houses, including mobile homes, on individual large lots.

Secondary Land Uses: Agritourism and eco-tourism uses.

*Conditional Land Uses:* Rural amusement, outdoor shooting ranges, campgrounds, and mining operations.

## TRANSPORTATION

These areas have limited opportunities for alternative transportation, unless an identified project within a transportation plan.

## POLICY GUIDANCE

- 1. Protect active agricultural and forestry operations, prime farmland, and erodible soils, in addition to other important natural features.
- 2. Major residential subdivisions are discouraged to minimize the impact on public services and infrastructure.
- 3. If rural amusement, outdoor shooting ranges, <u>or</u> campgrounds, or mining operations are pursued, an evaluation of the surrounding natural resources and communities should strongly be taken into consideration.
- 4. If the County pursues the development of a Density Bonus Program, Rural Areas should be identified as "sending" areas for transferring out development rights to higher density "receiving" areas.
- 4) <u>Amendment of Horry County Ordinance 54-19 Comprehensive Plan, Imagine 2040,</u> <u>Chapter 11 to remove references to mining from Community Engagement.</u> Page 11.29 of the Comprehensive Plan shall be amended as follows. (All text in strikethrough shall be deleted.)

Keeping the public informed about County initiatives is a necessity in order to keep people engaged in the public process and to determine the needs of the community. Long-range planning is one facet of County engagement. In addition, communication with the public regarding rezoning, variance, mining, telecommunications, and other such requests is imperative.

5) <u>Amendment of Horry County Ordinance 54-19 Comprehensive Plan, Imagine 2040,</u> <u>Chapter 12 to remove references to mining from Goals and Strategies.</u> Page 12.13 of the Comprehensive Plan shall be amended as follows. (All text in strikethrough shall be deleted.)

*Objective:* Make information readily available to the public in regards to future development and development proposals.

• Create an online map showing all active rezoning, variance, mining, and telecommunications proposals. [short- term]

- Develop and track all major subdivisions and remaining units to be constructed in tabular and GIS format and make publically available. [short-term]
- Upgrade Municode Contract by FY20 to allow for immediate upload of regulatory changes to minimize the lag time between Council approval and reflection in online code. [mid-term]
- Revise the public noticing mailing process to include noticing of all addresses, in addition to the current process of noticing property owners within a specified distance of rezonings, variances, mining, telecommunications, and agritourism applications. [mid-term]
- 6) Severability: If a Section, Sub-section or part of this Ordinance shall be deemed or found to conflict with a provision of South Carolina law, or other pre-emptive legal principle, then that Section, Sub-section or part of this Ordinance shall be deemed ineffective, but the remaining parts of this Ordinance shall remain in full force and effect.
- 7) **Conflict with Preceding Ordinances:** If a Section, Sub-section or provision of this Ordinance shall conflict with the provisions of a Section, Sub-section or part of a preceding Ordinance of Horry County, then the preceding Section, Sub-section or part shall be deemed repealed and no longer in effect.
- 8) Effective Date: This ordinance shall become effective on third reading.

## AND IT IS SO ORDAINED, ENACTED AND ORDERED.

## HORRY COUNTY COUNCIL

Johnny Gardner, Chairman

Harold G. Worley, District 1 Dennis DiSabato, District 3 Tyler Servant, District 5 Orton Bellamy, District 7 W. Paul Prince, District 9 Al Allen, District 11 Bill Howard, District 2 Gary Loftus, District 4 Cam Crawford, District 6 Johnny Vaught, District 8 Danny Hardee, District 10

Attest:

Patricia S. Hartley, Clerk to Council

First Reading:October 20, 2020Second Reading:Third Reading:

#### STATE OF SOUTH CAROLINA

#### **RESOLUTION R-129-2020**

#### **COUNTY OF HORRY**

## A RESOLUTION DECLARING A SERVICE WEAPON AS SURPLUS PROPERTY AND MAKING IT AVAILABLE TO A RETIRING POLICE OFFICER.

)

)

**WHEREAS**, the Horry County Council has previously recognized the appropriateness of allowing a retiring police officer to retain possession of his service weapon. Retiring officers who have provided at least 20 years of service to Horry County should be given their service weapon as a token of appreciation for their service to Horry County; and

**WHEREAS**, Deputy First Class Lonnie Gorenflo retired from the Horry County Sheriff's Office after 27 years and 5 months of service; and

**WHEREAS**, Horry County Council now desires to declare this weapon (Glock Model 45, serial number BLVD705) surplus so that it can be made available to the retiring police officer.

**NOW, THEREFORE, BE IT RESOLVED**, by Horry County Council that the service weapon of retired Deputy First Class Lonnie Gorenflo be declared surplus and that it be made available to him for his critical service to Horry County.

AND IT IS SO RESOLVED this 20th day of October, 2020.

## HORRY COUNTY COUNCIL

Johnny Gardner, Chairman

Harold G. Worley, District 1 Bill Howard, District 2 Dennis DiSabato, District 3 Gary Loftus, District 4 Tyler Servant, District 5 Cam Crawford, District 6 Orton Bellamy, District 7 Johnny Vaught, District 8 W. Paul Prince, District 9 Danny Hardee, District 10 Al Allen, District 11

Attest:

Patricia S. Hartley, Clerk to Council

STATE OF SOUTH CAROLINA

#### **RESOLUTION R-130-2020**

#### COUNTY OF HORRY

## A RESOLUTION DECLARING A SERVICE WEAPON AS SURPLUS PROPERTY AND MAKING IT AVAILABLE TO A RETIRING POLICE OFFICER.

**WHEREAS**, the Horry County Council has previously recognized the appropriateness of allowing a retiring police officer to retain possession of his service weapon. Retiring officers who have provided at least 20 years of service to Horry County should be given their service weapon as a token of appreciation for their service to Horry County; and

**WHEREAS**, Deputy First Class Wade H. Petty retired from the Horry County Sheriff's Office after 28 years and 5 months of service; and

**WHEREAS**, Horry County Council now desires to declare this weapon (Glock Model 45, serial number BLDV 714) surplus so that it can be made available to the retiring police officer.

**NOW, THEREFORE, BE IT RESOLVED**, by Horry County Council that the service weapon of retired Deputy First Class Wade H. Petty be declared surplus and that it be made available to him for his critical service to Horry County.

AND IT IS SO RESOLVED this 20th day of October, 2020.

#### HORRY COUNTY COUNCIL

Johnny Gardner, Chairman

Harold G. Worley, District 1 Bill Howard, District 2 Dennis DiSabato, District 3 Gary Loftus, District 4 Tyler Servant, District 5 Cam Crawford, District 6 Orton Bellamy, District 7 Johnny Vaught, District 8 W. Paul Prince, District 9 Danny Hardee, District 10 Al Allen, District 11

Attest:

Patricia S. Hartley, Clerk to Council

COUNTY OF HORRY	)
	)
STATE OF SOUTH CAROLINA	)

#### ORDINANCE 93-2020

AN ORDINANCE AMENDING ORDINANCE 93-16 FOR THE EXPRESS PURPOSE OF DELETING SUB-SECTION (D)(1) OF SECTION I, RETROACTIVE TO JANUARY 1, 2017.

WHEREAS, on December 6, 2016, Horry County Council enacted Ordinance 93-16 entitled "AMENDING AND RESTATING ORDINANCE NO. 105-96, AS AMENDED, AND ORDINANCE 111-01, AS AMENDED; AND OTHER MATTERS RELATING THERETO, THIS AMENDED AND RESTATED ORDINANCE TO BE KNOWN AS THE HOSPITALITY FEE AND LOCAL ACCOMMODATIONS FEE ORDINANCE"; and

WHEREAS, although Section I, Sub-Section F of Ordinance 93-16 restricts the use of the Hospitality Fee component of the Ordinance (i.e. 1.5% imposed county-wide and 1% imposed within unincorporated Horry County) to uses identical to those set forth in Section 6-1-730 of the South Carolina Code of Laws, Sub-Section (D)(1) of Section 1 further restricts the use of those funds to "...implement a comprehensive road plan adopted by the County in concert with the municipalities of the County."

WHEREAS, Horry County and the Municipalities within whose jurisdictions the Hospitality Fee has and will be collected entered into a Settlement Agreement in Principal on September 4, 2020 in the case of City of Myrtle Beach vs. Horry County, Civil Action Number 2019-CP-26-01732; and

WHEREAS, the terms of the Agreement include the stipulation that the County amend Ordinance 93-16 to delete Sub-Section (D)(1) of Section I, retroactive to January 1, 2017, removing such additional restriction on the use of the Hospitality Fee.

**NOW, THEREFORE**, by the power and authority granted to the Horry Council by the Constitution of the State of South Carolina and the powers granted to the County by the General Assembly of the State, the following is hereby ordained and enacted:

- Ordinance Amendment. Sub-Section (D)(1) of Section I of Ordinance 93-16 is hereby deleted, retroactive to January 1, 2017, removing such further restriction on the allowable uses of Hospitality Fee monies from that date forward.
- Severability. If any section, subsection, or part of this Ordinance shall be deemed or found to conflict with a provision of South Carolina law, or other preemptive legal principle, then that section, subsection, or part of the Ordinance shall be deemed ineffective, but the remaining parts of this Ordinance shall remain in full force and effect.

AND IT IS SO ORDAINED, ENACTED AND ORDERED this \_\_\_\_ day of \_\_\_\_\_, 2020.

HORRY COUNTY COUNCIL

Johnny Gardner, Chairman

Harold G. Worley, District 1 Dennis DiSabato, District 3 Tyler Servant, District 5 Orton Bellamy, District 7 W. Paul Prince, District 9 Al Allen, District 11

Bill Howard, District 2 Gary Loftus, District 4 Cam Crawford, District 6 Johnny Vaught, District 8 Danny Hardee, District 10

Attest:

Patricia S. Hartley, Clerk to Council

First Reading: October 6, 2020 Second Reading: October 20, 2020 Third Reading:

#### COUNTY OF HORRY STATE OF SOUTH CAROLINA

#### AN ORDINANCE APPROVING AND AUTHORIZING THE COUNTY ADMINISTRATOR TO UNDERTAKE SUCH ACTIONS AS MAY BE NECESSARY TO LIST AND SELL THE RANKIN HOUSE FOR THE BENEFIT OF CONWAY MEMORIAL LIBRARY (TMS #123-14-45-001).

)

WHEREAS, Horry Council is empowered by Section 4-9-30(2) of the South Carolina Code of Laws "to lease, sell or otherwise dispose of real...property", and by Section 4-9-30(14) to enact ordinances for the implementation and exercise of that power; and

WHEREAS, by virtue of a deed dated August 3, 2020, and recorded August 4, 2020 in Deed Book 4331 at Page 2846 in the Office of the Horry County Register of Deeds, the Estate of Dorothy Sadler Rankin conveyed the Rankin House to Horry County for the benefit of the Conway Memorial Library [the "Property"]; and

WHEREAS, use of this residential property as an administrative or public building is not feasible due to its location, parking, design standards, and other logistical considerations; and

WHEREAS, Horry County Council is informed and believes that sale of the residence for private use would maximize the value of the donated property for use by the Conway Memorial Library and for the benefit of the citizens and taxpayers of Horry County.

**NOW, THEREFORE,** by the power and authority granted to the Horry County Council by the Constitution of the State of South Carolina and the powers granted to the County by the General Assembly of the State, it is ordained and enacted that:

**1. AUTHORIZATION.** The Horry County Administrator, for and on behalf of Horry County, is hereby authorized to sell and undertake all actions related thereto, including engaging a real estate agent and paying standard commissions consistent therewith, the Property known as the Rankin House (TMS No. 123-14-45-001), subject to all existing covenants, restrictions, and easements of record, for a price in excess or appraised value, or as may be approved by future Resolution of this Council. Any such sale shall be on terms and conditions substantially similar to those contained in the sample contract attached hereto, and all proceeds shall be for the exclusive benefit of the Conway Memorial Library.

2. SEVERABILITY. If any Section, Sub-section, or part of this Ordinance shall be deemed or found to be unconstitutional or otherwise invalid, or in conflict with a provision of South Carolina law, or other preemptive legal principle, then that Section, Sub-section, or part of this Ordinance shall be deemed ineffective, but the remaining parts of this Ordinance shall remain in full force and effect and not be effected thereby.

3. CONFLICT WITH PRECEDING ORDINANCES. If a Section, Sub-section, or provision of this Ordinance shall conflict with the provisions of a Section, Sub-section, or part of a preceding Ordinance of Horry County, unless expressly so providing, then the preceding Section, Sub-section, or part shall be deemed repealed and no longer in effect.

4. EFFECTIVE DATE. This Ordinance shall become effective on Third Reading.

AND IT IS SO ORDAINED, ENACTED AND ORDERED this \_\_\_\_\_ day of \_\_\_\_\_, 2020.

## HORRY COUNTY COUNCIL

### Johnny Gardner, Chairman

Harold G. Worley, District 1 Dennis DiSabato, District 3 Tyler Servant, District 5 Orton Bellamy, District 7 W. Paul Prince, District 9 Al Allen, District 11

Bill Howard, District 2 Gary Loftus, District 4 Cam Crawford, District 6 Johnny Vaught, District 8 Danny Hardee, District 10

Attest:

Patricia S. Hartley, Clerk to Council

First Reading:	October 6, 2020
Second Reading:	October 20, 2020
Third Reading:	

# **Decision Memorandum**

Date:September 16, 2020On behalf of:Horry County LibrariesRe:Sale of Rankin House to Benefit Conway Memorial Library

#### ISSUE:

As a specific bequest to the Conway Memorial Library, Mrs. Dorothy S. Rankin devised her personal residence for the benefit of the library. While recognizing the exceeding generosity of this gift, Horry County Libraries has determined that sale of the property with the proceeds going to the Conway Memorial Library represents the best practical utilization by the library.

#### **DISCUSSION**:

The Rankin home is located in a residential section within the municipal limits of the City of Conway. While the home is in generally good repair, it lacks sufficient parking, design standards, and other logistical factors that would render it feasible for use as an administrative or public building within the library system. As a result, the Horry County Library Board of Trustees voted to pursue a sale of the property, with the proceeds to specifically benefit the Conway Memorial Library.

In order to pursue a sale of the property, staff requests authority from County Council to engage a qualified real estate agent to list and market the property. Such agents work on commissions based on the sale price of the real estate, and are standard industry practice. These commissions are generally governed by contracts entered into between a purchaser or a seller and the agent that is engaged as their representative. Typically, a seller agrees to pay a commission to its agent (the Listing Agent), and the Listing Agent in turn agrees to split the commission with an agent who represents a buyer (Buyer's Agent).

Horry County generally does not utilize real estate agents as Listing Agents for property the County intends to sell, and thus does not contractually agree to pay commissions. However, the County does not generally engage in the sale of residential real property, and the retention of a qualified real estate agent would benefit the ability of the County to maximize sales price.

#### **RECOMMENDATION:**

To maximize the value of the sale of the Rankin house for benefit of the Conway Memorial Library, staff recommends that the Administrator or his or her designee be granted the authority to engage a qualified real estate agent and to pay a realty commission to agents of buyers of the real property, but only to the extent that such commission represents a fair and standard commission typically paid in the ordinary course of business.

## STATE OF SOUTH CAROLINA

#### COUNTY OF HORRY

#### ORDINANCE 95-2020

## AN ORDINANCE TO AMEND THE HORRY COUNTY CODE "CHAPTER 2 ADMINISTRATION; ARTICLE V. FINANCE AND FISCAL PROCEDURES" TO INCREASE THE REVENUE STABILIZATION RESERVE TO FIVE (5) PERCENT FOR CERTAIN FUNDS AND PROVIDE RESERVE REQUIREMENTS FOR THE WASTE MANAGEMENT RECYCLING FUND.

)

)

)

WHEREAS, Horry County Council enacted Ordinance 46-00 entitled "An Ordinance to establish financial policies for Horry County, South Carolina", subsequently amended by Ordinance 120-00, 184-02, 168-07, 69-10, 58-13, 23-16, 126-17; and

WHEREAS, the financial policies were incorporated into the Horry County Code as CHAPTER 2 ADMINISTRATION; ARTICLE V. FINANCE AND FISCAL PROCEDURES; and

WHEREAS, County Council now desires to amend said ordinance once more to increase the revenue stabilization reserve to five (5) percent for the general fund, fire fund, recreation fund, and waste management recycling fund and provide reserve requirements for the waste management recycling fund.

**NOW THEREFORE**, be it ordained by County Council of Horry County in Council, duly assembled, and by the authority of the same:

- <u>Code Amendment.</u> Section 2-70.6. Cash Management. (a) Fund balance and net position management is amended as follows:
  - (1) A cash management reserve is to be maintained in the general fund, the fire fund, the recreation fund, and the stormwater fund, and the waste management recycling fund. Since this policy is approved by county council ordinance, the council authorizes the cash management reserve which is not categorized as restricted to be classified as "committed" fund balance. The cash management reserve shall be sufficient to allow the county to avoid short-term borrowing at all times in the fiscal year. Use of the cash management reserve shall require approval by a super-majority of seventy-five (75) percent of county council through ordinance.

The cash management reserve should be maintained at eighteen (18) percent of the fund's next year budgeted expenditures and transfers out, excluding those amounts that are funded by one-time funding sources.

In the event that the cash management reserve is spent, the reserve shall be reestablished within three (3) fiscal years.

(2) A revenue stabilization fund is to be maintained in the general fund, the fire fund, recreation fund, and the stormwater fund, and the waste management recycling fund. Since this policy is approved by county council ordinance, the council authorizes the revenue stabilization reserve which is not categorized as restricted to be classified as "committed" fund balance. The revenue stabilization reserve can be spent in the event that actual revenues collected have a negative variance greater than two (2) percent of the budget revenue estimate. Use of the revenue stabilization reserve requires approval by council resolution, but may not be used to balance a subsequent year's budget.

In the event that the fiscal stabilization reserve is spent, the following must be followed to replenish the reserve balance:

 Withdrawals up to twenty-five (25) percent of the reserve shall be restored within one (1) fiscal year;

- b. Withdrawals of twenty-five (25) percent of the reserve up to fifty (50) percent of the reserve shall be restored within two (2) fiscal years;
- Withdrawals of fifty (50) percent of the reserve up to seventy-five (75) percent of the reserve shall be restored within three (3) fiscal years;
- d. Withdrawals of seventy-five (75) percent of the reserve up to one hundred (100) percent of the reserve shall be restored within four (4) fiscal years.

Upon establishment of the cash management reserve, the county shall work to establish a revenue stabilization reserve of five (5) percent in the general fund, fire fund, recreation fund, and waste management recycling fund and two (2) percent in the stormwater fund of the fund's next year budgeted expenditures and transfers out, excluding those amounts that are funded by one-time funding sources.

(3) A disaster reserve is to be maintained in the general fund, the fire fund, the recreation fund, and-the stormwater fund, and the waste management recycling fund. Since this policy is approved by county council ordinance, the council authorizes the revenue stabilization reserve which is not categorized as restricted to be classified as "committed" fund balance. The disaster reserve can be spent under extreme exigent circumstances when unexpected expenditures are required in excess of the budgeted expenditures in order to provide for the health, safety and/or welfare of the county. Use of the disaster reserve is most likely to occur in the event of a natural disaster such as a hurricane, earthquake, terrorism, or other extraordinary event. Use of the disaster reserve requires approval by council resolution.

In the event that the disaster reserve is spent, the following must be followed to replenish the reserve balance:

- Withdrawals up to twenty-five (25) percent of the reserve shall be restored within two (2) fiscal years;
- b. Withdrawals of twenty-five (25) percent of the reserve up to fifty (50) percent of the reserve shall be restored within four (4) fiscal years;
- Withdrawals of fifty (50) percent of the reserve up to seventy-five (75) percent of the reserve shall be restored within six (6) fiscal years;
- d. Withdrawals of seventy-five (75) percent of the reserve up to one hundred (100) percent of the reserve shall be restored within eight (8) fiscal years.

Upon establishment of the cash management reserve and the revenue stabilization reserve, the county shall work to establish a disaster reserve of five (5) percent of the fund's next year budgeted expenditures and transfers out, excluding those amounts that are funded by one-time funding sources.

- Severability. If any section, subsection, or part of this Ordinance shall be deemed or found to conflict with a provision of South Carolina law, or other preemptive legal principle, then that section, subsection, or part of the Ordinance shall be deemed ineffective, but the remaining parts of this Ordinance shall remain in full force and effect.
- <u>Conflict with Preceding Ordinances.</u> If a section, subsection, or part of the Ordinance shall conflict with the provisions of a section, subsection or part of a preceding Ordinance of Horry County, then the preceding section, subsection, or part shall be deemed repealed and no longer in effect.
- 4. Effective date. This Ordinance shall become effective July 1, 2020.

AND IT IS SO ORDAINED this \_\_\_\_ day of \_\_\_\_, 2020.

## HORRY COUNTY COUNCIL

#### Johnny Gardner, Chairman

Harold G. Worley, District 1 Bill Dennis DiSabato, District 3 Gar Tyler Servant, District 5 Car Orton Bellamy, District 7 Joh W. Paul Prince, District 9 Dar Al Allen, District 11

Bill Howard, District 2 Gary Loftus, District 4 Cam Crawford, District 6 Johnny Vaught, District 8 Danny Hardee, District 10

Attest:

Patricia S. Hartley, Clerk to Council

First Reading: October 6, 2020 Second Reading: October 20, 2020 Third Reading:



## County Council Memorandum Horry County, South Carolina

Date:	September 15, 2020
From:	Barry R. Spivey, Assistant County Administrator
Division:	Administration Committee
Cleared By:	Steve Gosnell, County Administrator
Re:	Annual Review of Financial Policy

## ISSUE

The County is governed by Financial Policies found in Chapter 2, Article V of the Horry County Code of Ordinances. Best practices recommend a periodic review of the financial policies and to recommend revisions to improve the financial governance of the County.

#### BACKGROUND

The approved policies provide the framework for staff to administer the County's finances and provide guidance on cash management, investments, budgeting, accounting, risk management, and fixed assets debt issuance. The policies were initially adopted in 2000 and last amended in January 2018 by Ordinance 126-17.

Staff is recommending two substantial changes in the Financial Policies for this year:

- 1. Waste management recycling fund This fund was not previously included in Section 2-70.6 Cash Management. In prior years, this fund enjoyed a large fund balance sufficient for cash management and future capital, which also served as a debris reserve. As collection, hauling, and disposal costs increased, natural revenue growth was not sufficient to cover recurring expenditures, which in turn used any excess fund balance. In FY2020, County Council supplemented property tax revenues with a portion of the unincorporated business license revenues. At this time, it would be appropriate include the Waste Management Recycling Fund in the Cash Management requires contained in the Financial Policies for cash flow, revenue stabilization, and disaster reserves.
- 2. Revenue stabilization reserve Calendar year 2020 has brought our community, nation, and world unprecedented challenges with the COVID-19 pandemic. We have never before endured a shutdown of our schools, professional offices, restaurants, amusements, hospitality, etc. nor experienced the severe impact on multiple revenue sources. The County had the previous vision to include a revenue stabilization component in Cash Management Policy. This has played a key stabilizing factor in these uncertain times. We would however suggest the current two (2) percent amount is not a sufficient reserve amount given the level of impacts current observed with this crisis. Any operating (general fund or special revenue fund) fund relying on variable revenue components (i.e. hospitality fees, accommodations fees, business license fees, user fees, etc) would be recommended to increase its revenue stabilization reserve from two (2) percent to five (5) percent. This recommended increase would include the general fund, fire fund, recreation fund, and waste management recycling fund. Accumulating this level of reserve may take more than one year as it is still uncertain if a portion of the revenue stabilization reserve will be needed during the FY2021 fiscal year. However, making the change currently and working to achieve this level of protection would be the recommended prudent strategy to protect the County's ability to continue service levels in possible future uncertain times.

#### RECOMMENDATION

Staff recommends adoption of the attached Ordinance to include reserve requirements for the waste management recycling fund and increase the revenue stabilization reserve to five (5) percent for the general fund, fire fund, recreation fund, and waste management recycling fund.

COUNTY OF HORRY

#### **ORDINANCE 107-2020**

#### STATE OF SOUTH CAROLINA

#### AN ORDINANCE PROHIBITING THE DISCHARGE OF FIREARMS WITHIN AND IN CLOSE PROXIMITY TO THE MORE DENSELY POPULATED AND SENSITIVE AREAS OF UNINCORPORATED HORRY COUNTY AND OTHERWISE REGULATING THE DISCHARGE OF FIREARMS AND MECHANICAL DEVICES.

WHEREAS, in recognition of the increased density of population in certain areas of the County, the dangers inherent in the use of firearms and certain mechanical devices, the noise levels associated with the discharge of firearms, and having received ongoing complaints concerning the discharge of firearms, County Council believes that an ordinance regulating the discharge of firearms within and in close proximity to the more densely populated areas and particularly sensitive areas of unincorporated Horry County, and regulating the careless discharge of firearms and certain mechanical devices, is in the interest of the health, welfare, and safety of the citizens, residents, and visitors of Horry County, domesticated animals, and the peaceable enjoyment of property; and

WHEREAS, although Council does not intend to encroach upon or limit in any way a citizen's Second Amendment rights, the South Carolina Legislature has provided the County the authority to regulate the discharge of firearms within the County's jurisdiction, and to enforce such regulation by way of criminal prosecution, so that citizens may exercise their Constitutional rights, but in a lawful and safe manner.

**NOW, THEREFORE**, by the power and authority granted to the Horry County Council by the Constitution of the State of South Carolina and the powers granted to the County by the General Assembly of the State, the following hereby is ordained and enacted:

**1. CODE AMENDMENT.** Section 13-11 (Reckless discharge of a firearm or other mechanical device) of ARTICLE I (IN GENERAL) of Chapter 13 (OFFENSES AND MISCELLANEOUS PROVISIONS), Horry County Code of Ordinances, is hereby repealed, and is rewritten and replaced in its entirety. Section 13-11 shall hereafter read as follows:

#### Sec. 13-11. Discharging firearms and mechanical devices.

(a) *Definitions.* "Firearm" shall mean rifle, shotgun, handgun, pistol, machine gun, cannon, or similar instrument from or by means of which any bullet, shot, or other missile of any kind may be projected. "Mechanical device" shall mean potato gun, air gun, air nail gun or other device that will launch a projectile by any means of explosive substance to include flammable fluids, compressed air, gasses or powders manufactured or custom made.

(b) *Prohibited zones.* It shall be unlawful for any person to discharge any firearm within a discharge prohibited zone. Discharge prohibited zones will be determined by Resolution of County Council upon submission to the Council of a petition signed by 50.1% or more of the registered voters residing within a defined area of the County or by request of the County Councilmember in whose district the defined area is located. To be designated a discharge prohibited zone, the defined area must fall completely within an urban area as defined by the most current U.S. Census report, and/or meets the definition of major residential development within the County's Land Development Regulations and property three hundred (300) feet from the boundaries of such major residential development.

(1) These prohibitions shall not apply to:

(A) conduct specifically provided for under Section 23-31-510 of the Code of Laws of South Carolina (1976, as amended),

(B) a law enforcement officer or member of the armed forces of the United States in the performance of his or her lawful duty,

(C) an existing gun club or shooting range (as defined in the S.C. Shooting Range Protection Act of 2000), in operation on a regular basis since at least five (5) years prior to the establishment of a discharge prohibited zone, operating in full compliance with all applicable laws and regulations governing such activity, and operating according to the following:

(i) shooting must be undertaken and the range must be oriented so that downrange is no less than 135 degrees away from the direction of a discharge prohibited zone,

(ii) no firearm of a .50 caliber or greater may be used, and no tracer, incendiary, explosive, armor piercing, or penetrator ammunition may be used,

(iii) the range must be constructed and operated in substantial harmony with practices established by the National Rifle Association and/or the National Shooting Sports Foundation.

(D) in the lawful defense of persons or property,

(E) as part of a sporting event or theatrical, ceremonial, or military or similar event using blank ammunition and duly permitted by the County as a special event,

(F) a County sponsored or permitted special event, or

(G) upon a privately owned track of land or publicly owned wildlife management area, no less than five (5) acres in size, a legally licensed hunter acting lawfully under current State and federal law, and SC Department of Natural Resources or US Fish and Wildlife Service regulations, as applicable, while engaged in actual hunting, provided that care is taken that the trajectory of any rounds fired is not in the direction of any person, dwelling unit, or commercial establishment.

(d) *County owned property.* It shall be unlawful for any person to discharge any firearm upon any County owned property or right-of-way.

(e) In addition, it shall be unlawful for any person in the unincorporated area of the county to intentionally, negligently, or carelessly discharge any firearm or mechanical device in a manner as to be likely to cause bodily injury or death to persons or domestic animals or damage to or destruction of property other than their own.

(f) In addition, it shall be unlawful for any person to discharge any firearm between the hours of 10 p.m. and 6 a.m., with the exception of conduct specifically provided for under Section 23-31-510 of the South Carolina Code, a law enforcement officer or member of the armed forces of the United States in the performance of his or her lawful duty, an indoor shooting range operating in full compliance with all applicable laws and regulations, or in the lawful defense of persons or property.

(g) Any person convicted who shall discharge a firearm or other mechanical device in violation of this Section, after properly investigated and determined by County Law Enforcement by way of eyewitness, photographic, video, or other relevant evidence, will upon conviction be guilty of a misdemeanor, and for a first conviction, or second conviction occurring within one year of the first, shall be subject to a fine of up to \$500.00 and/or imprisonment of up to 30 days. Upon a

third or subsequent conviction occurring within 1 year of the first, such person shall be subject to a mandatory fine of \$500.00 and imprisonment of 30 days.

(h) In addition, a property or business owner, or other person or legal entity in possession of or having control over real property, who permits, enables, promotes, contributes to, stages, conducts, organizes, sponsors, or allows conduct prohibited under this Section at such business or property will be guilt of a misdemeanor, and shall be subject to the same penalties set forth in sub-section (g), above.

**2. SEVERABILITY.** If any Section, Subsection, or part of this Ordinance shall be deemed or found to conflict with a provision of South Carolina law, or other pre-emptive legal principle, then that Section, Sub-section or part of this Ordinance shall be deemed ineffective, but the remaining parts of this Ordinance shall remain in full force and effect.

**3. CONFLICT WITH PRECEDING ORDINANCES.** If a Section, Sub-section or provision of this Ordinance shall conflict with the provisions of a Section, Sub-section or part of a preceding Ordinance of Horry County, unless expressly so providing, then the preceding Section, Sub-section or part shall be deemed repealed and no longer in effect.

EFFECTIVE DATE. This Ordinance shall become effective on Third Reading.

AND IT IS SO ORDAINED, E	ENACTED AND ORDE	RED this	day of	, 2020.
--------------------------	------------------	----------	--------	---------

#### HORRY COUNTY COUNCIL

Johnny Gardner, Chairman

Harold G. Worley, District 1 Dennis DiSabato, District 3 Tyler Servant, District 5 Orton Bellamy, District 7 W. Paul Prince, District 9 Al Allen, District 11 Bill Howard, District 2 Gary Loftus, District 4 Cam Crawford, District 6 Johnny Vaught, District 8 Danny Hardee, District 10

Attest:

Patricia S. Hartley, Clerk to Council

First Reading: Second Reading: Third Reading: COUNTY OF HORRY

#### **ORDINANCE 108 - 2020**

#### STATE OF SOUTH CAROLINA

#### AN EMERGENCY ORDINANCE DECLARING THAT A LOCALIZED STATE OF EMERGENCY CONTINUES TO EXIST WITHIN HORRY COUNTY, AUTHORIZING THE APPROPRIATE ACTION TO BE TAKEN IN CONNECTION THEREWITH, AND CONTINUING THE REQUIREMENT THAT APPROPRIATE FACE COVERINGS BE WORN UNDER CERTAIN CIRCUMSTANCES.

)

**WHEREAS**, the County has taken steps, following the lead of the President of the United States, the Governor of the State of South Carolina ("Governor"), the Supreme Court of the State of South Carolina, the Centers for Disease Control and Prevention ("CDC"), the South Carolina Department of Health and Environmental Control ("DHEC"), and other health agencies and authorities, to stem the tide of the spread of COVID-19 in Horry County; and

WHEREAS, recognizing that COVID-19 posed a significant public health threat of infectious disease spread to our residents and visitors, Council enacted emergency Ordinance 20-2020 on March 14, 2020, declaring a localized State of Emergency; and, recognizing that additional steps were called upon to promote the public health and welfare of our residents and visitors, Council enacted Ordinance 68-2020 on July 3, 2020, declaring a localized State of Emergency, and requiring the wearing of appropriate face coverings by the public under certain circumstances; and, recognizing that continued steps were called upon to promote the public health and welfare of our residents and visitors, Council enacted Ordinance 85-2020 on September 1, 2020, declaring a localized State of Emergency, and requiring the wearing of appropriate face coverings by the public under certain circumstances; and visitors, Council enacted Ordinance 85-2020 on September 1, 2020, declaring a localized State of Emergency, and requiring the wearing of appropriate face coverings by the public under certain circumstances; and

**WHEREAS,** on March 14, 2020 there were 6 confirmed cases and 6 presumptive positive cases in the State of South Carolina, none of which were located in Horry County or surrounding counties; at present that number has increased to in excess of 155,000 confirmed cases Statewide, to include approximately 11,000 confirmed cases in Horry County; and recently there has been an increase in the rate of confirmed cases in Horry County; and

**WHEREAS**, the CDC has issued guidance in order to slow the spread of COVID-19 to include avoiding mass gatherings, hand hygiene, respiratory etiquette, social distancing, and the wearing of face coverings when physical distancing is difficult; and

WHEREAS, DHEC and the Governor have urged South Carolinians to follow those CDC recommendations; in his August 2, 2020 Executive Order No. 2020-50, and again on October 2, 2020 in his Executive Order No. 2020-63, in addition to imposing several COVID-19 related emergency measures, requirements and restrictions, the Governor specifically urged counties and municipalities to enact or implement ordinances, orders or other measures requiring individuals to wear face coverings in public settings where they could be located in close proximity to others and where it is not feasible to maintain recommended social distancing; and

**WHEREAS**, that since March 13, 2020, the Governor has continuously declared the entire State to be under a state of emergency due to the COVID-19 pandemic; and, that since August 2, 2020, the Governor has ordered that face coverings be worn in State government offices, buildings, and facilities, and in restaurants offering on-premises consumption of food or beverages; and, that since July 30, 2020, the Chief Justice of the Supreme Court of South Carolina has mandated the wearing of protective masks or other facial coverings while inside county and municipal courthouses.

**WHEREAS,** County Council finds it necessary to enact this emergency ordinance as a result of its determination that a localized emergency continues to exist within Horry County, consistent with the Governor's continuing declarations of statewide states of emergency, directing that certain measures are to be taken to address that emergency, and requiring the wearing of appropriate face coverings by the public under certain circumstances.

**NOW, THEREFORE**, by the power and authority granted to the Horry County Council by the Constitution of the State of South Carolina and the powers granted to the County by the General Assembly of the State, the following hereby is ordained and enacted:

1. DECLARATION OF STATE OF EMERGENCY: In accordance with Section 4-9-130 of the Code of Laws of South Carolina and Section 2-26 of the Horry County Code, Horry County Council hereby declares that a localized emergency exists throughout Horry County, and hereby directs that appropriate action be taken in accordance with the Horry County Comprehensive Emergency Management Plan. Council authorizes the County Administrator to take the measures necessary for the preservation of health and life safety, and the continuation, restoration and recovery of essential public services to include providing for isolation and quarantine, limited travel, modifying personnel requirements and practices, providing for remote access to the workplace by employees, cancelling or postponing events or activities involving group gatherings, suspending the requirement of payment of transactional fees, transferring budgeted federal or state grant monies pursuant to federal/state guidelines, and temporarily restricting or conditioning access by the public to County facilities. Council further authorizes the Administrator to allocate funds to emergency expenditure needs in an amount not to exceed available fund balance, within the general, fire, recreation, storm water, and waste management recycling funds, without the need for a supplemental budget ordinance or budget ordinance amendment.

#### 2. FACE COVERINGS.

All persons entering any retail establishment, including without limitation grocery stores and pharmacies, and any business providing personal services including without limitation restaurants, bars, hair and/or nail salons, barber shops and tattoo parlors must wear a face covering (as described by the CDC) while inside the establishment. The business shall not have responsibility for enforcing this requirement, but shall post conspicuous signage at all entrances informing its patrons of the requirements of this Section 2.

In addition, all retail establishments must require their employees to wear a face covering at all times while working in areas open to the general public or in areas in which interaction with other staff is likely.

Exemptions: Any person who is unable to safely wear a face covering due to age or underlying health condition, or who is unable to remove the face covering without the assistance of others, or whose religious beliefs prevent him/her from wearing a face covering, or when needed to communicate to the hearing impaired, or who is actively engaged in eating or drinking or obtaining a service that requires access to or visibility of the face (e.g., haircut), or whose wearing of a face covering would violate occupational regulation or guideline, or while engaged in strenuous exercise or physical activity, or at the direction of law enforcement or first responder.

A person who fails to comply with this Section 2 shall be guilty of a civil infraction, punishable by a fee of \$25.00 for a first offence, \$50.00 for a second offense, and \$100.00 for a third and subsequent offense. Each day of a continuing violation shall be considered a separate and distinct offense.

All restaurants and accommodations are urged to follow the recommendations of the Governor, CDC, DHEC, and the South Carolina Restaurant and Lodging Association. And all residents and visitors are likewise urged to follow the recommendations of the Governor, CDC, and the DHEC.

**3. TERMINATION/EXPIRATION.** This Ordinance will remain in effect for sixty (60) days unless sooner terminated by Resolution of County Council.

**4. SEVERABILITY.** If any Section, Subsection, or part of this Ordinance shall be deemed or found to conflict with a provision of South Carolina law, or other pre-emptive legal principle, then that Section, Subsection or part of this Ordinance shall be deemed ineffective, but the remaining parts of this Ordinance shall remain in full force and effect.

**5. CONFLICT WITH PRECEDING ORDINANCES.** If a Section, Sub-section or provision of this Ordinance shall conflict with the provisions of a Section, Sub-section or part of a preceding Ordinance of Horry County, unless expressly so providing, then the preceding Section, Sub-section or part shall be deemed repealed and no longer in effect.

**6. EFFECTIVE DATE.** This Ordinance shall become effective immediately, pursuant to Section 4-9-130 of the Code of Laws of South Carolina, and Section 2-26 of the Horry County Code of Ordinances.

AND IT IS SO ORDAINED, ENACTED AND ORDERED this 20th day of October, 2020.

## HORRY COUNTY COUNCIL

Johnny Gardner, Chairman

Harold G. Worley, District 1 Bill Howard, District 2 Dennis DiSabato, District 3 Gary Loftus, District 4 Tyler Servant, District 5 Cam Crawford, District 6

Orton Bellamy, District 7 Johnny Vaught, District 8 W. Paul Prince, District 9 Danny Hardee, District 10 Al Allen, District 11

Attest:

Patricia S. Hartley, Clerk to Council